Washington County, Oregon

2015-081255

09/25/2015 09:58:47 AM

D-M

Stn=18 K GRUNEWALD \$145.00 \$11.00 \$15.00 \$5.00 \$20.00

\$196.00

I, Richard Hobernicht, Director of Assessment and Taxation and Ex-Officio County Clerk for Washington County, Oregon, do hereby certify that the within instrument of writing was received and recorded in the book of records of said county.

Richard Hobernicht, Director of Assessment and Taxation, Ex-Officio

# RECORDING REQUESTED BY AND UPON RECORDATION RETURN TO:

Assemblies of God Loan Fund Post Closing 3900 South Overland Avenue Springfield, MO 65807

## DEED OF TRUST, ASSIGNMENT OF LEASES AND RENTS AND SECURITY AGREEMENT

GRANTOR/BORROWER:

HORIZON COMMUNITY CHURCH,

an Oregon nonprofit corporation 23370 SW Boones Ferry Road Tualatin, Oregon 97062

GRANTEE/BENEFICIARY/

LENDER:

ASSEMBLIES OF GOD LOAN FUND

a Missouri nonprofit corporation 3900 South Overland Avenue Springfield, MO 65807

**GRANTEE/TRUSTEE:** 

FIRST AMERICAN TITLE INSURANCE COMPANY

a Nebraska corporation

200 Southwest Market Street, Suite 250

Portland, Oregon 97201

LEGAL DESCRIPTION:

See Exhibit "A"

## Statutory Notice:

A. The address of the entity holding a lien or other interest created by this Security Instrument is:

3900 South Overland Avenue Springfield, MO 65807

B. The tax account number(s) of the property subject to the lien or in which the interest is created:

Map & Tax Lot No.

2S132BB00700, 2S125AB07000, and 2S135D000106

Property ID/Key No.

R554796, R535932, and R560208

## DEED OF TRUST, ASSIGNMENT OF LEASES AND RENTS AND SECURITY AGREEMENT

THIS DEED OF TRUST, ASSIGNMENT OF LEASES AND RENTS AND SECURITY AGREEMENT ("Security Instrument"), effective September 24, 2015, by HORIZON COMMUNITY CHURCH, an Oregon nonprofit corporation ("Borrower"), whose address is 23370 SW Boones Ferry Road, Tualatin, Oregon 97062, to FIRST AMERICAN TITLE INSURANCE COMPANY, a Nebraska corporation ("Trustee"), whose address is 200 Southwest Market Street, Suitte 250, Portland, Oregon, in favor of ASSEMBLIES OF GOD LOAN FUND, a Missouri nonprofit corporation ("Lender" or "Beneficiary"), whose address is 3900 South Overland Avenue, Springfield, Missouri 65807.

#### **GRANTING CLAUSE**

Lender is making a loan to Borrower in the total amount of ELEVEN MILLION NINE HUNDRED SIXTY-EIGHT THOUSAND AND 00/100 DOLLARS (\$11,968,000.00) (the "Loan"). In consideration of the Loan, Borrower hereby irrevocably grants, conveys, transfers and assigns to Trustee, his successors and assigns in trust, with power of sale and right of entry and possession as provided below, all of its present and future estate, right, title and interest in and to the property now or hereafter acquired as described on Exhibit "A" attached hereto and incorporated herein (the "Property") and all minerals, oil, gas and other hydrocarbon substances on or under the surface of the Property, as well as all development rights, permits, licenses, air rights, water, water rights, and water stock relating to the Property.

All present and future structures, buildings, improvements, appurtenances and fixtures of any kind on the Property, all apparatus, equipment and appliances used in connection with the operation or occupancy of the Property, such as heating and air-conditioning systems and facilities used to provide any utility services, refrigeration, ventilation, laundry, drying, dishwashing, garbage disposal, recreation or other services on the Property, and all window coverings, drapes and rods, carpeting and floor coverings, it being intended and agreed that all such items will be conclusively considered to be part of the Property conveyed by this Security Instrument, whether or not attached or affixed to the Property ("Improvements").

All personal property, goods, fixtures, equipment, inventory, appliances, furniture and furnishings, building service equipment, building materials, supplies, and all replacements thereof, and equipment; all general intangibles, accounts, cash, instruments, deposit accounts, chattel paper, letters of credit, all governmental permits relating to any construction by Borrower, and all rights to carry on business under any such names or all variants thereof, and all trademarks and goodwill; and all proceeds, including insurance proceeds, sales proceeds (whether resulting as a consequence of sales of single or multiple units constructed on the Property or a bulk or liquidation sale of the Property or any portion thereof), or damages or settlement proceeds arising from a breach or alleged breach of any agreement relating to the foregoing, of all or any portion of the Property ("Personal Property").

All appurtenances of the Property and all rights of Borrower in and to any streets, roads or public places, easements or rights of way, relating to the Property.

All of the rents, royalties, profits and income of the Property ("Rents"), and all rights of Borrower under all present and future leases affecting the Property, including but not limited to any security deposits.

All proceeds and claims arising on account of any damage to or taking of the Property or any Improvements thereon or any part thereof, and all causes of action and recoveries for any loss or diminution in the value of the Property or any Improvements.

TO HAVE AND TO HOLD the Property, with all privileges and appurtenances thereunto belonging, to Trustee, his heirs, successors and assigns forever, upon the trusts, terms and condition, and for the uses hereinafter set forth..

#### SECURED OBLIGATIONS

This Security Instrument secures the following obligations ("Obligations"):

A. LOAN. Payment and performance of Borrower's indebtedness and obligations under that certain Adjustable Rate Secured Note of even date herewith in the amount of ELEVEN MILLION NINE HUNDRED SIXTY-EIGHT THOUSAND AND 00/100 DOLLARS (\$11,968,000.00) (the "Note"), including all extensions, renewals and modifications of the Note, and any additional note or notes.

The payment of the principal and interest on all other future loans or advances made by Lender to Borrower (or any successor in interest to Borrower as the owner of all or any part of the Property) when the note evidencing such loan or advance specifically states that it is secured by this Security Instrument ("Future Advances"), including all extensions, renewals and modifications of any Future Advances.

- B. <u>OTHER OBLIGATIONS</u>. The payment and performance of Borrower's obligations under this Security Instrument. The payment of all sums advanced or paid out by Lender under or pursuant to any provision of this Security Instrument or to protect the security of this Security Instrument, together with interest thereon as provided herein.
  - C. MATURITY. The Note secured hereby matures on October 1, 2035.

## WARRANTY OF TITLE

Borrower warrants and covenants that, except as Borrower lawfully possesses, and holds fee simple title to the Property without limitation on the right to encumber, and that this Security Instrument is a valid first and priority lien on the Property subject only to the encumbrances set forth in Schedule B-1 of the title insurance policy issued in favor of Lender insuring such lien. Borrower, at its sole cost and expense, shall at all times keep, protect, defend, and maintain title to the Property free and clear of any liens or encumbrances that would or could impair the validity or priority of this Security Instrument.

# ARTICLE 1 COVENANTS OF BORROWER

To protect the security of this Security Instrument, Borrower agrees:

- 1.1. <u>Performance</u>. Borrower agrees to pay all indebtedness and perform all obligations that are secured by this Security Instrument in accordance with their terms.
- 1.2. <u>Insurance</u>. Borrower shall maintain or cause to be maintained in force, until full payment of the Loans, policies of insurance satisfactory to Lender as follows:
- 1.2.1 "Special Form" property coverage with a maximum deductible of Five Thousand Dollars (\$5,000.00), including coverage for wind and hail with a maximum deductible of five percent (5%), if applicable, and such other insurable hazards as Lender shall reasonably require. The amount of such insurance shall be satisfactory to Lender and shall be equal to the greater of the amount of the Loan or eighty percent (80%) of the full replacement cost of the improvements, and shall have an agreed value endorsement added to the insured buildings. "Full replacement cost," as used herein, means the cost of replacing the improvements, exclusive of the cost of excavation, foundations, and footings;
- 1.2.2 "Special Form" covering all furniture, fixtures, and equipment necessary for the operation of the Improvements, including theft;
- 1.2.3 Flood insurance, in the event the improvements are located within Flood Zones "A" or "V" and such insurance is available pursuant to the provisions of the Flood Disaster Protection Act of 1973 or other applicable legislation;
- 1.2.4 Comprehensive general liability insurance, covering bodily injury, property damage, and personal injury with adequate coverage, but not less than One Million Dollars (\$1,000,000.00) coverage per occurrence;

Lender shall be named as Loss Payee on Borrower's insurance policy using the ISO CP 12 18 06 07 Form, or its comparable, and provide Lender with such form.

Lender reserves the right, at Lender's sole discretion, to waive any of the stated coverage in Section 1.2 or to require any additional coverage, including but not limited to (a) a Key Man life insurance policy or (b) earthquake insurance, if applicable. Each policy of insurance shall be issued by an admitted insurance company in the state where the Property is located with an A.M. Best Rating of A-VII, and approved by Lender. All premiums on insurance policies shall be paid, by Borrower making payment, when due, directly to the carrier, or in such other manner as Lender may designate in writing.

All insurance policies and renewals thereof shall be in a form acceptable to Lender. Lender shall have the right to hold the policies, and Borrower shall promptly furnish to Lender all renewal notices and all receipts of paid premiums. At least ten (10) days prior to the expiration date of a policy, Borrower shall deliver to Lender a renewal policy, if possible, or other proof of insurance coverage satisfactory to Lender.

1.3. <u>Assignment of Proceeds</u>. All insurance proceeds on the Property, all proceeds of a sale of all or any portion of the Property, and all causes of action, claims, compensation, awards and recoveries for any damage, condemnation or taking of all or any part of the Property or for any damage or injury to it or for any loss or diminution in value of the Property, are hereby assigned to and shall be paid to Lender. At Lender's option, Lender may appear in and prosecute (either in its own name or in the name of

Borrower) or participate in any suits or proceedings relating to any such proceeds, causes of actions, claims, compensation, awards or recoveries and may adjust, compromise or settle any claim in connection therewith. Lender shall apply any sums received by it under this Section 1.3 first to the payment of all of its reasonable costs and expenses (including but not limited to legal fees and disbursements) incurred in obtaining those sums, and then, in its absolute discretion and without regard to the adequacy of its security, to the payment of the indebtedness and obligations secured by this Security Instrument, except as provided in Section 1.10 below. Any application of such funds to the indebtedness secured hereby shall not be construed to cure or waive any Event of Default or invalidate any acts of Lender arising out of such Event of Default.

- Taxes and Assessments. Borrower agrees to pay when due all taxes, fees, impositions, 1.4. and assessments which are or may become a lien on all or any portion of or interest in the Property or which are assessed against the Property or its rents, royalties, profits and income. Borrower also agrees to pay when due all lawful claims and demands of mechanics, materialmen, laborers and others for any work performed or materials delivered with respect to the Property. In the event of the passage after the date of this Security Instrument of any law of the state where the Property is located, deducting from the value of land, for the purpose of taxation, any lien thereon, or changing in any way the laws now in force for the taxation of deeds of trust or debts secured by deeds of trust for state or local purposes or the manner of the collection of such taxes so as to affect this Security Instrument, the entire principal balance under said Note, together with all accrued interest thereon, at the option of Lender, without demand or notice, forthwith shall become due and payable; provided, however, that such option shall be ineffective if Borrower is permitted by law to pay the whole of such tax, in addition to all other payments required hereunder, and, if prior to such specified date, Borrower does pay such tax and agrees to pay any such tax when hereafter levied or assessed against the Property, and such agreement shall constitute a modification of this Security Instrument.
- 1.5. <u>Perfection of Security</u>. Borrower agrees to execute and deliver to Lender, from time to time on demand and at Borrower's cost and expense, any documents required to perfect and continue the perfection of Lender's interest in the Property.
- 1.6. Acceleration. Without the prior written consent of Lender (which consent may be withheld in Lender's sole and absolute discretion), Borrower shall not sell, encumber, assign, contract to sell, grant an option to sell, lease, or otherwise transfer or convey the Property or any portion thereof or interest therein or suffer its title therein to be divested whether voluntarily, by operation of law or otherwise, and Borrower shall not dissolve, cease doing business or terminate its existence. If such an event occurs without Lender's prior written consent, Lender may, in its sole option and upon written notice to Borrower, accelerate the maturity date of the sums secured hereby and declare all such sums immediately due and payable.

## 1.7. Waste; Changes in Zoning; Subdivision.

1.7.1. Borrower (a) shall not commit waste or permit impairment or deterioration of the Property or take any actions that might invalidate any insurance carried on the Property, (b) shall not abandon the Property, (c) shall restore or repair promptly and in a good and workmanlike manner all or any part of the Property to the equivalent of its original condition, in the event of any damage, injury or loss thereto, whether or not insurance proceeds are available to cover in whole or in part the costs of such restoration or repair, (d) shall keep the Property, including improvements, fixtures, equipment, machinery and appliances thereon in good repair and shall replace fixtures, equipment, machinery and appliances on the Property when necessary to keep such items in good repair, (e) shall comply with all laws, ordinances, regulations and requirements of any governmental body applicable to the Property, and (f) shall give notice in writing to Lender of and, unless otherwise directed in writing by Lender, appear in and defend any action

or proceeding purporting to affect the Property, the security of this Security Instrument or the rights or powers of Lender. Lender shall have the right, but not the obligation, to enter upon and take possession of the Property and to make additions, alterations, repairs, or improvements to the Property which Lender may consider necessary or proper to keep the Property in good condition and repair. No Improvements may be removed, demolished or materially altered without the prior written consent of Lender, which Lender may withhold in its sole and absolute discretion. No personal property in which Lender has a security interest may be removed from the Property unless it is immediately replaced by similar property of at least equivalent value on which Lender will immediately have a valid first lien and security interest.

- 1.7.2. Without the prior written consent of Lender, which Lender may withhold in its sole and absolute discretion, Borrower shall not seek, make or consent to any change in the zoning or conditions of use of the Property. Borrower, at its sole cost, shall comply with and make all payments required under the provisions of any covenants, conditions or restrictions affecting the Property, including but not limited to those contained in any declaration and constituent documents of any condominium, cooperative or planned development project on the Property. Borrower, at its sole cost, shall comply with all existing and future requirements of all governmental authorities having jurisdiction over the Property.
- 1.7.3. If this Security Instrument covers a subdivision or common interest development ("Subdivision"), as defined under any law of the state where the Property is located which relates to the development or sale of a "common interest development" or a "subdivision," Borrower shall obtain, comply with and keep in effect all present and future permits, maps, bonds and other agreements required by applicable laws and regulations for the lawful construction or sale of the Subdivision lots and/or units. Borrower must also maintain an active sales program for the Subdivision, and always be in a position to convey insurable title to the lots and/or units to purchasers.

### 1.8. Books and Records.

- 1.8.1. Borrower shall keep adequate books and records of account of the Property and its own financial affairs on an accrual basis sufficient to permit the preparation of financial statements therefrom in accordance with generally accepted accounting principles. Lender shall have the right to examine, copy and audit Borrower's records and books of account at all reasonable times. If the Property is at any time used for commercial or residential income purposes, Borrower will deliver to Lender, upon request, certified financial statements and profit-and-loss statements for Borrower and the Property prepared in accordance with generally accepted accounting principles.
- 1.8.2. Borrower will promptly furnish from time to time, upon Lender's request, a duly acknowledged written statement setting forth all amounts due on the indebtedness secured by this Security Instrument and stating whether any offsets or defenses exist, and containing such other matters as Lender may reasonably require.
- 1.9. <u>Defend Security</u>. Borrower shall, at its own expense, appear in and defend any action or proceeding that might affect Lender's security or the rights or powers of Lender or that purports to affect any of the Property. If Borrower fails to perform any of its covenants or agreements contained in this Security Instrument or any of the other Loan Documents, or if any action or proceedings of any kind (including but not limited to any bankruptcy, insolvency, arrangement, reorganization or other debtor relief proceeding) is commenced which might affect Lender's interest in the Property or Lender's right to enforce its security, then Lender and/or Trustee may, at their option, make any appearances, disburse any sums and take any actions as may be necessary or desirable to protect or enforce the security of this Security Instrument or to remedy the failure of Borrower to perform its covenants, including without limitation payment on behalf of Borrower of any taxes, assessments, liens, insurance premiums, and repair or maintenance costs (without, however, waiving any default of Borrower). Borrower agrees to pay all

reasonable out-of-pocket expenses of Lender and Trustee thus incurred (including but not limited to fees and disbursements of counsel). Any sums disbursed or advanced by Lender or Trustee shall be additional indebtedness of Borrower secured by this Security Instrument and may be payable by Borrower upon demand. Any such sums so disbursed or advanced by Lender may bear interest at the Default Rate as set forth in the Note, and any such sums so disbursed or advanced by Trustee may bear interest at the maximum rate permitted to be charged by Trustee under applicable law. This Section 1.9 shall not be construed to require Lender or Trustee to incur any expenses, make any appearances, or take any other actions.

#### 1.10. <u>Damage and Destruction</u>.

- 1.10.1. If the Property, or any portion thereof, is destroyed (in whole or in part), or is damaged by fire or other casualty, Borrower shall be obligated to continue to pay the Loans. Borrower shall give Lender prompt written notice of any such destruction or damage in excess of Ten Thousand Dollars (\$10,000.00).
- 1.10.2. Prior to the termination of this Security Instrument, the proceeds from any insurance resulting from any events described in the preceding Section less all expenses related thereto (the "Net Proceeds") shall be deposited in an account held by Lender to be known as the "Insurance Proceeds Fund". All Net Proceeds shall be applied in one or more of the following ways, as elected by Borrower in a written notice to Lender.
- 1.10.2.1. To the prompt repair, restoration, modification or improvement of the Property by Borrower, upon receipt by Lender of written request on applicable forms for each draw request accompanied by supporting invoices, statements, bills and approved construction draw form, signed by an officer or individual authorized to make draw requests on behalf of the Borrower; or
- 1.10.2.2. Toward the purchase of additional property, against which Borrower shall give a first lien to Lender; or
- 1.10.2.3. To the prepayment of the Loan in the same manner as partial prepayments are to be applied under the provisions of the Note, but without any premium or penalty; or
  - 1.10.2.4. A combination of these purposes.

Any balance of the Net Proceeds remaining shall be paid to Borrower.

1.10.3. If the Net Proceeds are insufficient to pay in full the costs of the repair, restoration, modification or improvement required hereunder, Borrower will nevertheless complete the work so that the Property is in substantially the same condition as existed prior to such damage or destruction, or is in a condition of at least equivalent value and function, and Borrower will pay any cost in excess of the amount of the Net Proceeds held by Lender. Lender shall not be required to confirm the availability of such excess.

When Borrower has complied with all of the preceding portions of this Section 1.10, Lender may condition disbursement of the sums specified in subsection 1.10.3 above to Borrower on terms and conditions such as those governing disbursements of loan funds in construction loans made by Lender for similar properties.

#### 1.11. <u>Condemnation</u>.

- 1.11.1. If title to all, or substantially all, of the Property shall be taken or condemned by competent authority for any public use or purpose, the gross amount awarded, less all attorneys' fees and other expenses and costs in the condemnation proceeding (the "Net Condemnation Award") shall be applied to the prepayment of the Loan in the same manner as partial prepayments are to be applied under the provisions of the Note. Any balance of the Net Condemnation Award shall be paid to Borrower. In the event the Net Condemnation Award shall be insufficient to pay in full the amount necessary to pay all outstanding principal, interest, Lender's fees and other costs applicable to the Loans, Borrower shall pay the amount of any such deficiency.
- 1.11.2. If less than substantially all of the Property shall be taken or condemned by competent authority for any public use or purpose, neither the term nor any of the obligations of Borrower under this Security Instrument shall be affected or reduced in any way.
- 1.11.2.1. If any part of the Property is taken, Borrower shall proceed to repair, replace, restore or rebuild the remaining parts so that the Property is in substantially the same condition as immediately prior to such condemnation or is in a condition of at least equivalent value and function.
- 1.11.2.2. The entire Net Condemnation Award, less expenses, shall be paid to the Borrower for use in repairing, restoring replacing and rebuilding as provided hereinabove. Said Award shall be transferred to the Borrower in the same manner as insurance proceeds are made available. If the Net Condemnation Award is less than the amount necessary for the Borrower to repair, replace, restore and rebuild, as set forth hereinabove, Borrower shall nevertheless complete the repair, replacement, restoration or rebuilding and pay the costs thereof. Lender shall not be required to confirm the availability of such excess.
- 1.11.2.3. If the Net Condemnation Award is in excess of the amount necessary to repair, replace, restore and rebuild, such excess shall be paid to Lender to be applied to (i) the prepayment of the Loan in the same manner as partial prepayments are to be applied under the provisions of the Note, (ii) purchase of additional property against which Borrower shall give a first lien to Lender, or (iii) to construct additional improvements on the Property remaining under the lien. The Borrower has the right to select which of the above and foregoing alternatives it desires to exercise, and shall notify Lender, in writing, which alternative is selected by Borrower.
- 1.11.3. Borrower shall be obligated to continue to make all payments required hereunder pending any such condemnation proceeding, and thereafter unless the Loans are paid in full.
- 1.11.4. Lender is authorized to join in and consent to deeds in lieu of condemnation as requested by Borrower upon receipt of a copy of the written agreement between the condemning authority and the Borrower.
- 1.12. Security Agreement and Fixture Filing. This Security Instrument is intended to be and shall constitute a security agreement as defined in the Uniform Commercial Code, the Borrower being the Debtor and the Beneficiary being the Secured Party. Borrower hereby grants Beneficiary a security interest in any items of personal property described in Exhibit "B" attached hereto which are not herein effectively made a part of the real property, for the purpose of securing all indebtedness and other obligations of Borrower now or hereafter secured by this Security Instrument. Borrower agrees to execute and deliver financing and continuation statements covering said property from time to time in such form as Beneficiary may require to perfect and continue the perfection of Beneficiary's security interest with respect to said property, and to reimburse Beneficiary for any costs incurred in filing such financing

statements and any continuation statements. Borrower shall not create or allow the creation of any other security interest in said property. Upon the occurrence of any default by Borrower hereunder, Beneficiary shall have the rights and remedies of a secured party under the Uniform Commercial Code, as well as all other rights and remedies available at law or in equity or as provided herein, all at Beneficiary's option. Borrower and Beneficiary agree that the filing of a financing statement in the records normally having to do with personal property shall never be construed as in any way derogating from or impairing this declaration and the hereby stated intention of the parties hereto that everything used in connection with the operation or occupancy of said property or the production of income therefrom is and, at all times and for all purposes and in all proceedings, both legal and equitable, shall be regarded as real property encumbered by this Security Instrument, irrespective of whether (a) any such item is physically attached to the buildings and improvements, (b) serial numbers are used for the better identification of certain equipment, or (c) any such item is referred to or reflected in any such financing statement so filed at any time. Such mention in the financing statement is declared to be for the protection of the Beneficiary in the event any court or judge shall at any time hold that notice of Beneficiary's priority of interest must be filed in the Uniform Commercial Code records to be effective against a particular class of persons, including, but not limited to, the federal government or any subdivision or entity of the federal government.

#### 1.13. Compensation; Exculpation; Indemnification.

- 1.13.1. Borrower hereby agrees to indemnify Trustee and Lender against, and holds them harmless from all losses, damages, liabilities, claims, causes of action, judgments, court costs, attorneys' fees and other legal expenses, cost of evidence of title, cost of evidence of value, and other expenses which either may suffer or incur (a) by reason of this Security Instrument; or (b) by reason of the execution of this trust or in performance of any act required or permitted hereunder or by law; or (c) as a result of any failure of Borrower to perform Borrower's obligations; or (d) by reason of any alleged obligation or undertaking on Lender's part to perform or discharge any of the representations, warranties, conditions, covenants or other obligations contained in any other document related to the Property. Notwithstanding the foregoing, Borrower shall not be liable under this subsection 1.13.1 to the extent that Borrower establishes that such liability is attributable solely and directly to the gross negligence or willful misconduct of Trustee or Lender.
- 1.13.2. Borrower shall pay all indebtedness arising under this Section 1.13 immediately upon demand by Lender together with interest thereon from the date the indebtedness arises at the Default Rate of interest set forth in the Note (after giving effect to any notice and/or cure periods). Borrower's duty to indemnify Lender shall survive the release and cancellation of the Obligations and the release and reconveyance or any partial release or reconveyance of this Security Instrument.

# ARTICLE 2 EVENTS OF DEFAULT

<u>List of Events of Default</u>. An Event of Default shall have occurred under this Security Instrument upon the occurrence of any of the following:

- 2.1. Borrower fails timely to make any payment required by the Note, any Future Advances, or any of the other Loan Documents; or
- 2.2. Borrower breaches any warranty or fails to perform any other covenant contained in this Security Instrument or any of the other Loan Documents, and does not cure that failure within the period of time, if any, that Lender may elect in its sole discretion to grant in writing to Borrower to cure that failure; or

- 2.3. If Borrower or any Guarantor or any Indemnitor, if any, shall make an assignment for the benefit of creditors or if Borrower or any Guarantor or Indemnitor shall admit in writing its inability to pay, or Borrower's or any Guarantor's or any Indemnitor's failure to pay its debts as they become due; or
- If (i) Borrower or any subsidiary or general partner or member of Borrower, or 2.4. any Guarantor or any Indemnitor, if any, shall commence any case, proceeding or other action (A) under any existing or future law of any jurisdiction, domestic or foreign, relating to bankruptcy, insolvency, reorganization, conservatorship or relief of debtors, seeking to have an order for relief entered with respect to it, or seeking to adjudicate it a bankrupt or insolvent, or seeking reorganization, arrangement, adjustment, winding-up, liquidation, dissolution, composition or other relief with respect to it or its debts, or (B) seeking appointment of a receiver, trustee, custodian, conservator or other similar official for it or for all or any substantial part of its assets, or Borrower or any subsidiary or general partner or member of Borrower, or any Guarantor or any Indemnitor shall make a general assignment for the benefit of its creditors; or (ii) there shall be commenced against Borrower or any subsidiary or general partner or member of Borrower, or any Guarantor or any Indemnitor any case, proceeding or other action of a nature referred to in clause (i) above which (A) results in the entry of an order for relief or any such adjudication or appointment or (B) remains undismissed, undischarged or unbonded for a period of sixty (60) calendar days; or (iii) there shall be commenced against Borrower or any subsidiary or general partner or member of Borrower or any Guarantor or any Indemnitor any case, proceeding or other action seeking issuance of a warrant of attachment, execution, distraint or similar process against all or any substantial part of its assets which results in the entry of any order for any such relief which shall not have been vacated, discharged, or stayed or bonded pending appeal within sixty (60) calendar days from the entry thereof; or (iv) Borrower or any subsidiary or general partner or member of Borrower, or any Guarantor or any Indemnitor shall take any action in furtherance of, or indicating its consent to, approval of, or acquiescence in, any of the acts set forth in clause (i), (ii) or (iii) above; or (v) Borrower or any subsidiary or general partner or member of Borrower, or any Guarantor or any Indemnitor shall generally not, or shall be unable to, or shall admit in writing its inability to, pay its debts as they become due; or
- 2.5. Subject to Borrower's right to contest certain liens as provided in this Security Instrument, if the Property becomes subject to any mechanic's, materialman's or other lien other than a lien for local real estate taxes and assessments not then due and payable and the lien shall remain undischarged of record (by payment, bonding or otherwise) for a period of thirty (30) calendar days; or
- 2.6. If any federal tax lien is filed against Borrower, any general partner of Borrower, any Guarantor, any Indemnitor, if any, or the Property and same is not discharged of record within thirty (30) calendar days after same is filed; or
- 2.7. Except as permitted in this Security Instrument, the actual or threatened alteration, improvement, demolition or removal of any of the Improvements without the prior consent of Lender; or
- 2.8. Damage to the Property in any manner which is not covered by insurance, which lack of coverage arises solely as a result of Borrower's failure to maintain the insurance required under this Security Instrument; or
- 2.9. This Security Instrument shall cease to constitute a first priority lien on the Property (other than in accordance with its terms); or

- 2.10. Seizure or forfeiture of the Property, or any portion thereof, or Borrower's interest therein, resulting from criminal wrongdoing or other unlawful action of Borrower, its affiliates, or any tenant in the Property under any federal, state or local law; or
- 2.11. If any default occurs under the Indemnity given by Borrower and Indemnitor, if any, to Lender and such default continues after the expiration of applicable notice and grace periods, if any; or
- 2.12. If any default occurs under any guaranty or indemnity executed in connection herewith and such default continues after the expiration of applicable grace periods, if any; or
- 2.13. Any other default or Event of Default occurs under this Security Instrument, the Note or any of the other Loan Documents, or a default occurs under any other agreement of Borrower relating to the Loan.

# ARTICLE 3 REMEDIES

- 3.1. <u>List of Remedies</u>. At any time following an Event of Default, Lender may, at its option, and without notice to or demand upon Borrower:
- 3.1.1. Declare any or all indebtedness secured by this Security Instrument to be due and payable immediately;
- 3.1.2. Enter onto the Property, and it shall be lawful for the Lender, by such officer or agents, servants and employees as it may appoint or by court appointed receiver, to take possession of the Property (with the relevant books, papers and accounts of the Borrower), and to hold, operate and manage such Property, and from time to time make all needful repairs, and such alterations, additions, advances and improvements as to them shall seem wise; and to receive the rents, income, issues and profits thereof and out of them to pay all proper costs and expenses of so taking, holding and managing such Property, including reasonable compensation to the Lender, its agents, servants and employees and counsel, and any charges of the Lender hereunder, and any taxes and assessments and other charges prior to the lien of these presents which the Lender may deem appropriate to pay. The remainder of the monies so received by it shall be utilized to pay interest and principal on Loan as provided herein;
- 3.1.3. Cause Borrower to assemble any Personal Property and deliver it to Lender at a place designated by Lender;
- 3.1.4. Bring a court action to foreclose this Security Instrument or to enforce its provisions or any of the indebtedness or obligations secured by this Security Instrument;
- 3.1.5. Cause any or all of the Property to be sold under the power of sale granted by this Security Instrument in any manner permitted by applicable law;
- 3.1.6. Exercise any other right or remedy available under any of the Loan Documents, or otherwise available under law or in equity, including without limitation, rights and remedies with respect to the Personal Property that are available to a Secured Party under the Uniform Commercial Code, and the rights and remedies under Section 3.3 below.

3.2. Appointment of a Receiver. Upon the filing of a bill in equity, or other commencement of judicial proceedings to enforce the rights of the Lender, the Lender, as a matter of right, and without regard to the sufficiency of the security shall be entitled, if Lender in its sole discretion so desires, to the appointment (immediately and without notice to the Borrower, which is hereby waived) of a receiver of the Property, and of the income, rents, issues and profits thereof, pending such proceedings, with such powers as may be required to protect the interest of the Lender as the court making such appointment shall confer.

### 3.3. Acceleration; Remedies.

- 3.3.1. At any time during the existence of an Event of Default, Lender, at Lender's option, may declare the Indebtedness to be immediately due and payable without further demand. After giving Borrower notice of the occurrence of an Event of Default in the manner prescribed by Oregon law, Lender may invoke the power of sale and any other remedies permitted by Oregon law or provided in this Security Instrument or in any other Loan document. Borrower acknowledges that the power of sale granted by this Security Instrument may be exercised by Lender without prior judicial hearing. Borrower has the right to bring an action to assert that an Event of Default does not exist or to raise any other defense Borrower may have to acceleration and sale. Lender may also foreclose this Security Instrument judicially as a mortgage. Lender shall be entitled to collect all costs and expenses incurred in pursuing such remedies, including attorneys' fees and costs of documentary evidence, abstracts and title reports.
- 3.3.2. If Lender invokes the power of sale, Lender shall give written notice to Trustee of the occurrence of the Event of Default and of Lender's election to cause the Property to be sold. Trustee and Lender shall give such notices as Oregon law may require to Borrower and to all other persons entitled to receive notice under Oregon law. After the lapse of such time as my be required by Oregon law, Trustee shall sell the Property according to Oregon law. Trustee may sell the Property at the time and place and under the terms designated in the notice of sale in one or more parcels and in such order as Trustee may determine. Trustee may postpone the sale of all or any part of the Property for a period or periods not exceeding a total of 180 days by public announcement at the time and place fixed in the notice of sale. Lender or Lender's designee may purchase the Property at any sale.
- 3.3.3. Trustee shall deliver to the purchaser at the sale, within a reasonable time after the sale, a deed conveying the Property so sold without any covenant or warranty, express or implied. The recitals in the Trustee's deed shall be prima facie evidence of the truth of the statements made in those recitals. Trustee shall apply the proceeds of the sale in the following order: (a) to all costs and expenses of the sale, including Trustee's fees not to exceed five percent (5%) of the gross sales price, attorneys' fees and costs of title evidence; (b) to the indebtedness in such order as Lender, in Lender's discretion, directs; and (c) the excess, if any, to the person or persons legally entitled to the excess.
- 3.4 <u>Waiver of Rights</u>. Borrower waives all rights to direct the order in which any of the Property shall be sold in the event of any sale under this Security Instrument, and also any right to have any of the Property marshaled upon any sale.
- 3.5. Remedies are Cumulative. All remedies contained in this Security Instrument are cumulative, and Lender also has all other remedies provided by law, in equity, or in any other agreement between Borrower and Lender. No delay or failure by Lender to exercise any right or remedy under this Security Instrument shall be construed to be a waiver of that right or remedy or of any default by Borrower. Lender may exercise any one or more of its rights and remedies at its option without regard to the adequacy of its security.

- 3.6. Payment of Expenses. Borrower shall pay all of Lender and Trustee's expenses incurred in any efforts to enforce or otherwise protect any terms of this Security Instrument, whether or not any lawsuit is filed, including but not limited to legal fees and disbursements, foreclosure costs, escrow fees, filing fees, recording fees, and title charges.
- 3.7. No Cure or Waiver. Neither Lender nor Trustee nor any receiver's entry upon and taking possession of all or any part of the Property, nor any collection of rents, issues, profits, insurance proceeds, condemnation proceeds or damages, other security or proceeds of other security, or other sums, nor the application of any collected sum to any Obligation, nor the exercise of any other right or remedy by Lender or Trustee or any receiver shall cure or waive any breach, Default or notice of default under this Security Instrument, or nullify the effect of any notice of default or sale (unless all Obligations then due have been paid and performed and Borrower has cured all other defaults), or impair the status of the security, or prejudice Lender or Trustee in the exercise of any right or remedy, or be construed as an affirmation by Lender of any tenancy, lease, or option or a subordination of the lien of this Security Instrument.
- 3.8. Power to File Notices and Cure Defaults. Borrower hereby irrevocably appoints Lender and its successors and assigns as its attorney-in-fact, which agency is coupled with an interest, (a) to execute and record any notices of completion, cessation of labor, or any other notices that Lender deems appropriate to protect Lender's interest, and (b) upon the occurrence of a Default, to perform any obligation of Borrower hereunder; provided, that (i) Lender, as such attorney-in-fact, shall only be accountable for such funds as are actually received by Lender; and (ii) Lender shall not be liable to Borrower or any other person or entity for any failure to act under this section.
- 3.9 <u>Waiver of Jury Trial</u>. EACH OF THE PARTIES HERETO IRREVOCABLY WAIVES ANY AND ALL RIGHT TO TRIAL BY JURY IN ANY LEGAL PROCEEDING ARISING OUT OF OR RELATING TO THIS AGREEMENT OR THE TRANSACTIONS CONTEMPLATED HEREBY.

# ARTICLE 4 MISCELLANEOUS

- 4.1. <u>Invalidity</u>. The invalidity or unenforceability of any one or more provisions of this Security Instrument will in no way affect any other provision.
- 4.2. Notices. All notices given under this Security Instrument must be in writing and will be effectively served upon personal delivery, overnight delivery by a national overnight delivery service, or, if mailed, no later than forty-eight (48) hours after deposit in first class or certified United States mail, postage prepaid, sent to Lender at its address appearing on the front page of this Security Instrument and sent to Borrower at its address appearing on the front page of this Security Instrument, which address may be changed by written notice.
- 4.3. Rights of Lender to Release Debtors or Security. Without affecting Borrower's liability for the payment of any of the indebtedness secured by this Security Instrument, Lender may from time to time and without notice to Borrower (a) release any person liable for the payment of this indebtedness, (b) extend or modify the terms of that indebtedness, or (c) accept additional real or personal property of any kind as security, or alter, substitute or release any property securing that indebtedness, or (d) cause the Trustee to consent to the making of any map or plat of the Property, or to reconvey any part of the Property, or to join in granting any easement or creating any restriction on the Property, or to join in any subordination or other agreement affecting this Security Instrument.

- 4.4. <u>Inspection Rights</u>. Lender may at any reasonable times enter upon and inspect the Property in person or by agent.
- 4.5. <u>Reconveyance</u>. Upon payment of the indebtedness, Lender shall request Trustee to reconvey the Property and shall surrender this Instrument and the Note to Trustee. Trustee shall reconvey the Property without warranty to the person or persons legally entitled thereto. Such person or persons shall pay Trustee's reasonable costs incurred in so reconveying the Property and costs of recording, if any.
- 4.6. Governing Law. This Security Instrument and all rights and obligations hereunder shall be governed by and interpreted according to the laws of the state where the Property is located.
- 4.7. <u>Use of Pronouns</u>. The term "Borrower" includes both the original Borrower and any subsequent owner or owners of any of the Property, and the term "Lender" includes the original Lender and also any future owner or holder, including pledges and participants, of the Note or any interests therein. Whenever the context requires, the singular includes the plural and vice versa and each gender includes each other gender.
- 4.8. <u>Headings: Underlining</u>. The headings of the articles and sections of this Security Instrument are for convenience only and do not limit its provisions. The use of underlining in this Security Instrument is for convenience only, and the parties understand and agree that the presence or absence of underlining shall not be used in interpreting or construing this Security Instrument or any provision hereof.
- 4.9. <u>Waiver</u>. Neither the acceptance of any partial or delinquent payment or performance nor the failure to exercise any rights upon a default shall be a waiver of Borrower's obligations hereunder. Lender's consent to any act or omission by Borrower will not be a consent to any other or subsequent act or omission or a waiver of the need for such consent in any future or other instance.
- 4.10. <u>Successors and Assigns</u>. Subject to the provisions of Section 1.6 hereof, the terms of this Security Instrument shall bind and benefit heirs, legal representatives, successors and assigns of Borrower and Lender and the successors in trust of Trustee.
- 4.11. <u>Joint and Several Liability</u>. If Borrower consists of more than one person or entity, each shall be jointly and severally liable to perform the Obligations of Borrower.
- 4.12. <u>Substitute Trustee</u>. In accordance with Oregon law, Lender may from time to time appoint a successor trustee to any Trustee appointed under this Instrument who has ceased to act. Without conveyance of the Mortgaged Property, the successor trustee shall succeed to all the title, power and duties conferred upon the predecessor Trustee and by Oregon law.
- 4.13. <u>Subrogation</u>. If, and to the extent that, the proceeds of the loan evidenced by the Note are used to pay, satisfy or discharge any obligation of Borrower for the payment of money that is secured by a pre-existing mortgage, deed of trust or other lien encumbering the Mortgaged Property (a "Prior Lien"), such loan proceed shall be deemed to have been advanced by Lender at Borrower's request, and Lender shall automatically, and without further action on its part, be subrogated to the rights, including lien priority, of the owner or holder of the obligation secured by the Prior Lien, whether or not the Prior Lien is released.

- 4.14. No Change In Facts or Circumstances. All information in the application for the loan submitted to Lender (the "Loan Application") and in all financial statements, rent rolls, reports, certificates and other documents submitted in connection with the Loan Application are complete and accurate in all material respects. There has been no material adverse change in any fact or circumstance that would make any such information incomplete or inaccurate.
- 4.15. <u>Time of the Essence</u>. Time of the Essence as to all obligations under this security instrument.
- 4.16. Requests For Notice. Borrower requests that a copy of any notice of default and notice of sale required by law be mailed to it at its address set forth above.
  - 4.17. No Fiduciary Duty. Lender owes no fiduciary or other special duty to Borrower.
- 4.18. Conformity of Remedies; Mortgage. Any procedures or remedies provided herein shall be modified by and replaced with, where inconsistent with or required by, any procedures or requirements of the laws of the state in which the Property is located. In addition, should this instrument be or become ineffective as a Security Instrument, then these presents shall be construed and enforced as a realty mortgage with the Borrower being the mortgagor and Lender being the mortgagee.
- 4.19. Forced Place Insurance Notice. WARNING: UNLESS YOU PROVIDE US WITH EVIDENCE OF THE INSURANCE COVERAGE AS REQUIRED BY THIS SECURITY AGREEMENT OR THE OTHER LOAN DOCUMENTS, WE MAY PURCHASE INSURANCE AT YOUR EXPENSE TO PROTECT OUR INTEREST. THIS INSURANCE MAY, BUT NEED NOT, ALSO PROTECT YOUR INTEREST. IF THE COLLATERAL BECOMES DAMAGED, THE COVERAGE WE PURCHASE MAY NOT PAY ANY CLAIM YOU MAKE OR ANY CLAIM MADE AGAINST YOU. YOU MAY LATER CANCEL THIS COVERAGE BY PROVIDING EVIDENCE THAT YOU HAVE OBTAINED PROPERTY COVERAGE ELSEWHERE.

YOU ARE RESPONSIBLE FOR THE COST OF ANY INSURANCE PURCHASED BY US. THE COST OF THIS INSURANCE MAY BE ADDED TO YOUR LOAN BALANCE. IF THIS COST IS ADDED TO YOUR LOAN BALANCE, THE INTEREST RATE PAYABLE UNDER THE UNDERLYING LOAN WILL APPLY TO THIS ADDED AMOUNT. THE EFFECTIVE DATE OF THE COVERAGE MAY BE THE DATE YOUR PRIOR COVERAGE LAPSED OR THE DATE YOU FAILED TO PROVIDE PROOF OF COVERAGE.

THE COVERAGE WE PURCHASE MAY BE CONSIDERABLY MORE EXPENSIVE THAN INSURANCE YOU CAN OBTAIN ON YOUR OWN AND MAY NOT SATISFY ANY NEED FOR PROPERTY DAMAGE COVERAGE OR ANY MANDATORY LIABILITY INSURANCE REQUIREMENTS IMPOSED BY APPLICABLE LAW. (Each reference to "you" and "your" shall refer to Borrower and each reference to "us" and "we" shall refer to Lender.)

4.20. No Oral Commitments Notice. UNDER OREGON LAW, MOST AGREEMENTS, PROMISES AND COMMITMENTS MADE BY LENDER AFTER OCTOBER 3, 1989, CONCERNING LOANS AND OTHER CREDIT EXTENSIONS WHICH ARE NOT FOR PERSONAL, FAMILY OR HOUSEHOLD PURPOSES OR SECURED SOLELY BY THE BORROWER'S RESIDENCE MUST IN WRITING, EXPRESS CONSIDERATION AND BE SIGNED BY LENDER TO BE ENFORCEABLE.

# ARTICLE 5 ASSIGNMENT OF LEASES AND RENTS

- 5.1. <u>Scope of Assignment</u>. Borrower hereby absolutely and irrevocably grants, sells, assigns, transfers and sets over to Lender:
- 5.1.1. Rents. All Rents now existing or hereafter created and affecting all or any portion of the Property or the use or occupancy thereof.
- 5.1.2. <u>Leases</u>. All of Borrower's right, title and interest in and to all leases, subleases, subtenancies, licenses, occupancy agreements and concessions covering Property or any portion thereof or space therein now or hereafter existing, including all modifications, amendments, extensions and renewals thereof, and all rights and privileges incident thereto (collectively "Leases").
- 5.1.3. <u>Security Deposits</u>. All security deposits, guaranties and other security now or hereafter held by Borrower as security for the performance of the obligations of the Lessees under the Leases.
- 5.2. Effect of Assignment. This Assignment is intended by Borrower and Lender to create and shall be construed to create an assignment to Lender of all of Borrower's right, title and interest in the Rents and in the Leases, and shall be deemed to create a security interest therein for the payment of any indebtedness or the performance of any obligations of Borrower under the Note, the Trust Indenture or this Security Instrument. Borrower and Lender further agree that, during the term of this Assignment, the Rents shall not constitute property of Borrower (or of any estate of Borrower) within the meaning of 11 U.S.C. § 541, as amended from time to time.
- shall not have occurred and be continuing hereunder, Lender hereby grants to Borrower a revocable license to enforce the Leases, to collect the Rents, to apply the Rents to the payment of costs and expenses incurred in connection with the development, construction, operation, maintenance, repair and restoration of the Property, and to any indebtedness secured thereby and to distribute the balance, if any, to Borrower. As a condition of this license, Borrower shall provide Lender copies of all lease agreements on any portion of the Property with a lease period of one (1) year or more in duration. Copies of lease agreement for periods of less than one (1) year shall be delivered to Lender only in the event Borrower, in the exercise of appropriate business care, shall determine that the lease is of such importance to the Lender's interest in the collateral that the existence and terms of the lease should be disclosed.
- thereafter during the continuance of such default, Lender shall have the right to revoke the license granted to Borrower hereby by giving written notice of such revocation to Borrower. Upon such revocation, Borrower shall promptly deliver to Lender all Rents then held by Borrower and Lender shall thereafter be entitled to enforce the Leases, to collect and receive, without deduction or offset, all Rents payable thereunder, including, but not limited to, all Rents which were accrued and unpaid as of the date of such revocation and to apply such Rents as provided in this Security Instrument.

#### 5.5. Appointment of Borrower as Agent for Lender.

5.5.1. <u>Purpose of Appointment</u>. Upon such revocation, Lender may, at its option, appoint Borrower to act as agent for Lender for the purpose of:

- 5.5.1.1. Managing and operating the Property and paying all expenses incurred in connection therewith and approved by Lender.
  - 5.5.1.2. Enforcing the provisions of the Leases.
  - 5.5.1.3. Collecting all Rents due thereunder.
- 5.5.2. Notice to Borrower to Act as Agent. If Lender so elects, Lender shall give written notice thereof to Borrower and Borrower agrees to act as agent of assignee for the purpose or purposes specified in such notice. Borrower shall promptly comply with all instructions and directions from Lender with respect thereto. Borrower shall not be entitled to any management fee, commission or other compensation unless expressly agreed to in writing by Lender.
- 5.5.3. <u>Deposit of Rents Collected</u>. All Rents collected by Borrower as agent for Lender pursuant to this Section shall be immediately deposited in an insured account in the name of Lender in a bank or other financial institution designated by Lender. All Rents collected by Borrower and all amounts deposited in such account, including interest thereon, shall be the property of Lender and Borrower shall not be entitled to withdraw any amount from such account without the prior written consent of Lender.
- 5.5.4. Purpose of Agency. The agency hereby created shall be solely responsible for the purpose of implementing the provisions of this Assignment and collecting the Rents due Lender hereunder. Nothing contained herein shall place upon Lender the responsibility for the management, control, operation, repair, maintenance or restoration of the Property nor shall Lender be liable under or be deemed to have assumed Borrower's obligations with respect to the Leases. Lender may at any time terminate the agency relationship with Borrower by written notice to Borrower.
- 5.6. Collection by Lender. Upon the occurrence of an Event of Default and at any time thereafter during the continuance thereof, Lender shall have the right, in addition to the rights granted pursuant to this Section 5.6 hereof, to collect all or any portion of the Rents assigned hereby directly or through a court-appointed receiver. Such right shall include any and all of the following:
- 5.6.1. <u>Notice to Lessees to Pay Rents to Lender</u>. The right to notify the Lessee or Lessees under the Leases, with or without taking possession of the Property, to demand that all Rents under such Leases thereafter be paid to Lender;
- 5.6.2. Enter and Possess the Property. The right to enter into possession of the Property, to assume control with respect to and to pay all expenses incurred in connection with the development, construction, operation, maintenance, repair or restoration of the Property, to enforce all Leases and to collect all Rents due there under, to apply all Rents received by Lender, to amend, modify, extend, renew and terminate any or all Leases, to execute new Leases, and to do all other acts which Lender shall determine, in its sole discretion, to be necessary or desirable to carry out the purposes of this Assignment; and
- 5.6.3. Specific Performance. The right to specifically enforce the provisions of this Assignment and if Lender shall so elect, to obtain the appointment of a receiver pursuant to and in accordance with the provisions of this Security Instrument.
- 5.7. <u>Protection of Lessees</u>. Borrower and Lender agree that all Lessees under any Leases shall be bound by and required to comply with the provisions of this Assignment. In connection therewith, Borrower and Lender further agree as follows:

- 5.7.1. <u>Notice to Lessees of Assignment</u>. If requested by Lender, Borrower shall: (i) notify each Lessee under any Lease now affecting all or any portion of the Property of the existence of this Assignment and the rights and obligations of Borrower and Lender hereunder; (ii) provide each Lessee with a copy of this Assignment; and (iii) obtain such Lessee's agreement to be bound and comply with the provisions hereof.
- 5.7.2. <u>Reference to Assignment</u>. All Leases hereafter executed with respect to the Property or any portion thereof shall contain a reference to this Assignment and shall state that such Lessee shall be bound by and shall comply with the provisions hereof.
- 5.7.3. Occurrence of Event of Default. Upon the occurrence of an Event of Default and at any time thereafter during the continuance thereof, Lender may, at its option, send any Lessee a notice to the effect that: (i) an Event of Default has occurred and that Lender has revoked Borrower's license to collect the Rents; (ii) Lender has elected to exercise its rights under this Assignment; and (iii) such Lessee is thereby directed to thereafter make all payments of Rents and to perform all obligations under its lease or for the benefit of Lender or as Lender shall direct.
- 5.7.4. Notice to Lessee to Comply with Leases. Upon receipt of any such notice from Lender, each Lessee is hereby instructed by Borrower and Lender to comply with the provisions of such notice, to make all payments of Rents and to perform all obligations under the lease to and for the benefit of Lender or as Lender shall direct. Such notice and direction shall remain effective until the first to occur of: (i) the receipt by Lessee of a subsequent notice from Lender to the effect that such Event of Default has been cured or that Lender has appointed Borrower to act as agent for Lender pursuant to this Assignment; (ii) the appointment of a receiver pursuant to this Assignment, in which event such Lessee shall thereafter make payments of Rents and perform all obligations under the leases as may be directed by such receiver; or (iii) the issuance of an order of a court of competent jurisdiction terminating this Assignment or otherwise directing such Lessee to pay Rents and perform its obligations in a manner inconsistent with said notice.
- 5.7.5. <u>Lessee's Reliance on Notice from Lender</u>. Each Lessee shall be entitled to rely upon any notice from Lender and shall be protected with respect to any payment of Rents made pursuant to such notice.
- 5.7.6. No Duty for Lessee to Investigate. Each Lessee who receives a notice from Lender pursuant to this Assignment shall not be required to investigate or determine the validity or accuracy of such notice or the validity or enforceability of this Assignment. Borrower hereby agrees to indemnify, defend and hold such Lessee harmless from and against any and all loss, claim, damage or liability arising from or related to payment of Rents or performance of obligations under any lease by such Lessee made in good faith in reliance on and pursuant to such notice.
- 5.7.7. No Assumption by Lender of Lease Obligations. The payment of Rents to Lender pursuant to any such notice and the performance of obligations under any Lease to or for the benefit of Lender shall not cause Lender to assume or be bound by the provisions of such Lease, including, but not limited to, duty to return any security deposit to the Lessee under such lease unless and to the extent such security deposit was paid to Lender by Borrower.
- 5.7.8. <u>Assignment Binding on Lessees</u>. The provisions of this Section 5.7 are expressly made for the benefit of and shall be binding on and enforceable by each Lessee under any Lease now or hereafter affecting all or any portion of the Property.

- 5.8. <u>Application of Rents; Security Deposits</u>. All Rents received by Lender pursuant to this Assignment shall be applied by Lender, in its sole discretion, to any of the following:
- 5.8.1. First, to pay any costs and expenses of collection of the Rents that may be incurred by Lender;
- 5.8.2. Second, to pay any costs and expenses incurred by Lender in connection with the development, construction, operation, maintenance, repair or restoration of the Property;
- 5.8.3. Third, to the establishment of reasonable reserves for working capital and for anticipated or projected costs and expenses of the Property, including, without limitation, capital improvements which may be necessary or desirable or required by law;
- 5.8.4. Fourth, to the payment of any indebtedness then owing by Borrower to Lender; and
- 5.8.5. Thereafter, to remit the remainder, if any, to the person or persons entitled thereto.
- 5.8.6. In connection therewith, Borrower further agrees that all Rents received by Lender from any Lessee may be allocated, if Lender so elects, to the payment of all current obligations of such Lessee under its Lease and not to amounts which may be accrued and unpaid as of the date of revocation of Borrower's license to collect such Rents. Lender may, but shall have no obligation to, pursue any Lessee for the payment of Rents which may be due under its lease with respect to any period prior to the exercise of Lender's rights under this Assignment or which may become due thereafter. Lender shall not be liable to any Lessee for the payment or return of any security deposit under any Lease unless and to the extent that such security deposit has been paid to and received by Lender, and Borrower agrees to indemnify, defend and hold Lender harmless from and against any and all losses, claims, damages or liabilities arising out of any claim by a Lessee with respect thereto. Borrower further agrees that the collection of Rents by Lender and the application of such Rents by Lender to the costs, expenses and obligations referred to herein shall not cure or waive any default or Event of Default or invalidate any act (including, but not limited to, any sale of all or any portion of the Property or any property now or hereafter securing the Loans) done in response to or as a result of such Event of Default or pursuant to any notice of default or notice of sale issued pursuant to this Security Instrument.

## 5.9. Covenants of Borrower. Borrower agrees as follows:

- 5.9.1. No Amendment or Termination of Leases. Borrower shall not enter into, amend, modify or terminate any lease of all or any portion of the Property, except in accordance with the provisions of this Security Instrument;
- 5.9.2. No acceptance of Advance Rent. Borrower shall not accept advance rent in excess of one (1) month from any Lessee without the prior written consent of Lender;
- 5.9.3. <u>Delivery of Leases</u>. Upon request by Lender, Borrower shall provide Lender with true, correct and complete copies of all Leases, together with such other information relating to the Leases or to the Lessees thereunder as Lender shall reasonably request; and
- 5.9.4. <u>Lender's Rights to Inspect Books and Records</u>. Upon request of Lender, Borrower shall make available to Lender all books, records, financial statements and other information relating to the Leases, the collection of all Rents, and the disposition and disbursement thereof.

1

- 5.10. Priority of Assignment; Further Assurances. Borrower hereby represents and warrants that the Assignment of Rents hereby granted is a first priority assignment and that no other assignments of all or any portion of the Rents or the leases exist or remain outstanding. Borrower agrees to take such action and to execute, deliver and record such documents as may be reasonably necessary to evidence such assignment, to establish the priority thereof and to carry out the intent and purpose hereof, if requested by Lender, Borrower shall execute a specific assignment of any lease now or hereafter affecting all or any portion of the Property.
- 5.11. Lender Not Responsible for Borrower's Obligations. Nothing contained herein shall operate or be construed to obligate Lender to perform any of the terms, covenants and conditions contained in any lease or otherwise to impose any obligation upon Lender with respect to any lease, including, but not limited to, any obligation arising out of any covenant of quiet enjoyment therein contained in the event the Lessee under any such Lease shall have been joined as a party defendant in any action to foreclose and the estate of such Lessee shall have been thereby terminated. Prior to actual entry into and taking possession of the Property by Lender, this Assignment shall not operate to place upon Lender any responsibility for the operation, control, care, management or repair of the Property or any portion thereof and the execution of this Assignment by Borrower shall constitute conclusive evidence that all responsibility for the operation, control, care, management and repair of the Property is and shall be that of Borrower, prior to such actual entry and taking of possession.
- 5.12. <u>Termination of Assignment</u>. A full and complete release and reconveyance of this Security Instrument shall operate as a full and complete release of all of Lender's rights and interest hereunder. Upon the recordation of such release and reconveyance, this Assignment shall thereafter be void and of no further effect.

THIS SECURITY INSTRUMENT IS A FIRST DEED OF TRUST. NO FURTHER DEEDS OF TRUST OR SECURITY DEEDS WILL BE RECORDED AGAINST THE PROPERTY WITHOUT THE PRIOR WRITTEN CONSENT OF THE LENDER. FAILURE TO COMPLY WITH THIS PROVISION SHALL CONSTITUTE A DEFAULT AND THE LOANS SHALL IMMEDIATELY BECOME DUE AND PAYABLE. CONSENT TO ONE FURTHER ENCUMBRANCE SHALL NOT BE DEEMED TO BE A WAIVER OF THE RIGHT TO REQUIRE SUCH CONSENT TO FUTURE OR SUCCESSIVE ENCUMBRANCES.

IN WITNESS WHEREOF, the undersigned have hereto set their hand and seal the above day and year above written.

	BORROWER:
	By:  Stan/Russell, Senior Pastor  By:  William Stine, Secretary/Treasurer
STATE OF OREGON  COUNTY OF WALKAWAS  This instrument was acknowle Russell, Senior Pastor, and William Stine	) ss.  edged before me on 9/22/15, by Stange, Secretary/Treasurer, of Horizon Community Church.
(SEAL)  My commission expires 6 [19]	Notary Public 7
	OFFICIAL SEAL SHERRI R MARSDEN NOTARY PUBLIC - OREGON COMMISSION NO. 478293 MY COMMISSION EXPIRES JUNE 19, 2017

### EXHIBIT "A"

### Legal Description

## PARCEL I:

#### TRACT 1:

A TRACT OF LAND LYING IN THE SOUTHEAST ONE-QUARTER OF SECTION 35, TOWNSHIP 2 SOUTH, RANGE I WEST OF THE WILLAMETTE MERIDIAN, IN THE COUNTY OF WASHINGTON AND STATE OF OREGON, DESCRIBED AS FOLLOWS:

BEGINNING AT THE NORTHEAST CORNER OF THE SOUTHWEST ONE-QUARTER OF THE SOUTHEAST ONE-QUARTER OF SAID SECTION 35; THENCE EAST 676.0 FEET TO A POINT ON THE WESTERLY RIGHT OF WAY LINE OF THE R.H. BALDOCK FREEWAY;

THENCE SOUTHERLY ALONG SAID WESTERLY RIGHT OF WAY LINE 675.0 FEET TO A POINT ON THE NORTHERLY LINE OF LOT 4, TUALATIN ORCHARD TRACT [PLAT BOOK 6, PAGE 0022], WASHINGTON COUNTY, OREGON;

THENCE WESTERLY ALONG SAID NORTHERLY LINE AND ITS EXTENSION THEREOF 490.0 FEET TO THE SOUTHEAST CORNER OF PARCEL I AS DESCRIBED IN DEED TO JAMES KING & CO., AN OREGON CORPORATION, RECORDED APRIL 25, 1975, IN BOOK 1020, PAGE 0386, DEED RECORDS OF WASHINGTON COUNTY, OREGON;

THENCE NORTH 0° 14' EAST 330.0 FEET TO THE NORTHEAST CORNER OF SAID KING TRACT; THENCE SOUTH 89° 53' 45" WEST ALONG THE NORTHERLY LINE OF SAID KING TRACT 1380.12 FEET TO A POINT ON THE EASTERLY RIGHT OF WAY LINE OF STATE HIGHWAY 217 (SW BOONES FERRY ROAD);

THENCE NORTHERLY ALONG THE EASTERLY RIGHT OF WAY LINE TO A POINT ON THE SOUTH LINE OF THAT TRACT OF LAND CONVEYED TO KENNETH L. FURROW, ET UX, RECORDED MARCH 25, 1970, IN BOOK 774, PAGE 0864, DEED RECORDS OF WASHINGTON COUNTY, OREGON;

THENCE EAST 1280 FEET TO A POINT ON THE WEST LINE OF THAT TRACT OF LAND CONVEYED TO THE CITY OF TUALATIN, RECORDED JULY 12, 1971, IN BOOK 825, PAGE 0873, DEED RECORDS OF WASHINGTON COUNTY, OREGON (SAID POINT BEING 16.5 FEET SOUTH OF THE NORTHWEST CORNER OF SAID CITY OF TUALATIN TRACT);

THENCE SOUTH ALONG SAID WEST LINE EXTENDED 660.0 FEET;

THENCE EAST 16.5 FEET:

THENCE NORTH 16.5 FEET TO THE POINT OF BEGINNING.

SAVE AND EXCEPT PARCELS A, B, C, & D AS FOLLOWS:

## PARCEL A:

BEGINNING AT A POINT WHICH IS 295 FEET NORTH OF THE SOUTHWEST CORNER OF THE NORTHWEST ONE-QUARTER OF THE SOUTHEAST ONE-QUARTER OF SECTION 35, TOWNSHIP 2 SOUTH, RANGE 1 WEST OF THE WILLAMETTE MERIDIAN, IN THE COUNTY OF WASHINGTON AND STATE OF OREGON;

THENCE EAST 380 FEET TO A POINT;

THENCE SOUTH 575 FEET TO A POINT;

THENCE WEST TO A POINT IN THE CENTER OF SOUTHWEST BOONES FERRY ROAD (STATE HIGHWAY NO. 217);

THENCE IN A NORTHERLY DIRECTION ALONG THE CENTER LINE OF SOUTHWEST BOONES FERRY ROAD TO THE POINT OF BEGINNING.

#### PARCEL B:

BEGINNING AT A POINT WHICH IS 295 FEET NORTH OF THE SOUTHWEST CORNER OF THE NORTHWEST ONE-QUARTER OF THE SOUTHEAST ONE-QUARTER OF SECTION 35, TOWNSHIP 2 SOUTH, RANGE 1 WEST OF THE WILLAMETTE MERIDIAN, IN THE COUNTY OF WASHINGTON AND STATE OF OREGON;

THENCE EAST 740 FEET TO A POINT;

THENCE SOUTH 625 FEET TO THE TRUE POINT OF BEGINNING;

THENCE NORTH 625 FEET TO A POINT;

THENCE WEST 360 FEET TO A POINT;

THENCE SOUTH 575 FEET TO A POINT;

THENCE WEST TO A POINT IN THE CENTER OF SOUTHWEST BOONES FERRY ROAD (STATE HIGHWAY NO. 217);

THENCE IN A SOUTHERLY DIRECTION TO THE NORTHWEST CORNER OF THAT CERTAIN TRACT OF LAND CONVEYED TO GEORGE H. ANDREWS BY BARGAIN AND SALE DEED, RECORDED APRIL 25, 1975 IN BOOK 1020, PAGE 0383, RECORDS OF WASHINGTON COUNTY, OREGON;

THENCE EAST ALONG THE NORTH LINE OF THE SAID ANDREWS TRACT TO THE POINT OF BEGINNING.

#### PARCEL C:

A PORTION OF PARCEL I OF THOSE CERTAIN TRACTS OF LAND IN THE SOUTHEAST ONE-QUARTER OF SECTION 35, TOWNSHIP 2 SOUTH, RANGE I WEST OF THE WILLAMETTE MERIDIAN, IN THE COUNTY OF WASHINGTON AND STATE OF OREGON, CONVEYED TO GRACE COMMUNITY CHURCH OF THE ASSEMBLIES OF GOD, INC., BY DEED RECORDED JUNE 12, 2001, AS FEE NO. 2001 055727, WASHINGTON COUNTY, OREGON, DEED RECORDS, SAID PORTION BEING MORE PARTICULARLY DESCRIBED AS FOLLOWS:

BEGINNING AT A POINT ON THE SOUTH LINE OF PARCEL II, SAID DOCUMENT RECORDED JUNE 12, 2001, AS FEE NO. 2001 055727, WHICH POINT BEARS NORTH 89° 38' 45" EAST 284.71 FEET FROM THE SOUTHWEST CORNER THEREOF, AND RUNNING THENCE ALONG SAID SOUTH LINE TO THE SOUTHEAST CORNER OF SAID PARCEL II, NORTH 89° 38' 45" EAST 465.03 FEET;

THENCE SOUTH 00° 09' 07" EAST 972.37 FEET TO A POINT ON THE NORTH LINE OF THAT CERTAIN TRACT OF LAND CONVEYED TO GRACE COMMUNITY CHURCH BY DEED RECORDED JANUARY 11, 2002, AS FEE NO. 2002 004397, SAID DEED RECORDS;

THENCE SOUTH 89° 36' 05" WEST ALONG SAID NORTH LINE, 281.60 FEET;

THENCE NORTH 00° 00' 00" EAST 452.22 FEET;

THENCE NORTH 60° 00' 00" WEST 212.13 FEET;

THENCE NORTH 00° 05' 57" WEST 98.50 FEET;

THENCE NORTH 30° 00' 00" EAST 121.00 FEET;

THENCE NORTH 00° 00' 00" EAST 101.39 FEET;

THENCE NORTH 30° 00' 00" WEST 125.27 FEET TO THE POINT OF BEGINNING.

#### PARCEL D:

A PORTION OF PARCEL I OF THOSE CERTAIN TRACTS OF LAND IN THE SOUTHEAST ONE-QUARTER OF SECTION 35, TOWNSHIP 2 SOUTH, RANGE 1 WEST OF THE WILLAMETTE MERIDIAN, IN THE COUNTY OF WASHINGTON AND STATE OF OREGON, CONVEYED TO GRACE COMMUNITY CHURCH OF THE ASSEMBLIES OF GOD, INC., BY DEED RECORDED JUNE 12, 2001, AS FEE NO. 2001 055727, WASHINGTON COUNTY, OREGON, DEED RECORDS, SAID PORTION BEING MORE PARTICULARLY DESCRIBED AS FOLLOWS:

BEGINNING AT THE SOUTHEAST CORNER OF THAT CERTAIN TRACT OF LAND CONVEYED TO GRACE COMMUNITY CHURCH BY DEED RECORDED JANUARY 11, 2002, AS FEE NO. 2002 004397, SAID DEED RECORDS, AND RUNNING THENCE ALONG THE BOUNDARY OF SAID PARCEL I, NORTH 89° 34' 49" EAST 485.62 FEET, NORTH 15° 44' 54" EAST 690.21 FEET, SOUTH 89° 35' 49" WEST 674.70 FEET, SOUTH 08° 09' 07" EAST 36.50 FEET, AND SOUTH 69° 38' 49" WEST 16.50 FEET;

THENCE SOUTH 00° 09' 07" EAST 313.47 FEET TO A POINT ON THE NORTH LINE OF SAID DOCUMENT RECORDED JANUARY 11, 2002, AS FEE NO. 2002 004397;

THENCE ALONG THE BOUNDARY THEREOF, NORTH 89° 36' 05" EAST 16.50 FEET AND SOUTH 00° 08' 37" EAST 313.16 FEET TO THE POINT OF BEGINNING.

THE LEGAL DESCRIPTION WAS CREATED PRIOR TO JANUARY 01, 2008.

#### TRACT 2:

BEGINNING AT A POINT ON THE NORTH LINE OF THE SOUTHEAST ONE-QUARTER OF SECTION 35, TOWNSHIP 2 SOUTH, RANGE 1 WEST OF THE WILLAMETTE MERIDIAN, IN THE COUNTY OF WASHINGTON AND STATE OF OREGON, EAST 551 FEET FROM THE CENTER OF SAID SECTION 35;

THENCE EAST ALONG THE ONE-QUARTER SECTION LINE 752.5 FEET;

THENCE SOUTH PARALLEL TO THE WEST LINE OF SAID SOUTHEAST ONE-QUARTER 676.5 FEET TO A POINT;

THENCE WEST PARALLEL TO THE NORTH LINE OF SAID SOUTHEAST ONE-QUARTER 752.5 FEET TO A POINT;

THENCE NORTH PARALLEL WITH THE WEST LINE OF SAID SOUTHEAST ONE-QUARTER 676.5 FEET TO THE POINT OF BEGINNING.

TOGETHER WITH A PORTION OF PARCEL I OF THOSE CERTAIN TRACTS OF LAND IN THE SOUTHEAST ONE-QUARTER OF SECTION 35, TOWNSHIP 2 SOUTH, RANGE I WEST OF THE WILLAMETTE MERIDIAN, IN THE COUNTY OF WASHINGTON AND STATE OF OREGON, CONVEYED TO GRACE COMMUNITY CHURCH OF THE ASSEMBLIES OF GOD, INC., BY DEED RECORDED JUNE 12, 2001, AS FEE NO. 2001 055727, WASHINGTON COUNTY, OREGON, DEED RECORDS, SAID PORTION BEING MORE PARTICULARLY DESCRIBED AS FOLLOWS:

BEGINNING AT A POINT ON THE SOUTH LINE OF PARCEL II, SAID DOCUMENT RECORDED JUNE 12, 2001, AS FEE NO. 2001 055727, WHICH POINT BEARS NORTH 89° 38' 45" EAST 284.71 FEET FROM THE SOUTHWEST CORNER THEREOF, AND RUNNING THENCE ALONG SAID SOUTH LINE TO THE SOUTHEAST CORNER OF SAID PARCEL II, NORTH 89° 38' 45" EAST 465.03 FEET:

THENCE SOUTH 00° 09' 07" EAST 972.37 FEET TO A POINT ON THE NORTH LINE OF THAT

CERTAIN TRACT OF LAND CONVEYED TO GRACE COMMUNITY CHURCH BY DEED RECORDED JANUARY 11, 2002, AS FEE NO. 2002 004397, SAID DEED RECORDS;

THENCE SOUTH 89° 36' 05" WEST ALONG SAID NORTH LINE, 281.60 FEET;

THENCE NORTH 00° 00' 00" EAST 452.22 FEET;

THENCE NORTH 60° 00' 00" WEST 212.13 FEET;

THENCE NORTH 00° 05' 57" WEST 98.50 FEET;

THENCE NORTH 30° 00' 00" EAST 121.00 FEET;

THENCE NORTH 00° 00' 00" EAST 101.39 FEET;

THENCE NORTH 30° 00' 00" WEST 125.27 FEET TO THE POINT OF BEGINNING.

THE LEGAL DESCRIPTION WAS CREATED PRIOR TO JANUARY 01, 2008

#### TRACT 3:

BEGINNING AT A POINT WHICH IS 295 FEET NORTH OF THE SOUTHWEST CORNER OF THE

NORTHWEST QUARTER OF THE SOUTHEAST QUARTER OF SECTION 35, TOWNSHIP 2 SOUTH, RANGE 1 WEST, OF THE WILLAMETTE MERIDIAN, IN THE COUNTY OF WASHINGTON AND STATE OF OREGON;

THENCE EAST 740 FEET TO A POINT;

THENCE SOUTH 625 FEET TO THE TRUE POINT OF BEGINNING;

THENCE NORTH 625 FEET TO A POINT;

THENCE WEST 360 FEET TO A POINT;

THENCE SOUTH 575 FEET TO A POINT:

THENCE WEST TO A POINT IN THE CENTER OF SOUTHWEST BOONES FERRY ROAD (STATE HIGHWAY NO. 217);

THENCE IN A SOUTHERLY DIRECTION TO THE NORTHWEST CORNER OF THAT CERTAIN TRACT OF LAND CONVEYED TO GEORGE H. ANDREWS BY BARGAIN AND SALE DEED, RECORDED APRIL 25, 1975, IN BOOK 1020, PAGE 0383, RECORDS OF WASHINGTON COUNTY, OREGON;

THENCE EAST ALONG THE NORTH LINE OF THE SAID ANDREWS TRACT TO THE POINT OF

BEGINNING.

THE LEGAL DESCRIPTION WAS CREATED PRIOR TO JANUARY 01, 2008.

#### TRACT 4:

A TRACT OF LAND IN THE SOUTHEAST ONE-QUARTER OF SECTION 35, TOWNSHIP 2 SOUTH, RANGE 1 WEST OF THE WILLAMETTE MERIDIAN, IN THE COUNTY OF WASHINGTON AND STATE OF OREGON, BEING MORE PARTICULARLY DESCRIBED AS FOLLOWS:

BEGINNING AT A POINT ON THE NORTH LINE OF THE SOUTHEAST ONE-QUARTER OF SECTION 35, TOWNSHIP 2 SOUTH, RANGE 1 WEST OF THE WILLAMETTE MERIDIAN, IN THE COUNTY OF WASHINGTON AND STATE OF OREGON, 294 FEET EAST OF AN IRON BAR MARKING THE CENTER OF SAID SECTION;

THENCE EAST ALONG SAID NORTH LINE, 257 FEET TO A POINT;

THENCE SOUTH PARALLEL TO THE WEST LINE OF THE SOUTHEAST ONE-QUARTER OF SAID SECTION 35, A DISTANCE OF 660 FEET TO A POINT;

THENCE WEST PARALLEL TO THE NORTH LINE OF SAID SOUTHEAST ONE-QUARTER

OF SECTION 35, A DISTANCE OF 257 FEET; THENCE NORTH PARALLEL TO THE WEST LINE OF SAID SOUTHEAST ONE-QUARTER 660 FEET TO THE POINT OF BEGINNING.

ALSO, THAT PORTION OF THOSE CERTAIN LANDS DESCRIBED OF RECORD IN BOOK 731, PAGE 0454, LYING SOUTH OF, ALONG AND WITHIN 16 1/2 FEET OF THE SOUTH BOUNDARY OF THE TRACT ABOVE DESCRIBED.

### EXCEPTING THEREFROM THE FOLLOWING:

A TRACT OF LAND IN THE SOUTHEAST ONE-QUARTER OF SECTION 35, TOWNSHIP 2 SOUTH, RANGE 1 WEST OF THE WILLAMETTE MERIDIAN, IN THE COUNTY OF WASHINGTON AND STATE OF OREGON, BEING MORE PARTICULARLY DESCRIBED AS FOLLOWS:

BEGINNING AT A 5/8 INCH ROD AND CAP ON THE CENTER LINE OF SECTION 35, TOWNSHIP 2 SOUTH, RANGE 1 WEST OF THE WILLAMETTE MERIDIAN, IN THE COUNTY OF WASHINGTON AND STATE OF OREGON, SITUATED NORTH 89°41'41" EAST, 379.00 FEET FROM THE MONUMENT MARKING THE CENTER OF SAID SECTION 35; THENCE NORTH 89° 41' 41" EAST, 172.00 FEET TO A 5/8 INCH ROD AND CAP; THENCE SOUTH 0° 05' 16" EAST, 262.00 FEET PARALLEL WITH THE WEST LINE OF THE SOUTHEAST ONE-QUARTER OF SAID SECTION 35 TO A 5/8 INCH ROD AND CAP; THENCE SOUTH 89° 41' 41" WEST, 110.00 FEET TO A 5/8 INCH ROD AND CAP; THENCE NORTH 53° 03' 41" WEST, 77.67 FEET TO A 5/8 INCH ROD AND CAP; THENCE NORTH 0° 05' 16" WEST 215.00 FEET TO THE POINT OF BEGINNING.

ALSO EXCEPTING THEREFROM THAT CERTAIN PARCEL OF LAND DESCRIBED IN DEED TO WILLIAM GORDON MOORE RECORDED AUGUST 03, 1972 IN BOOK 880, PAGE 0735, RECORDS OF WASHINGTON COUNTY, OREGON.

THE LEGAL DESCRIPTION WAS CREATED PRIOR TO JANUARY 01, 2008.

Parcel I is commonly known as 23370 SW Boones Ferry Road, Tualatin, Oregon

#### PARCEL II:

THE

A TRACT OF LAND LOCATED IN THE NORTHEAST ONE-QUARTER OF SECTION 25, TOWNSHIP 2 SOUTH, RANGE I WEST OF THE WILLAMETTE MERIDIAN, IN THE CITY OF TUALATIN, COUNTY OF WASHINGTON, AND STATE OF OREGON, BEING MORE PARTICULARLY DESCRIBED AS FOLLOWS:

BEGINNING AT A 2-INCH IRON PIPE ON THE WEST LINE OF THE NORTHEAST ONE-QUARTER OF SAID SECTION MARKING THE NORTHWEST CORNER OF LOT 105, SANDHURST NO. 2 [PLAT BOOK 47, PAGE 0032], A PLAT OF RECORD; THENCE ALONG SAID ONE-QUARTER SECTION LINE NORTH 0° 09' 28" EAST, 230.00 TO

TRUE POINT OF BEGINNING;

THENCE CONTINUING ALONG SAID LINE, NORTH 0° 09' 28" EAST, 661.34 FEET TO THE SOUTH RIGHT OF WAY LINE OF SOUTHWEST SAGERT STREET (COUNTY ROAD NO. 2430) AS WIDENED FOR THE SAGERT STREET OVERPASS CROSSING THE O.D.O.T. I-5 HIGHWAY;

THENCE ALONG SAID LINE, NORTH 83° 07' 49" EAST 443.75 FEET;

THENCE NORTH 89° 38' 02" EAST, 153.21 FEET TO A POINT ON THE WESTERLY RIGHT OF WAY LINE OF SOUTHWEST 72ND AVENUE AS PLATTED PER SAID SANDHURST NO. 2 [PLAT BOOK 47, PAGE 0032];

THENCE ALONG SAID LINE, SOUTH, A DISTANCE OF 210.00 FEET;

THENCE LEAVING SAID LINE, WEST A DISTANCE OF 175.72 FEET;

THENCE SOUTH 57° 21' 18" WEST, 58.58 FEET;

THENCE SOUTH 25° 27' 48" WEST, 81.30 FEET;

THENCE SOUTH 4° 00' 00" EAST, 100.00 FEET;

THENCE SOUTH 21° 45' 18" EAST, 65.00 FEET;

THENCE SOUTH A DISTANCE OF 55.00 FEET:

THENCE SOUTH 63° 11' 36" WEST, 410.80 FEET TO THE POINT OF BEGINNING.

THE LEGAL DESCRIPTION WAS CREATED PRIOR TO JANUARY 01, 2008.

Parcel II is commonly known as 7400 SW Sagert Street, Tualatin, Oregon

### PARCEL III:

BEGINNING AT A POINT ON THE NORTHWESTERLY LINE OF SMOCKVILLE [PLAT BOOK 1, PAGE 0039], A SUBDIVISION OF RECORD IN SECTION 32, TOWNSHIP 2 SOUTH, RANGE 1 WEST, OF THE WILLAMETTE MERIDIAN, IN THE COUNTY OF WASHINGTON AND STATE OF OREGON:

THENCE NORTH 43° 18' WEST 60.0 FEET FROM THE MOST WESTERLY CORNER OF BLOCK 7, THEREOF;

AND RUNNING THENCE AT RIGHT ANGLES TO SAID NORTHWESTERLY LINE NORTH 43° 18' WEST 255.0 FEET TO AN IRON ROD;

THENCE RUNNING NORTH 72° 56' EAST 111.5 FEET TO AN IRON ROD ON THE NORTHERLY LINE OF THAT CERTAIN TRACT CONVEYED TO SHERWOOD GRANGE NO. 272, PATRONS OF HUSBANDRY, BY DEED RECORDED ON PAGE 0139 AT BOOK 316, WASHINGTON COUNTY, OREGON DEED RECORDS;

THENCE RUNNING SOUTH 43° 18' EAST 205.7 FEET TO AN IRON ROD ON THE NORTHWESTERLY LINE OF SMOCKVILLE [PLAT BOOK 1, PAGE 0039];

THENCE SOUTH 46° 42' WEST 100.0 FEET TO THE PLACE OF BEGINNING.

SAVE AND EXCEPT THAT PART DESCRIBED IN DEED TO SHERWOOD FRIENDS CHURCH OF OREGON, RECORDED IN BOOK 405, PAGE 0304, DEED RECORDS, WASHINGTON COUNTY, OREGON.

THE LEGAL DESCRIPTION WAS CREATED PRIOR TO JANUARY 01, 2008.

Parcel III is commonly known as 22240 SW Washington Street, Sherwood, Oregon

# EXHIBIT B DESCRIPTION OF COLLATERAL

- All buildings, structures and improvements of every nature whatsoever now or hereafter situated (a) on the land as described in Exhibit "A" ("Property"), and all fixtures, machinery, equipment, building materials, engines, devices for the operation of pumps, pipes, sprinkler systems, fire extinguishing apparatuses and equipment, laundry, appliances and goods of every nature now or hereafter located on or upon, or intended to be used in connection with, the Property or the improvements thereon, including, but not by way of limitation, those for the purposes of supplying or distributing heating, cooling, electricity, gas, water, air and light; and all elevators and related machinery and equipment; all plumbing; and all personal property and fixtures of every kind and character now or at any time hereafter located in or upon the Property or the improvements thereon, of which may now or hereafter be used or obtained in connection therewith, including, without limitation, fixtures, machinery, equipment, appliances (including disposals dishwashers, refrigerators, ranges, range hoods, etc.), vehicles, recreational equipment and facilities of all kinds, building supplies and materials, books and records, chattels, inventory, accounts, farm products, consumer goods, general intangibles and personal property of every kind and nature whatsoever now or hereafter owned by Debtor and located in, on or about, or used or intended to be used with or in connection with the use, operation or enjoyment of the Property or any improvements thereon, including all extensions, additions, improvements, betterments, after-acquired property, renewals, replacements and substitutions, or proceeds from a permitted sale of any of the foregoing, and all the right, title and interest of Debtor in any such fixtures, machinery, equipment, appliances, vehicles and personal property subject to or covered by any prior security agreement, conditional sales contract, chattel mortgage or similar lien or claim, together with the benefit of any deposit or payments now or hereafter made by Debtor or on behalf of Debtor; and all inventory, accounts, chattel paper, documents, equipment, fixtures, farm products, consumer goods and general intangibles constituting proceeds acquired with cash proceeds of any of the property described herein, and all other interests of every kind and character in all of the real, personal, intangible and mixed properties described herein which Debtor may now own or at any time hereafter acquire, all of which are hereby declared and shall be deemed to be fixtures and accessions to the Property and a part of the Property as between the parties hereto and all persons claiming by, through or under them.
- (b) All trade names, trademarks, service marks, logos and goodwill related thereto which in any way now or hereafter belong, relate or appertain to the Property or any improvements thereon or any part thereof or are now or hereafter acquired by Debtor.
- (c) All of the interest of Debtor in all easements, rights-of-way, licenses, operating agreements, strips and gores of land, vaults, streets, ways, alleys, passages, sewer rights, waters, water courses, water rights and powers, oil gas, other hydrocarbons, sulphur, nitrogen, carbon dioxide, helium, and other minerals, flowers, shrubs, crops, trees, timber and other emblements now or hereafter located on the Property or under or above the same or any part or parcel thereof, and all estates, rights, titles, interests, privileges, liberties, tenements, hereditaments and appurtenances, reversion and reversions and remainders, whatsoever, in any way belonging, relating or appertaining to the Property or any part thereof, or which hereafter shall in any way belong, relate or be appurtenant thereto, whether now owned or hereafter acquired by Debtor.

- (d) All income (but not limited to, all revenues, pledges, income, gifts, donations and offerings from whatever source owned by Debtor), rents, issues, royalties, profits, revenues and other benefits of the Property from time to time accruing, all payments under leases or tenancies, proceeds of insurance, condemnation awards and payments and all payments on account of oil and gas and other mineral leases, working interests, production payments, royalties, overriding royalties, rents, delay rents, operating interests, participating interests and other such entitlements, and all the estate, right, title, interest, property, possession, claim and demand whatsoever at law, as well as in equity, of Debtor of, in and to the same (hereinafter collectively referred to as the "Revenues"); reserving only the right to Debtor to collect the Revenues as provided in the Deed of Trust, Assignment of Leases and Rents and Security Agreement executed by Debtor in favor of Secured Party, as permitted by state law.
- (e) All refunds, rebates or credits in connection with any reduction in real estate taxes and assessments.
- (f) The right, in the name and on behalf of Debtor, to appear in and defend any action or proceeding brought with respect to the property and to commence any action or proceeding to protect the interest of Lender in the Property.
- All construction or development contracts, subcontracts, architectural agreements, labor, material and payment bonds, and plans and specifications relating, to the construction of improvements on the Property including, without limitation (i) any engineering or architectural agreements entered into with respect to the design and other engineering or architectural services; (ii) the plans and specifications for the construction of said improvements prepared by any engineer or architect; and (iii) any agreements entered into with contractors, suppliers, materialmen or laborers with respect to construction of improvements on the Property.
- (h) If applicable, any and all management contracts, agreements, or other correspondence entered into by and between Debtor and third parties for the management of the collateral secured hereby.
- (i) Together with any and all additional items of Debtor's personal property, furnishings, fixtures, equipment, furniture, trade fixtures, and other items of property not heretofore referenced above, including any and all musical instruments, church pews, chairs, pulpits, podiums, video and audio equipment, video monitors, sound boards, microphones, speakers, light fixtures, stage or theatrical lighting, lighting controls, security systems, telephone systems, projectors (including, but not limited to, screens and cabling), computers (including, but not limited to, network systems and associated hardware), signage, artwork and sculptures, kitchen equipment (including, but not limited to, appliances, cookware, and utensils), café/coffee equipment, office furniture and equipment (including, but not limited to, desks, tables and chairs), play sets/playground equipment, and all other items used in connection with the operation of the premises as a church and related church functions, whether previously owned, acquired as a result of this financing, or acquired through any other means now or hereafter and used in connection with the operation of the premises as a church and related church functions.



1 SW Columbia Street, Ste 1600 Portland, OR 97204 Phn - (503)222-3651 (800)929-3651

Fax - (877)242-3513

# PUBLIC RECORD REPORT FOR NEW SUBDIVISION OR LAND PARTITION

#### Supplemental

THIS REPORT IS ISSUED BY THE ABOVE-NAMED COMPANY ("THE COMPANY") FOR THE EXCLUSIVE USE OF:

Ken Allen Properties 16998 Greentree Avenue Lake Oswego , OR 97034 Phone: Fax:

Date Prepared: November 29, 2023

Effective Date : 8:00 A.M on November 15, 2023

Order No. : 7019-4116833

Subdivision :

The information contained in this report is furnished by First American Title Insurance Company (the "Company") as an information service based on the records and indices maintained by the Company for the county identified below. This report is not title insurance, is not a preliminary title report for title insurance, and is not a commitment for title insurance. No examination has been made of the Company's records, other than as specifically set forth in this report. Liability for any loss arising from errors and/or omissions is limited to the lesser of the fee paid or the actual loss to the Customer, and the Company will have no greater liability by reason of this report. This report is subject to the Definitions, Conditions and Stipulations contained in it.

#### **REPORT**

A. The Land referred to in this report is located in the County of Washington, State of Oregon, and is described as follows:

As fully set forth on Exhibit "A" attached hereto and by this reference made a part hereof.

B. As of the Effective Date, the tax account and map references pertinent to the Land are as follows:

As fully set forth on Exhibit "A" attached hereto and by this reference made a part hereof.

C. As of the Effective Date and according to the Public Records, we find title to the land apparently vested in:

As fully set forth on Exhibit "B" attached hereto and by this reference made a part hereof

D. As of the Effective Date and according to the Public Records, the Land is subject to the following liens and encumbrances, which are not necessarily shown in the order of priority:

As fully set forth on Exhibit "C" attached hereto and by this reference made a part hereof.

# EXHIBIT "A" (Land Description Map Tax and Account)

#### PARCEL 1:

A TRACT OF LAND IN THE SOUTHEAST ONE-QUARTER OF SECTION 35, TOWNSHIP 2 SOUTH, RANGE 1 WEST, WILLAMETTE MERIDIAN, WASHINGTON COUNTY, OREGON BEING MORE PARTICULARLY DESCRIBED AS FOLLOWS:

BEGINNING AT A 5/8 INCH ROD AND CAP ON THE CENTERLINE OF SECTION 35, TOWNSHIP 2 SOUTH, RANGE 1 WEST OF THE WILLAMETTE MERIDIAN, SITUATED NORTH 89°41'41" EAST, 379.00 FEET FROM THE MONUMENT MARKING THE CENTER OF SAID SECTION 35; THENCE NORTH 89°41'41" EAST 172.00 FEET TO A 5/8 INCH IRON ROD AND CAP; THENCE SOUTH 0°05'16" EAST, 262.00 FEET PARALLEL WITH THE WEST LINE OF THE SOUTHEAST ONE-QUARTER OF SAID SECTION 35 TO A 5/8 INCH ROD AND CAP; THENCE SOUTH 89°41'41" WEST, 110.00 FEET TO A 5/8 INCH ROD AND CAP; THENCE NORTH 53°03'41" WEST, 77.67 FEET TO A 5/8 INCH ROD AND CAP; THENCE NORTH 0°05'16" WEST, 215.00 FEET TO THE POINT OF BEGINNING.

PARCEL 2:

#### PARCEL I:

A TRACT OF LAND IN THE SOUTHEAST ONE-QUARTER OF SECTION 35, TOWNSHIP 2 SOUTH, RANGE 1 WEST, WILLAMETTE MERIDIAN, WASHINGTON COUNTY, OREGON BEING MORE PARTICULARLY DESCRIBED AS FOLLOWS:

BEGINNING AT THE NORTHEAST CORNER OF THE SOUTHWEST ONE-QUARTER OF THE SOUTHEAST ONE-QUARTER OF SAID SECTION 35; THENCE EAST 676.0 FEET TO A POINT ON THE WESTERLY RIGHT OF WAY LINE OF THE R.H. BALDOCK FREEWAY; THENCE SOUTHERLY ALONG SAID WESTERLY RIGHT OF WAY LINE 675.0 FEET TO A POINT ON THE NORTHERLY LINE OF LOT 4, TUALATIN ORCHARD TRACT (PLAT BOOK 6, PAGE 0022), WASHINGTON COUNTY, OREGON; THENCE WESTERLY ALONG SAID NORTHERLY LINE AND ITS EXTENSION THEREOF 490.0 FEET TO THE SOUTHEAST CORNER OF PARCEL I AS DESCRIBED IN DEED TO JAMES KING & CO., AN OREGON CORPORATION, RECORDED APRIL 25, 1975 IN VOLUME 1020, PAGE 0386, DEED RECORDS OF WASHINGTON COUNTY, OREGON: THENCE NORTH 0°14' EAST 330.0 FEET TO THE NORTHEAST CORNER OF SAID KING TRACT; THENCE SOUTH 89°53'45" WEST ALONG THE NORTHERLY LINE OF SAID KING TRACT 1380.12 FEET TO A POINT ON THE EASTERLY RIGHT OF WAY LINE OF STATE HIGHWAY 217 (SW BOONES FERRY ROAD); THENCE NORTHERLY ALONG THE EASTERLY RIGHT OF WAY LINE TO A POINT ON THE SOUTH LINE OF THAT TRACT OF LAND CONVEYED TO KENNETH L. FURROW, ET UX, RECORDED MARCH 25, 1970 IN VOLUME 774, PAGE 0864, DEED RECORDS OF WASHINGTON COUNTY, OREGON; THENCE EAST 1280 FEET TO A POINT ON THE WEST LINE OF THAT TRACT OF LAND CONVEYED TO THE CITY OF TUALATIN, RECORDED JULY 12, 1971 IN VOLUME 825, PAGE 0873, DEED RECORDS OF WASHINGTON COUNTY, OREGON (SAID POINT BEING 16.5 FEET SOUTH OF THE NORTHWEST CORNER OF SAID CITY OF TUALATIN TRACT); THENCE SOUTH ALONG SAID WEST LINE EXTENDED 660.0 FEET: THENCE EAST 16.5 FEET; THENCE NORTH 16.5 FEET TO THE POINT OF BEGINNING.

SAVE AND EXCEPT PARCELS A, B, C, & D AS FOLLOWS:

#### PARCEL A:

BEGINNING AT A POINT WHICH IS 295 FEET NORTH OF THE SOUTHWEST CORNER OF THE NORTHWEST ONE-QUARTER OF THE SOUTHEAST ONE-QUARTER OF SECTION 35, TOWNSHIP 2 SOUTH, RANGE 1 WEST OF THE WILLAMETTE MERIDIAN, IN THE CITY OF TUALATIN, COUNTY OF WASHINGTON AND STATE OF OREGON; THENCE EAST 380 FEET TO A POINT; THENCE SOUTH 575 FEET TO A POINT; THENCE WEST TO A POINT IN THE CENTER OF SW BOONES FERRY ROAD (STATE HIGHWAY NO. 217); THENCE IN A NORTHERLY DIRECTION ALONG THE CENTER LINE OF SOUTHWEST

BOONES FERRY ROAD TO THE POINT OF BEGINNING.

#### PARCEL C:

A PORTION OF PARCEL I OF THOSE CERTAIN TRACTS OF LAND IN THE SOUTHEAST ONE-QUARTER OF SECTION 35, TOWNSHIP 2 SOUTH, RANGE 1 WEST OF THE WILLAMETTE MERIDIAN, IN THE CITY OF TUALATIN, COUNTY OF WASHINGTON AND STATE OF OREGON, CONVEYED TO GRACE COMMUNITY CHURCH OF THE ASSEMBLIES OF GOD, INC., BY DEED RECORDED JUNE 12, 2001 AS FEE NO. 2001 055727, WASHINGTON COUNTY, OREGON, DEED RECORDS, SAID PORTION BEING MORE PARTICULARLY DESCRIBED AS FOLLOWS:

BEGINNING AT A POINT ON THE SOUTH LINE OF PARCEL II, SAID DOCUMENT RECORDED JUNE 12, 2001 AS FEE NO. 2001 055727, WHICH POINT BEARS NORTH 89°38'45" EAST 284.71 FEET FROM THE SOUTHWEST CORNER THEREOF, AND RUNNING THENCE ALONG SAID SOUTH LINE TO THE SOUTHEAST CORNER OF SAID PARCEL II, NORTH 89°38'45" EAST 465.03 FEET; THENCE SOUTH 00°09'07" EAST 972.37 FEET TO A POINT ON THE NORTH LINE OF THAT CERTAIN TRACT OF LAND CONVEYED TO GRACE COMMUNITY CHURCH BY DEED RECORDED JANUARY 11, 2002 AS FEE NO. 2002 004397, SAID DEED RECORDS; THENCE SOUTH 89°36'05" WEST ALONG SAID NORTH LINE, 281.60 FEET; THENCE NORTH 00°00'00" EAST 452.22 FEET; THENCE NORTH 60°00'00" WEST 212.13 FEET; THENCE NORTH 00°05'57" WEST 98.50 FEET; THENCE NORTH 30°00'00" EAST 121.00 FEET; THENCE NORTH 00°00'00" EAST 101.39 FEET; THENCE NORTH 30°00'00" WEST 125.27 FEET TO THE POINT OF BEGINNING.

#### PARCEL D:

A PORTION OF PARCEL I OF THOSE CERTAIN TRACTS OF LAND IN THE SOUTHEAST ONE-QUARTER OF SECTION 35, TOWNSHIP 2 SOUTH, RANGE 1 WEST OF THE WILLAMETTE MERIDIAN, IN THE CITY OF TUALATIN, COUNTY OF WASHINGTON AND STATE OF OREGON, CONVEYED TO GRACE COMMUNITY CHURCH OF THE ASSEMBLIES OF GOD, INC., BY DEED RECORDED JUNE 12, 2001 AS FEE NO. 2001 055727, WASHINGTON COUNTY, OREGON, DEED RECORDS, SAID PORTION BEING MORE PARTICULARLY DESCRIBED AS FOLLOWS:

BEGINNING AT THE SOUTHEAST CORNER OF THAT CERTAIN TRACT OF LAND CONVEYED TO GRACE COMMUNITY CHURCH BY DEED RECORDED JANUARY 11, 2002 AS FEE NO. 2002 004397, SAID DEED RECORDS, AND RUNNING THENCE ALONG THE BOUNDARY OF SAID PARCEL I, NORTH 89°34'49" EAST 485.62 FEET, NORTH 15°44'54" EAST 690.21 FEET, SOUTH 89°35'49" WEST 674.70 FEET, SOUTH 08°09'07" EAST 36.50 FEET, AND SOUTH 69°38'49" WEST 16.50 FEET; THENCE SOUTH 00°09'07" EAST 313.47 FEET TO A POINT ON THE NORTH LINE OF SAID DOCUMENT RECORDED JANUARY 11, 2002 AS FEE NO. 2002 004397; THENCE ALONG THE BOUNDARY THEREOF, NORTH 89°36'05" EAST 16.50 FEET AND SOUTH 00°08'37" EAST 313.16 FEET TO THE POINT OF BEGINNING.

#### PARCEL II:

BEGINNING AT A POINT ON THE NORTH LINE OF THE SOUTHEAST ONE-QUARTER OF SECTION 35, TOWNSHIP 2 SOUTH, RANGE 1 WEST OF THE WILLAMETTE MERIDIAN, IN THE CITY OF TUALATIN, COUNTY OF WASHINGTON AND STATE OF OREGON, EAST 551 FEET FROM THE CENTER OF SAID SECTION 35; THENCE EAST ALONG THE ONE-QUARTER SECTION LINE 752.5 FEET; THENCE SOUTH PARALLEL TO THE WEST LINE OF SAID SOUTHEAST ONE-QUARTER 676.5 FEET TO A POINT; THENCE WEST PARALLEL TO THE NORTH LINE OF SAID SOUTHEAST ONE-QUARTER 752.5 FEET TO A POINT; THENCE NORTH PARALLEL WITH THE WEST LINE OF SAID SOUTHEAST ONE-QUARTER 676.5 FEET TO THE POINT OF BEGINNING.

TOGETHER WITH A PORTION OF PARCEL I OF THOSE CERTAIN TRACTS OF LAND IN THE SOUTHEAST ONE-QUARTER OF SECTION 35, TOWNSHIP 2 SOUTH, RANGE 1 WEST OF THE WILLAMETTE MERIDIAN, IN THE CITY OF TUALATIN, COUNTY OF WASHINGTON AND STATE OF OREGON, CONVEYED TO GRACE COMMUNITY CHURCH OF THE ASSEMBLIES OF GOD, INC., BY DEED RECORDED JUNE 12,

2001 AS FEE NO. <u>2001 055727</u>, WASHINGTON COUNTY, OREGON, DEED RECORDS, SAID PORTION BEING MORE PARTICULARLY DESCRIBED AS FOLLOWS:

BEGINNING AT A POINT ON THE SOUTH LINE OF PARCEL II, SAID DOCUMENT RECORDED JUNE 12, 2001 AS FEE NO. 2001 055727, WHICH POINT BEARS NORTH 89°38'45" EAST 284.71 FEET FROM THE SOUTHWEST CORNER THEREOF, AND RUNNING THENCE ALONG SAID SOUTH LINE TO THE SOUTHEAST CORNER OF SAID PARCEL II, NORTH 89°38'45" EAST 465.03 FEET; THENCE SOUTH 00°09'07" EAST 972.37 FEET TO A POINT ON THE NORTH LINE OF THAT CERTAIN TRACT OF LAND CONVEYED TO GRACE COMMUNITY CHURCH BY DEED RECORDED JANUARY 11, 2002 AS FEE NO. 2002 004397, SAID DEED RECORDS; THENCE SOUTH 89°36'05" WEST ALONG SAID NORTH LINE, 281.60 FEET; THENCE NORTH 00°00'00" EAST 452.22 FEET; THENCE NORTH 60°00'00" WEST 212.13 FEET; THENCE NORTH 00°05'57" WEST 98.50 FEET; THENCE NORTH 30°00'00" EAST 121.00 FEET; THENCE NORTH 00°00'00" EAST 101.39 FEET; THENCE NORTH 30°00'00" WEST 125.27 FEET TO THE POINT OF BEGINNING.

#### PARCEL III:

BEGINNING AT A POINT WHICH IS 295 FEET NORTH OF THE SOUTHWEST CORNER OF THE NORTHWEST QUARTER OF THE SOUTHEAST QUARTER OF SECTION 35, TOWNSHIP 2 SOUTH, RANGE 1 WEST, OF THE WILLAMETTE MERIDIAN, IN THE CITY OF TUALATIN, COUNTY OF WASHINGTON AND STATE OF OREGON; THENCE EAST 740 FEET TO A POINT; THENCE SOUTH 625 FEET TO THE TRUE POINT OF BEGINNING; THENCE NORTH 625 FEET TO A POINT; THENCE WEST 360 FEET TO A POINT; THENCE SOUTH 575 FEET TO A POINT; THENCE WEST TO A POINT IN THE CENTER OF SOUTHWEST BOONES FERRY ROAD (STATE HIGHWAY NO. 217); THENCE IN A SOUTHERLY DIRECTION TO THE NORTHWEST CORNER OF THAT CERTAIN TRACT OF LAND CONVEYED TO GEORGE H. ANDREWS BY BARGAIN AND SALE DEED, RECORDED APRIL 25, 1975, IN VOLUME 1020, PAGE 0383, RECORDS OF WASHINGTON COUNTY, OREGON; THENCE EAST ALONG THE NORTH LINE OF THE SAID ANDREWS TRACT TO THE POINT OF BEGINNING.

#### PARCEL IV:

A TRACT OF LAND IN THE SOUTHEAST ONE-QUARTER OF SECTION 35, TOWNSHIP 2 SOUTH, RANGE 1 WEST OF THE WILLAMETTE MERIDIAN, IN THE CITY OF TUALATIN, COUNTY OF WASHINGTON AND STATE OF OREGON, BEING MORE PARTICULARLY DESCRIBED AS FOLLOWS:

BEGINNING AT A POINT ON THE NORTH LINE OF THE SOUTHEAST ONE-QUARTER OF SECTION 35, TOWNSHIP 2 SOUTH, RANGE 1 WEST OF THE WILLAMETTE MERIDIAN, IN THE CITY OF TUALATIN, COUNTY OF WASHINGTON AND STATE OF OREGON, 294 FEET EAST OF AN IRON BAR MARKING THE CENTER OF SAID SECTION; THENCE EAST ALONG SAID NORTH LINE, 257 FEET TO A POINT; THENCE SOUTH PARALLEL TO THE WEST LINE OF THE SOUTHEAST ONE-QUARTER OF SAID SECTION 35, A DISTANCE OF 660 FEET TO A POINT; THENCE WEST PARALLEL TO THE NORTH LINE OF SAID SOUTHEAST ONE-QUARTER OF SECTION 35, A DISTANCE OF 257 FEET; THENCE NORTH PARALLEL TO THE WEST LINE OF SAID SOUTHEAST ONE-QUARTER 660 FEET TO THE POINT OF BEGINNING.

ALSO, THAT PORTION OF THOSE CERTAIN LANDS DESCRIBED OF RECORD IN <u>VOLUME 731, PAGE 0454</u>, LYING SOUTH OF, ALONG AND WITHIN 16-1/2 FEET OF THE SOUTH BOUNDARY OF THE TRACT ABOVE DESCRIBED.

#### EXCEPTING THEREFROM THE FOLLOWING:

A TRACT OF LAND IN THE SOUTHEAST ONE-QUARTER OF SECTION 35, TOWNSHIP 2 SOUTH, RANGE 1 WEST OF THE WILLAMETTE MERIDIAN, IN THE CITY OF TUALATIN, COUNTY OF WASHINGTON AND STATE OF OREGON, BEING MORE PARTICULARLY DESCRIBED AS FOLLOWS:

BEGINNING AT A 5/8 INCH ROD AND CAP ON THE CENTER LINE OF SECTION 35, TOWNSHIP 2 SOUTH, RANGE 1 WEST OF THE WILLAMETTE MERIDIAN, IN THE CITY OF TUALATIN, COUNTY OF

WASHINGTON AND STATE OF OREGON, SITUATED NORTH 89°41'41" EAST, 379.00 FEET FROM THE MONUMENT MARKING THE CENTER OF SAID SECTION 35; THENCE NORTH 89°41'41" EAST, 172.00 FEET TO A 5/8 INCH ROD AND CAP; THENCE SOUTH 0°05'16" EAST, 262.00 FEET PARALLEL WITH THE WEST LINE OF THE SOUTHEAST ONE-QUARTER OF SAID SECTION 35 TO A 5/8 INCH ROD AND CAP; THENCE SOUTH 89°41'41" WEST, 110.00 FEET TO A 5/8 INCH ROD AND CAP; THENCE NORTH 53°03'41" WEST, 77.67 FEET TO A 5/8 INCH ROD AND CAP; THENCE NORTH 0°05'16" WEST 215.00 FEET TO THE POINT OF BEGINNING.

ALSO EXCEPTING THEREFROM THAT CERTAIN PARCEL OF LAND DESCRIBED IN DEED TO WILLIAM GORDON MOORE RECORDED AUGUST 03, 1972 IN VOLUME 880, PAGE 0735, RECORDS OF WASHINGTON COUNTY, OREGON.

ALSO EXCEPTING THEREFROM THAT PORTION CONVEYED IN DEED OF DEDICATION, RECORDED MARCH 23, 2023 AS FEE NO. 2023 011722, WASHINGTON COUNTY, OREGON.

NOTE: This Legal Description was created prior to January 01, 2008.

Map No.: 2S135D000108 and 2S135D000106 Tax Account No.: R560226 and R560208

# EXHIBIT "B" (Vesting)

Norwood Horizon Holdings, LLC, a Delaware limited liability company as to Parcel 1 and Horizon Community Church, an Oregon nonprofit corporation as to Parcel 2

# EXHIBIT "C" (Liens and Encumbrances)

1. Taxes for the year 2023-2024

Tax Amount \$ 5,878.94

Unpaid Balance: \$ 5,878.94, plus interest and penalties, if any

Code No.: 088.15

Map & Tax Lot No.: 2S135D000108 Property ID No.: R560226

(Affects Parcel 1)

2. Taxes for the year 2023-2024

Tax Amount \$ 6,263.66

Unpaid Balance: \$ 6,263.66 , plus interest and penalties, if any

Code No.: 088.15

Map & Tax Lot No.: 2S135D000106 Property ID No.: R560208

(Affects Assessable portion of Parcel 2)

The following Exceptions Affects Parcel 1:

3. City liens, if any, of the City of Tualatin.

- 4. Statutory powers and assessments of Clean Water Services.
- 5. Deed of Trust and the terms and condition thereof.

Grantor/Trustor: Norwood Horizon Holdings LLC, a Delaware limited liability company

Grantee/Beneficiary: Hayman Holdings, LLC, an Oregon limited liability company

Trustee: First American Title Insurance Company

Amount: \$1,303,000.00
Recorded: October 10, 2023
Recording Information: Fee No. 2023 042147

The following Exceptions Affects Assessable portion of Parcel 2:

- Taxes, including the current fiscal year, not assessed because of RX: Owned by Religious Organization (ORS 307.140) Exemption. If the exempt status is terminated an additional tax may be levied. Account No. R560208. (Affects Assessable portion)
- 7. City liens, if any, of the City of Tualatin.
- 8. Statutory powers and assessments of Clean Water Services.

First American Title Insurance Company Public Record Report for New Subdivision or Land Partition Order No. 7019-4116833

9. Easement, including terms and provisions contained therein:

Recording Information: August 14, 1948 as Volume 288, Page 14

In Favor of: The Pacific Telephone and Telegraph Company, a California

corporation

For: pole line and anchor and incidental purposes

Affects: as described therein

10. Abutter's rights of ingress and egress to or from State Highway have been relinquished in the document recorded October 11, 1951 as Volume 325, Page 0577.

11. Restrictive Covenant to Waive Remonstrance, pertaining to Customarily (commonly) Accepted Farm

or Forestry Practices including the terms and provisions thereof

Recorded: July 07, 2003 as Fee No. 2003 110030

12. Easement, including terms and provisions contained therein:

Recording Information: July 09, 2003 as 2003 111268

In Favor of: Washington County, a political subdivision of the State of

Oregon

For: Right-of-Way and incidental purposes

Affects: as described therein

13. Restrictive Covenant to Waive Remonstrance, pertaining to Motor Vehicle Access including the terms

and provisions thereof

Recorded: July 09, 2003 as Fee No. 2003 111269

14. Deed of Trust and assignment of rents.

Grantor/Trustor: Horizon Community Church, an Oregon nonprofit corporation Grantee/Beneficiary: Church Extension Plan, an Oregon nonprofit corporation

Trustee: Ticor Title Insurance Company

Amount: \$10,271,041.00 Recorded: May 23, 2022

Recording Information: Fee No. <u>2022-034444</u>

**Note:** This Deed of Trust contains Line of Credit privileges. If the current balance owing on said obligation is to be paid in full in the forthcoming transaction, confirmation should be made that the beneficiary will issue a proper request for full reconveyance.

### **DEFINITIONS, CONDITIONS AND STIPULATIONS**

- 1. **Definitions.** The following terms have the stated meaning when used in this report:
  - (a) "Customer": The person or persons named or shown as the addressee of this report.
  - (b) "Effective Date": The effective date stated in this report.
  - (c) "Land": The land specifically described in this report and improvements affixed thereto which by law constitute real property.
  - (d) "Public Records": Those records which by the laws of the state of Oregon impart constructive notice of matters relating to the Land.

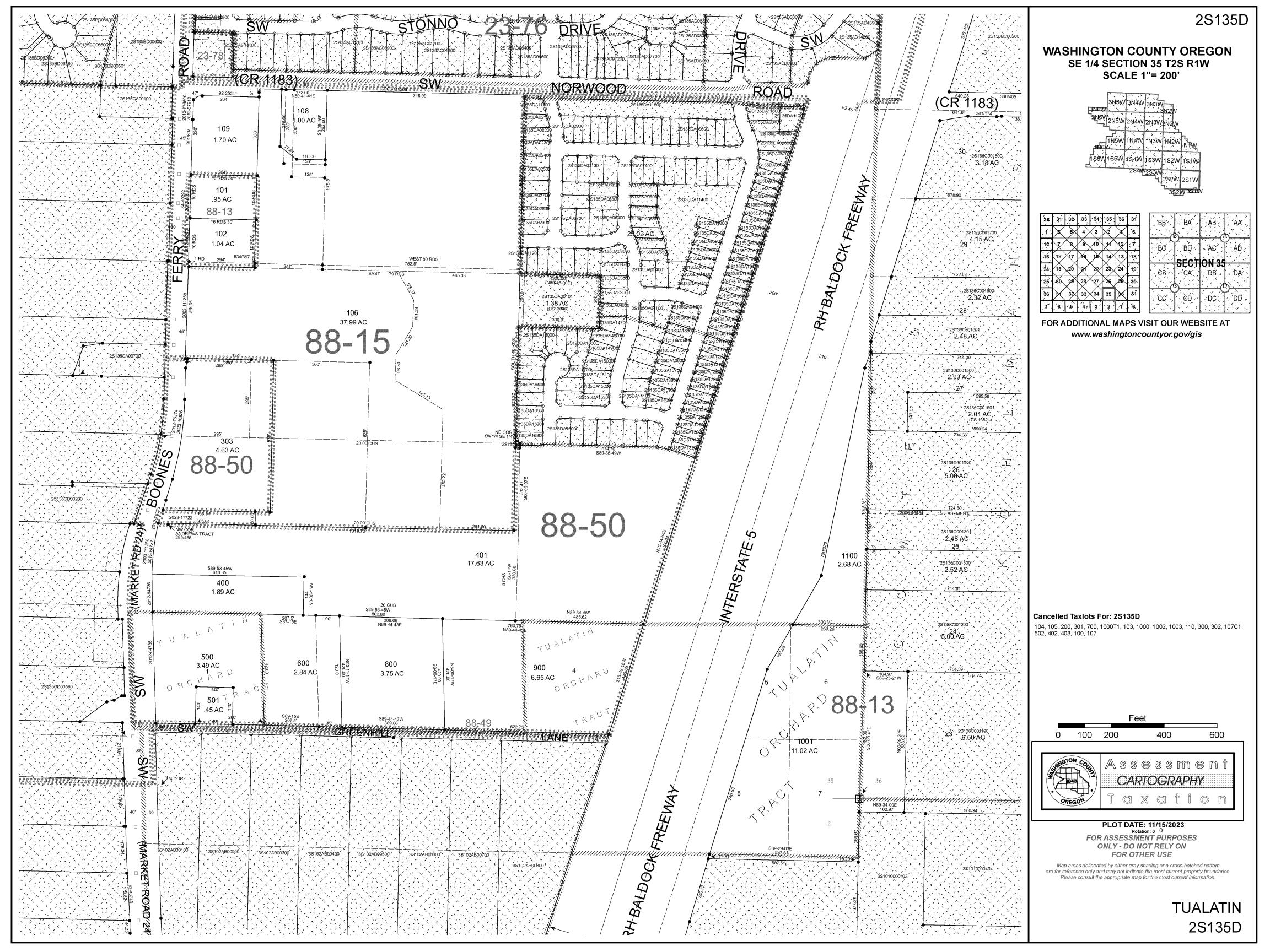
#### 2. Liability of the Company.

- (a) THIS REPORT IS NOT AN INSURED PRODUCT OR SERVICE OR A REPRESENTATION OF THE CONDITION OF TITLE TO REAL PROPERTY. IT IS NOT AN ABSTRACT, LEGAL OPINION, OPINION OF TITLE, TITLE INSURANCE COMMITMENT OR PRELIMINARY REPORT, OR ANY FORM OF TITLE INSURANCE OR GUARANTY. THIS REPORT IS ISSUED EXCLUSIVELY FOR THE BENEFIT OF THE APPLICANT THEREFOR, AND MAY NOT BE USED OR RELIED UPON BY ANY OTHER PERSON. THIS REPORT MAY NOT BE REPRODUCED IN ANY MANNER WITHOUT FIRST AMERICAN'S PRIOR WRITTEN CONSENT. FIRST AMERICAN DOES NOT REPRESENT OR WARRANT THAT THE INFORMATION HEREIN IS COMPLETE OR FREE FROM ERROR, AND THE INFORMATION HEREIN IS PROVIDED WITHOUT ANY WARRANTIES OF ANY KIND, AS-IS, AND WITH ALL FAULTS. AS A MATERIAL PART OF THE CONSIDERATION GIVEN IN EXCHANGE FOR THE ISSUANCE OF THIS REPORT, RECIPIENT AGREES THAT FIRST AMERICAN'S SOLE LIABILITY FOR ANY LOSS OR DAMAGE CAUSED BY AN ERROR OR OMISSION DUE TO INACCURATE INFORMATION OR NEGLIGENCE IN PREPARING THIS REPORT SHALL BE LIMITED TO THE FEE CHARGED FOR THE REPORT. RECIPIENT ACCEPTS THIS REPORT WITH THIS LIMITATION AND AGREES THAT FIRST AMERICAN WOULD NOT HAVE ISSUED THIS REPORT BUT FOR THE LIMITATION OF LIABILITY DESCRIBED ABOVE. FIRST AMERICAN MAKES NO REPRESENTATION OR WARRANTY AS TO THE LEGALITY OR PROPRIETY OF RECIPIENT'S USE OF THE INFORMATION HEREIN.
- (b) No costs (including, without limitation attorney fees and other expenses) of defense, or prosecution of any action, is afforded to the Customer.
- (c) In any event, the Company assumes no liability for loss or damage by reason of the following:
  - (1) Taxes or assessments which are not shown as existing liens by the records of any taxing authority that levies taxes or assessments on real property or by the Public Records.
  - (2) Any facts, rights, interests or claims which are not shown by the Public Records but which could be ascertained by an inspection of the land or by making inquiry of persons in possession thereof.
  - (3) Easements, liens or encumbrances, or claims thereof, which are not shown by the Public Records.
  - (4) Discrepancies, encroachments, shortage in area, conflicts in boundary lines or any other facts which a survey would disclose.
  - (5) (i) Unpatented mining claims; (ii) reservations or exceptions in patents or in Acts authorizing the issuance thereof, (iii) water rights or claims or title to water.
  - (6) Any right, title, interest, estate or easement in land beyond the lines of the area specifically described or referred to in this report, or in abutting streets, roads, avenues, alleys, lanes, ways or waterways.
  - (7) Any law, ordinance or governmental regulation (including but not limited to building and zoning laws, ordinances or regulations) restricting, regulating, prohibiting or relating to (i) the occupancy, use or enjoyment on the land; (ii) the character, dimensions or location of any improvement now or hereafter erected on the land; (iii) a separation in ownership or a change in the dimensions or area of the land or any parcel of which the land is or was a part; or (iv) environmental protection, or the effect of any violation of these laws, ordinances or governmental regulations, except to the extent that a notice of the enforcement thereof or a notice of a defect, lien or encumbrance resulting from a violation or alleged violation affecting the land has been recorded in the Public Records at the effective date hereof.
  - (8) Any governmental police power not excluded by 2(d)(7) above, except to the extent that notice of the exercise thereof or a notice of a defect, lien or encumbrance resulting from a violation or alleged violation affecting the land has been recorded in the Public Records at the effective date hereof.
  - (9) Defects, liens, encumbrances, adverse claims or other matters created, suffered, assumed, agreed to or actually known by the Customer.
- Charge. The charge for this report does not include supplemental reports, updates or other additional services of the Company.



### **Illegal Restrictive Covenants**

Please be advised that any provision contained in this document, or in a document that is attached, linked, or referenced in this document, that under applicable law illegally discriminates against a class of individuals based upon personal characteristics such as race, color, religion, sex, sexual orientation, gender identity, familial status, disability, national origin, or any other legally protected class, is illegal and unenforceable by law.





February 24, 2023

**Neighborhood Meeting Summary:** Horizon Community Church Sanctuary, Field, and Campus Improvements

Meeting Date: February 21, 2023

**Time:** 6:00 PM

**Location:** Horizon Community Church, 23370 SW Boones Ferry Road, Tualatin, OR 97062

The following serves as a summary of the Neighborhood Meeting process. On February 6, 2023, property owners within 1,000 feet and those within a subdivision within 1,000 feet of the proposed development site were sent notification of the planned Horizon Community Church improvements. This notification included the project location, project details, and the neighborhood meeting date, time, and location. The Byrom CIO and City staff were also emailed the meeting information. Signs with the neighborhood meeting information were also posted on the subject site on February 6, 2022.

On February 21, 2023, Glen Southerland from AKS Engineering & Forestry, LLC and Pastor Stan Russell from Horizon Community Church were the meeting presenters. Other members of the Applicant's project team also attended the meeting and were available to answer questions. The meeting began with Glen Southerland and Pastor Stan Russell providing introductory remarks. Glen Southerland then presented an overview of the Norwood Multi-family project, the site area, expected improvements, and the planned land use application. He then provided details on the City's review process and opportunities for public input.

Following the presentation, attendees were given the opportunity to ask questions. The following topics were discussed:

Question	Response			
What amount of parking would remain	The parking spaces shown as on the property to be			
with the church/school and how much	partitioned would go to the apartments project; however,			
would be going to the Norwood	a new parking lot would be constructed for the project west			
Apartments project?	of the proposed Sanctuary building.			
What amount of parking is needed for the	The project would provide enough parking for the			
project and would enough be provided for	sanctuary, as determined by the number of seats provided,			
concurrent events?	and the current parking needs for the site.			
What traffic can be expected from the	Since church services already occur in the existing school			
project?	building, they are unlikely to rise dramatically because of			
	the new facility or cause noticeable traffic congestion.			

Is a traffic signal being constructed at SW Norwood Road and SW Boones Ferry Road? If so, when?  Is a zone change needed for this project?	Currently, the City has no plans to build a traffic signal in that location. It is expected that the Norwood Apartments, if approved, would trigger the need for a traffic signal and would be expected to construct the needed improvements.  No, the property is zoned Institutional, and these are permitted uses in the zone.
What is the purpose of the Institutional zoning district and how does the neighboring apartment project affect the Horizon Church and School?	The Institutional zoning district in this location was designed because of the church and their plans for a sanctuary and school campus in this location. The master plan envisioned that the site would be used by parking, sports fields, and other buildings. The Horizon Church has reimagined the site based on their current and future needs and have determined that other portions of the campus being partitioned are no longer needed by the School.
Where would the baseball field be located in relation to the Sanctuary building?	The baseball field will be located southwest of the proposed Sanctuary, proposed parking lot and existing school building.
Will the field host congregational activities or have seating?	The field will not likely host church services, but will have a small amount of seating, likely provided by bleachers.
Will the field be available for community rental?	It is possible. The existing fields are currently being used by community groups and are open to use by neighbors when not previously reserved.
Will the baseball field feature a lighting and/or public address system?	A public address system is not planned at this time and field lighting will likely be submitted as part of a future application.
When will the land use application be submitted and when would construction begin?	The land use application could be submitted in March 2023. Construction is likely to begin in 2024.
What is the current growth of the church and school and what is the expected attendance in the near future?	The church sees about 1,100 people who regularly attend services, with up to 3,000 people who attend occasionally. The church plans to provide sufficient parking for each use planned. Horizon does not expect any additional buildings in the near future but would likely be in keeping with the master plan.

What is occurring with neighboring	Known details were given to members of the audience, with
projects?	Norwood Apartments questions directed to Lee Novak of
	Vista Residential Partners, who was in attendance and
	additional questions directed to the City.
What is the land use process, how do	The neighborhood meeting is part of the process. The
members of the public submit testimony,	Church will submit a land use application, at which time,
and who is the decision maker?	staff will review it and upon deeming it complete, a notice
	will be distributed all property owners within 1,000 feet of
	the project. The notice would instruct the public how to
	submit testimony and to whom at the City. The decision
	would be made by City staff with the option to appeal the
	decision to the City Council.

The meeting concluded at approximately 7:05 pm.

Sincerely,


AKS ENGINEERING & FORESTRY, LLC

Glen Southerland, AICP

12965 SW Herman Road, Suite 100 | Tualatin, OR 97062

P: 503.563.6151 | www.aks-eng.com | SoutherlandG@aks-eng.com

## Horizon Community Church Architectural Review



Neighborhood Meeting February 21, 2023



### Introductions

### **Applicant**

- » Horizon Community Church
  - » Pastor Stan Russell

### Land Use Planning and Civil Engineering

- » AKS Engineering & Forestry, LLC
  - » Glen Southerland, AICP
  - » Chris Knight, PE

### **Architect**

- » David Bissett Architect, PC
  - » David Bissett, AIA







### **Horizon Community Church**

Horizon Community Church has served the Tualatin community for 48 years.

- » Horizon Christian School opened in 1980
  - » Serves hundreds of families 735 students in daycare & accredited K-12 school
  - » Two sports fields available to the community hosting football, lacrosse, soccer, little league baseball
  - » Over 200 people from the community employed annually
- » Charitable giving and community events
  - » Shoes, food, school supply drives providing thousands of pounds of food throughout the year
  - » Events for the community & children benefitting local families and organizations
- » Community use of property

### Need for New Facilities

- » New sanctuary building will allow the church to move out of the school gymnasium
  - » Dedicated space
  - » Currently multiple space conversions a day needed
  - » Stage for assemblies and other school programs
- » Part of a Campus Master Plan
  - » Sanctuary was envisioned over 20 years ago
  - » Sanctuary, school, sports fields

### Location

- » North of existing church/school building
- » Neighboring Uses:
  - Residential neighborhood (RML) north of SW Norwood Road
  - Autumn Sunrise Subdivision (RML)
  - High Density Residential (RH) site
  - Unincorporated Low density residential (RL) to the west
  - Water reservoirs
  - Potential future 14-acre park



## Existing

- » Horizon School and church
- » Parking areas
- » Access driveways
- » Sports fields
- » Maintenance/equipment buildings

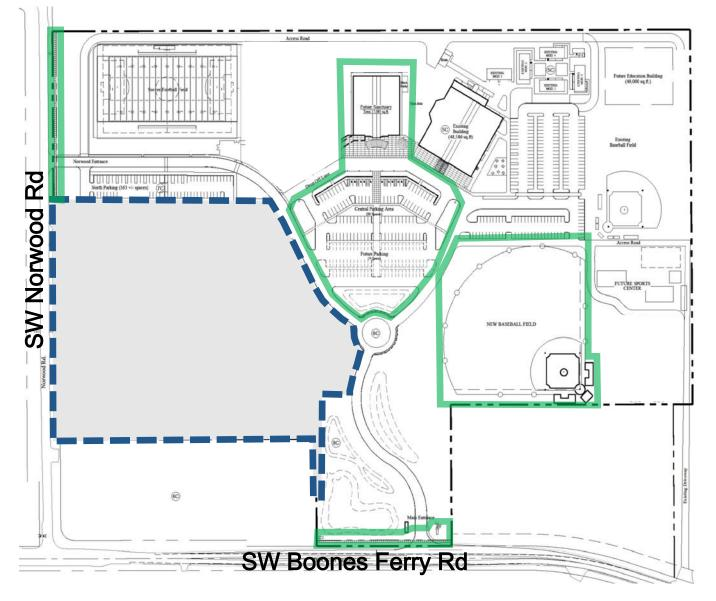




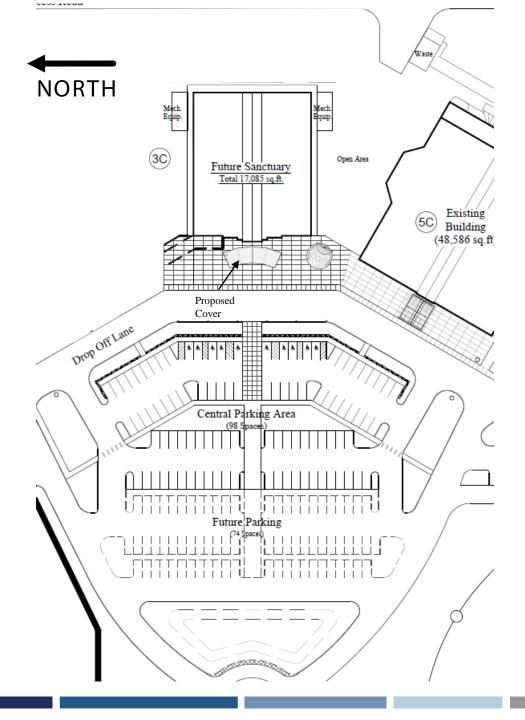
## **Proposed Project**

- » New sanctuary building
  - » Sanctuary
  - » Lobby seating areas
- » Expansion of parking areas
  - » Landscaping
  - » Pedestrian walkways
- » Street frontage improvements
  - » Right-of-way dedications
  - » 12' multi-use paths
- » Baseball field

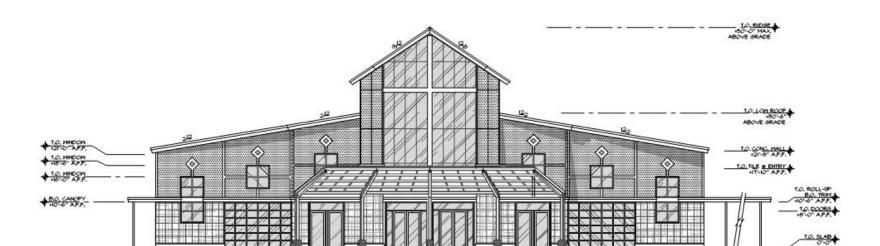




### Site Plan








FRONT ELEVATION RENDERED W/ CANOPY

## **Project Renderings**



## **Project Renderings**



### The Process

» Type II Architectural Review:



## Welcome to Our New Neighbors

Lennar Autumn Sunrise <u>www.lennar.com/</u>

CPAH Plambeck Gardens <u>www.cpahoregon.org/pipeline/</u>

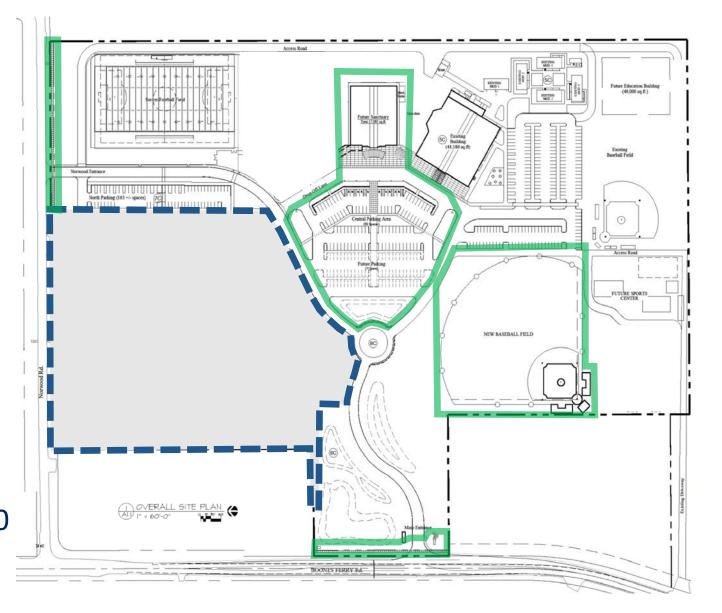
Vista Norwood Apartments <u>www.norwoodtualatin.com</u>

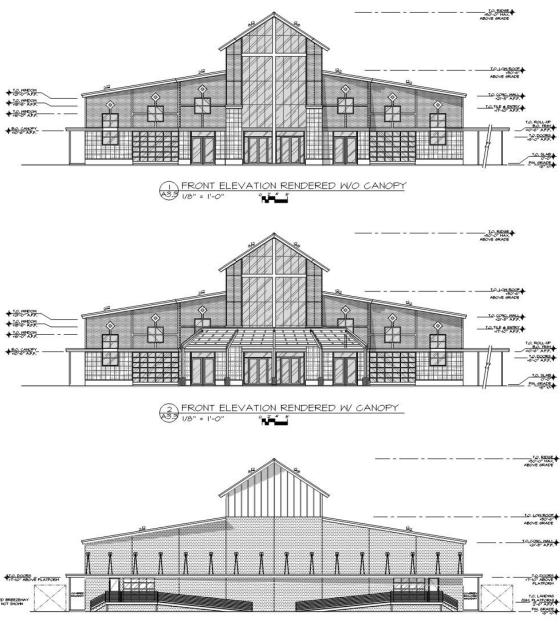
"Growing the Tualatin Community."

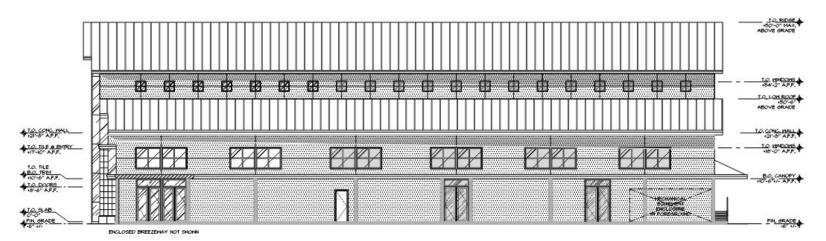
## Questions?

### Glen Southerland, AICP

AKS Engineering & Forestry, LLC 12965 SW Herman Road, Suite 100 Tualatin, OR 97062 (503) 563-6151











0 2 4 8



12965 SW Herman Road, Suite 100, Tualatin, OR 97062

P: (503) 563-6151 F: (503) 563-6152

**ENGINEERING & FORESTRY** 

OFFICES IN: TUALATIN, OR - VANCOUVER, WA - KEIZER, OR - BEND, OR

Horizon Community Church Sanctuary & Field Improvements Horizon Community Church Neighborhood Meeting

6:00 p.m. February 21, 2023

Room 211

23370 SW Boones Ferry Road

Tualatin, OR 97062

Printed Name	Full Mailing Address	Email Address	Phone #
	y		
Kelsecia	23/205 SW HORRES	Minnel 72 e	613-502-5791
-) t	22598 SW 874PC	0	
Kose loler	Tualatin OR	rose. tola ogmail	503-475-5643
R, HHever	22/765WVermillion heyer 44/42comest, 503-854-3930	heyer 44143 concest.	503-854-3930
		d .	



12965 SW Herman Road, Suite 100, Tualatin, OR 97062

P: (503) 563-6151 F: (503) 563-6152

**ENGINEERING & FORESTRY** 

OFFICES IN: TUALATIN, OR - VANCOUVER, WA - KEIZER, OR - BEND, OR

Horizon Community Church Sanctuary & Field Improvements Horizon Community Church Neighborhood Meeting

6:00 p.m. February 21, 2023

> 23370 SW Boones Ferry Road Room 211

Tualatin, OR 97062

Printed Name	Full Mailing Address	Email Address	Phone #
Patrick Martin	Patrick Martin Thaters DR 97062 Martin whitiers 3 Cymailson M	Martin whithicrs3 Egmailed	541-250-1765
to the	LAKE OWER OR	AN ALLOW POWERUNG	
	4		



12965 SW Herman Road, Suite 100, Tualatin, OR 97062

P: (503) 563-6151 F: (503) 563-6152

**ENGINEERING & FORESTRY** 

OFFICES IN: TUALATIN, OR - VANCOUVER, WA - KEIZER, OR - BEND, OR

Horizon Community Church Sanctuary & Field Improvements Horizon Community Church Neighborhood Meeting

Room 211

23370 SW Boones Ferry Road

Tualatin, OR 97062

6:00 p.m.

February 21, 2023

Milie Welborn  Lac Word  Cac Word  Sepac Liceny	Full Mailing Address  Full Mailing Address  A2885 SW VEYMI VION Dr Vandy JWO JUNO.COM  TURKET'N SE GABEL  LONG WASTERS  LONG WASTERS  LONG WASTERS  Email Address  Email Address	mail Address  Franky jus juno.com  Me wister? we  Com  Com  Com  Com  Com  Com  Com  Co	Phone #  503 885 96 33  Clandline)  503-4(18-049  503-484-77149
lee March		ne vistarque	1249-897-10K
pan Copp	227705W892/PL Tualapis	dans coloba line	
Separ Lucy	23677 SW BOONS	Of Lucia Compac.	5236833850
NO VIN PERE		DEIEZ PEMOLENA	NOUDIN NOS ON SON 2011 - 1346



12965 SW Herman Road, Suite 100, Tualatin, OR 97062

P: (503) 563-6151 F: (503) 563-6152

OFFICES IN: TUALATIN, OR - VANCOUVER, WA - KEIZER, OR - BEND, OR

Horizon Community Church Sanctuary & Field Improvements Horizon Community Church Neighborhood Meeting

February 21, 2023

6:00 p.m.

**Room 211** 

23370 SW Boones Ferry Road

Tualatin, OR 97062

Printed Name	Full Mailing Address Email Address	Email Address	Phone #
			731
LNANKS HIARSRY	Marks triaties 2455 S.W. Lowall, two glassers agmail. 503-691-1949	two glacsors agmail. L	M 2-691-1949
JOHN LUCIEU	27671 SW Boones Fry SWLUCI & SWGEL. Cam 503-692-9189 0	SWLUCI OS MGEL. Com	0 1816 - 289 - 205
Lindstennedy	22735 SW 87thp1	like94fun@Concestrot 603-307-7581	603307-758/
And Sepp	9150 Sw Stone Dr Twalsten DR 97062	) (sepponomail.com	(seppohotmail.com 503/729-5102
9			



P: (503) 563-6151 F: (503) 563-6152 12965 SW Herman Road, Suite 100, Tualatin, OR 97062

**ENGINEERING & FORESTRY** 

OFFICES IN: TUALATIN, OR - VANCOUVER, WA - KEIZER, OR - BEND, OR

Horizon Community Church Sanctuary & Field Improvements Horizon Community Church Neighborhood Meeting

Room 211

February 21, 2023 23370 SW Boones Ferry Road

6:00 p.m.

## PLEASE PRINT CLEARLY

Tualatin, OR 97062

	Holly Stuart	MIKE ECKALD	Carmy Eckard	OhrisWest	TAVID RISSET	hue	Larry CARBOUL	Printed Name F	
	9235 Sw Iam Dr hollyfarm Ose amailian	11 (1	22488 SWFIMA Ave.		THV12 JSSET 1040 SON BARGE THURSOLDEN 503.	10330 Sw Sereng way	18 box 2690 Roberter 97062 records be Nehryon County, don't	Full Mailing Address	FLEASE FAINT CLEANET
9	hollyfarm Ose gmail.	Mike. Ecknes 22@ bymancon	continuectional compail com	christopher; west @	THUD ROTHING	tyclorohue what reilicon 925 786 7802		Email Address	A) CLEANE
	503-473-6889	n 523-793-176/	503·841-3as7		1503-342-4485-	108 + 98 + 512	523-783-6600	Phone #	



12965 SW Herman Road, Suite 100, Tualatin, OR 97062 P: (503) 563-6151 F: (503) 563-6152

ENGINEERING & FORESTRY

OFFICES IN: TUALATIN, OR - VANCOUVER, WA - KEIZER, OR - BEND, OR

Horizon Community Church Sanctuary & Field Improvements Horizon Community Church Neighborhood Meeting

February 21, 2023 6:00 p.m.

> Room 211 23370 SW Boones Ferry Road

Tualatin, OR 97062

Printed Name	Full Mailing Address	Email Address	Phone #
Flan Aussell	102-16 SIJ MAGNIG LOOP, SCHURCL SON WOUNDY, 503-301-8414	Dellovizoncommundy. Church	503-307-8414
Dan Hoover	8993 Stone Dr.	danhooverlil@Yaho	
Joy Anderson	Sherwood, 07297140 jourderson@horizon	Janderson Drawing on	203-858-4090
Sheric Ostrowski	9370 SW Stone De Tualatúr	Shevic chaneye yohov.com	502-911-9808
Randy Welborn	22885 Shu Vermillion Dr randyju @juno.com	randyju @juno. com	503-885-9633
Maria Lathorp	9265SW DOWN DR Thalatin	Marial athrope hotmail.com	5978 - 508 205
Terri Martin	8986 SW Stono Dr. Tualatin, 97062	terrimantin 530 gmail.com	541.250,1749

### **AFFIDAVIT OF MAILING NOTICE**

STATE OF OREGON

) SS COUNTY OF WASHINGTON )	
That on the day of being first duly swo "A" (Mailing Area List), attached hereto and by this refere Neighborhood/Developer Meeting marked Exhibit "B," attached, by mailing to them a true and correct copy of the origin on said Exhibit "A" are their regular addresses as determine County and/or Clackamas County Departments of Assessme were placed in the United States Mail with postage fully prep	, I will serve upon the persons shown on Exhibit nce incorporated herein, a copy of the Notice of ached hereto and by this reference incorporated hal hereof. I further certify that the addresses showned from the books and records of the Washington and Taxation Tax Rolls, and that said envelopes
Sta	signature
// //	of Evornary, 2023.  The same of the same o
RE:	·

### **CERTIFICATION OF SIGN POSTING**



### NEIGHBORHOOD / DEVELOPER MEETING

2/21/2023 6:00 p.m. 23370 SW Boones Ferry Road 503-563-6151

In addition to the requirements of TDC 32.150, the 18" x 24" sign must display the meeting date, time, and address as well as a contact phone number. The block around the word "NOTICE" must remain **orange** composed of the **RGB color values Red 254, Green 127, and Blue 0**. A PowerPoint template of this sign is available at: <a href="https://www.tualatinoregon.gov/planning/land-use-application-sign-templates.">https://www.tualatinoregon.gov/planning/land-use-application-sign-templates.</a>

Applicant's Consultant As the applicant for the Horizon Community Church	_ project, I hereby
certify that on this day, $\frac{02}{06}/2023$ sign(s) was/were posted on the subject property in	in accordance with
the requirements of the Tualatin Development Code and the Community Development Division.	
Applicant's Consultant Applicant's Name: Wichal OBrien	_
Applicant's Consultant Applicant's Signature:	_
Date: 02/07/2023	<u>)                                    </u>

#### **Glen Southerland**

**From:** Glen Southerland

Sent: Thursday, February 9, 2023 8:58 AM

**To:** byromcio@gmail.com

Cc: Erin Engman; Madeleine Nelson; planning@tualatin.gov; Stacey Morrill

**Subject:** Horizon Community Church Neighborhood Meeting

**Attachments:** 9349 20230206 Nhood Mtg Letter.pdf

**Expires:** Monday, February 13, 2023 12:00 AM

**Categories:** Filed by Newforma

Hello Byrom CIO Representatives,

I am pleased to invite you to participate in a Neighborhood/Developer meeting on **February 21, 2023 at 6:00 pm at the Horizon Community Church, 23370 SW Boones Ferry Road,** to discuss planned land use applications at the Horizon church and school site. The meeting provides an opportunity for us to discuss the planned applications with surrounding property owners and the Byrom CIO before the application is submitted to the City.

Attached is the letter that was mailed out to the neighborhood with more information. Feel free to contact me if you are unable to attend the meeting or if you have any specific questions about the project and process.

Sincerely,

Glen Southerland, AICP



#### AKS ENGINEERING & FORESTRY, LLC

12965 SW Herman Road, Suite 100 | Tualatin, OR 97062 P: 503.563.6151 Ext. 166 | <a href="mailto:www.aks-eng.com">www.aks-eng.com</a> | <a href="mailto:southerlandg@aks-eng.com">southerlandg@aks-eng.com</a> Offices in: Bend, OR | Keizer, OR | Tualatin, OR | Vancouver, WA

NOTICE: This communication may contain privileged or other confidential information. If you have received it in error, please advise the sender by reply e-mail and immediately delete the message and any attachments without copying or disclosing the contents. AKS Engineering and Forestry shall not be liable for any changes made to the electronic data transferred. Distribution of electronic data to others is prohibited without the express written consent of AKS Engineering and Forestry.



**RE:** Neighborhood Review Meeting

**Horizon Community Church Architectural Review** 

#### Dear Property Owner/Neighbor:

AKS Engineering & Forestry, LLC, is holding a neighborhood meeting regarding the Horizon Christian School property (Tax Lot 106 of Washington County Assessor's Map 2S1135D) that is zoned Institutional (IN). A map of the location and preliminary site plan are shown on the back of this letter. The project involves an architectural review for a new sanctuary building north of the existing school as well as new baseball field and training areas to replace an existing facility to be removed. The new building would serve existing uses on the site.

The purpose of this meeting is to provide a forum for surrounding property owners/residents to review and discuss the project before applications are submitted to the City. This meeting will give you the opportunity to share any special information about the property involved. We will attempt to answer questions that may be relevant to meeting development standards consistent with the City of Tualatin Development Code. This neighborhood meeting is scheduled for:

### February 21<sup>st</sup>, at 6:00 p.m. Horizon Community Church – 23370 SW Boones Ferry Road, Tualatin, OR 97062

Please note that this meeting will be an informational meeting on preliminary plans. These plans may be altered prior to submittal of applications to the City. Depending upon the type of land use action required, you may receive official notice from the City of Tualatin requesting that you participate with written comments and/or you may have the opportunity to attend a public hearing.

I look forward to discussing this project with you. If you have questions but will be unable to attend, please feel free to contact me at 503-563-6151 or by email at southerlandg@aks-eng.com.

Sincerely,

AKS ENGINEERING & FORESTRY, LLC

Glen Southerland, AICP

12965 SW Herman Road, Suite 100

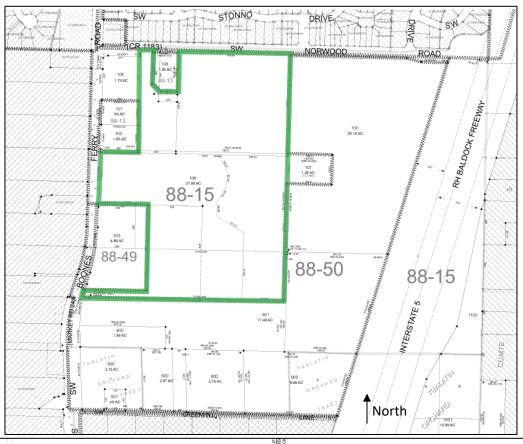
Tualatin, OR 97062

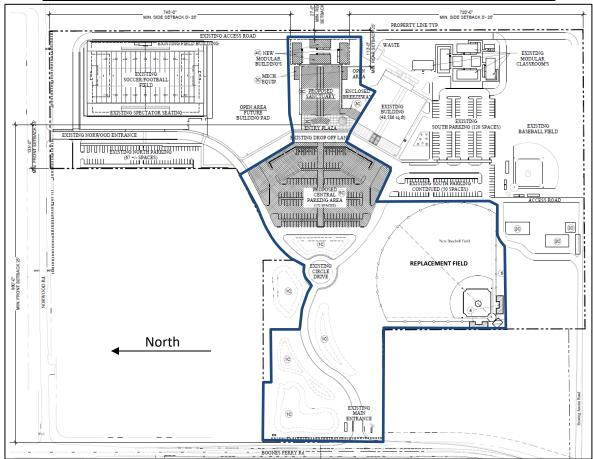
(503) 563-6151 | southerlandg@aks-eng.com

Enclosure: Vicinity Map

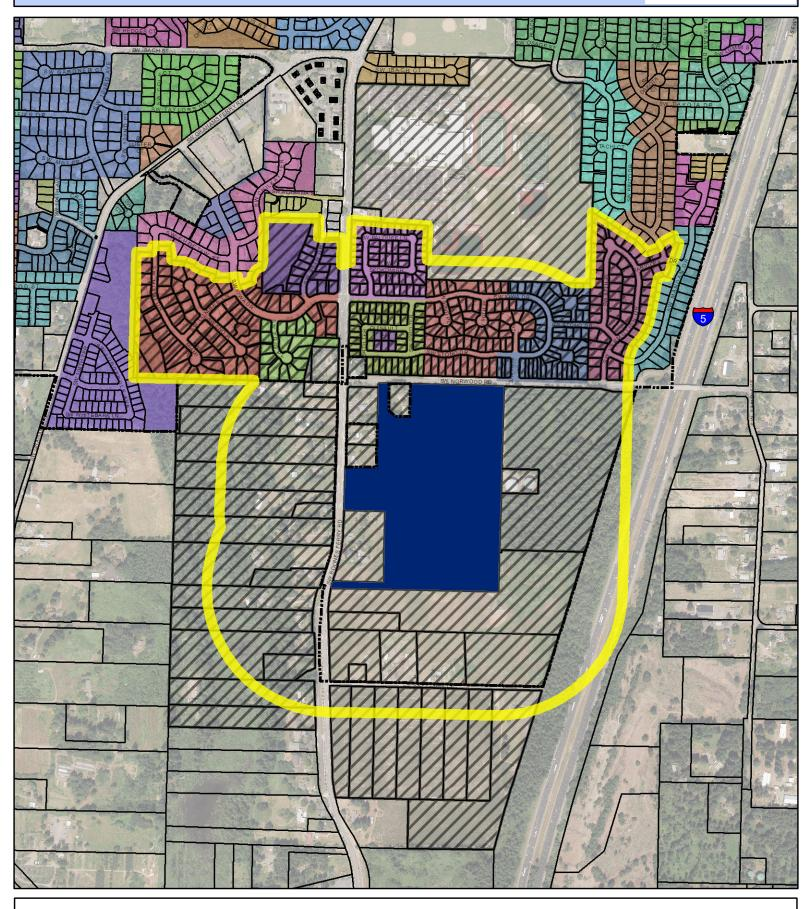
cc: <u>planning@tualatin.gov</u>, City of Tualatin Community Development Department

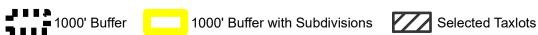
Tualatin Citizen Involvement Organizations (CIOs) by email















TLID	OWNER1	OWNERADDR	OWNERCITY	OWNERSTATE	OWNERZIP
2S135CD00300 AGHAZA	DEH-SANAEI MEHDI & ASIAEE NAHID	23745 SW BOONES FERRY RD	TUALATIN	OR	97062
2S135AD03900 AGORIO	DIANA	22790 SW 87TH PL	TUALATIN	OR	97062
2S135AD10600 ALLARD	JOHN A & ALLARD KELCIE L	8885 SW IOWA DR	TUALATIN	OR	97062
2S135AC01600 ALLISON	VICKI R	8994 SW STONO DR	TUALATIN	OR	97062
2S135CD00100 ALVSTAD	RANDALL & ALVSTAD KAREN	23515 SW BOONES FERRY RD	TUALATIN	OR	97062
2S135AC03200 ANDERS	ON SCOTT A & ANDERSON ANDREA N	22825 SW 92ND PL	TUALATIN	OR	97062
2S135AC08100 ANDERS	ON RICHARD J JR	22630 SW 93RD TER	TUALATIN	OR	97062
2S135AD09300 ANTHIMI	ADES GEORGE T & ANTHIMIADES STEPHANIE J	8735 SW STONO DR	TUALATIN	OR	97062
2S135BD04000 APLIN AL	AN WHITNEY & APLIN PATRICIA ANN	22940 SW ENO PL	TUALATIN	OR	97062
2S135AC10900 ARCHUL	ETA JOHN L & ARCHULETA ELISHA J	9385 SW SKOKOMISH LN	TUALATIN	OR	97062
2S135AC07700 ARCIGA	MARCO A & ARCIGA VIRGINIA L	22550 SW 93RD TER	TUALATIN	OR	97062
2S135AC07800 ATKINS [	DANIEL J & ATKINS DAWNITA G	22570 SW 93RD TER	TUALATIN	OR	97062
2S135AD11000 AUGEE J	OEL L & AUGEE HEIDI M S	8905 SW IOWA DR	TUALATIN	OR	97062
2S135AD08000 AUST JO	SEPHINE A	8846 SW STONO DR	TUALATIN	OR	97062
2S135AC09400 AUSTIN N	/IICHAEL P & AUSTIN ALLISON M	9325 SW IOWA DR	TUALATIN	OR	97062
2S135AD05500 BABCOC	K GAYLON	8680 SW STONO DR	TUALATIN	OR	97062
2S135AD09900 BACA GF	EGORY R & BACA ELIZABETH R	16869 SW 65TH AVE #387	LAKE OSWEGO	OR	97035
2S135AD12100 BAILEY J	ILL	3657 SE ROANOKE CT	HILLSBORO	OR	97123
2S135BC01900 BALLARD	FAMILY TRUST	22925 SW MIAMI PL	TUALATIN	OR	97062
2S135CA00200 BARRY C	HRISTOPHER & BARRY ERIN	23065 SW BOONES FERRY RD	TUALATIN	OR	97062
2S135BD09900 BATES-B	LANCO FAMILY TRUST	22648 SW 96TH DR	TUALATIN	OR	97062
2S135AD00400 BAVARO	EMILY EVELYN & BAVARO JOSHUA	22940 SW VERMILLION DR	TUALATIN	OR	97062
2S135CA00500 BAZANT	CHRISTINE LEE & BAZANT JOHN JOSEPH	36449 HWY 34	LEBANON	OR	97355
2S135AD01900 BEAR AL	ISA ANN TRUST	8525 SW MARICOPA DR	TUALATIN	OR	97062
2S135AC13000 BECKER	SUSAN	9405 SW QUINAULT LN	TUALATIN	OR	97062
2S135AD00700 BECKEN	LLC	2785 ARBOR DR	WEST LINN	OR	97068
2S135AD07000 BECKSTE	EAD BRIAN A & BECKSTEAD ZERELDA G	8886 SW STONO DR	TUALATIN	OR	97062
2S135BD02600 BEDDES	CRISTINA & BEDDES AARON	22765 SW ENO PL	TUALATIN	OR	97062
2S135AD12400 BEEBE B	RENT E & BEEBE SANDRA L	8895 SW STONO DR	TUALATIN	OR	97062
2S135AD04000 BEIKMAN	I STEPHEN & BEIKMAN MONIQUE	22760 SW 87TH PL	TUALATIN	OR	97062
2S135AD01400 BELL JAN	MES M & BELL EVA J	22710 SW VERMILLION DR	TUALATIN	OR	97062
2S135AD11400 BELL RE	/ TRUST	8930 SW IOWA DR	TUALATIN	OR	97062
2S135AD01300 BENNET	ΓJASON M & MCALEER MARGUERITE T	22730 SW VERMILLION DR	TUALATIN	OR	97062
2S135AC15200 BERGEE	CYNTHIA T & BERGE WILLIAM C	16997 SW TEMPEST WAY	KING CITY	OR	97224
2S135AC01500 BLACK JI	ENNIFER O & BLACK DAVID O JR	9040 SW STONO DR	TUALATIN	OR	97062
2S135CA00400 BOCCI JA	AMES A & BOCCI JULIA A	23205 SW BOONES FERRY RD	TUALATIN	OR	97062
2S135AD03400 BOELL D	ONALD B & BOELL PATRICIA J	22675 SW 87TH	TUALATIN	OR	97062
2S135BD10600 BOHMAN	FAMILY TRUST	22567 SW 96TH DR	TUALATIN	OR	97062
2S135AC16500 BOSKET	JOHN A & JULIE L BOSKET LIV TRUST	9355 SW STONO DR	TUALATIN	OR	97062
2S135AC10000 BOX MIC	HAEL L & BOX KATIE M	9370 SW PALOUSE LN	TUALATIN	OR	97062
2S135AC15000 BRECK K	OLTE TRISTON & BEATTIE DANIELLE NICOLE	9290 SW STONO DR	TUALATIN	OR	97062
2S135AD14300 BRENES	VALERIE & BRENES GERARDO MANUEL	22830 SW 89TH PL	TUALATIN	OR	97062
2S135BD10500 BROADH	URST CURTIS	22543 SW 96TH DR	TUALATIN	OR	97062
2S135BD11200 BROWN	KATHERINE MARIE & BROWN CHRISTOPHER DAVID	22683 SW 96TH DR	TUALATIN	OR	97062
2S135BD00500 BUCKALE	EW LIVING TRUST	22943 SW BOONES FERRY RD	TUALATIN	OR	97062
2S135AC14900 BUHAY J	ASON & BUHAY MICHELLE	9300 SW STONO DR	TUALATIN	OR	97062
	EXANDER & BUICH CORRINE	22985 SW MIAMI PL	TUALATIN	OR	97062
2S135AC03700 BUNCE N	IICHAEL R REVOC LIV TRUST & BUNCE DEBORAH J REVOC LIV TRUST	9150 SW IOWA DR	TUALATIN	OR	97062
	EL LARRY & BURCHFIEL DEBORAH	8858 SW STONO DR	TUALATIN	OR	97062
	TT KENNETH T & JOY A JOINT LIV TRUST	9700 SW IOWA DR	TUALATIN	OR	97062
	ANIEL D & KRILL DEANN R	9345 SW QUINAULT LN	TUALATIN	OR	97062
2S135AC14700 CAIS CAI		9340 SW STONO DR	TUALATIN	OR	97062
	ON CAMIE M & CALDERON DANIEL	22735 SW 92ND PL	TUALATIN	OR	97062
	MICHAEL & CALKINS DIANE	8890 SW STONO DR	TUALATIN	OR	97062
2S135AD06900 CALKINS	MICHAEL & CALKINS DIANE AL PEDRO & CARBAJAL REGINA	8890 SW STONO DR 8925 SW IOWA DR	TUALATIN TUALATIN	OR OR	97062 97062

2S135AC12400 CARNS STEVEN C	9335 SW QUINAULT LN	TUALATIN	OR	97062
2S135BD10000 CHAFF HEIDI L	22626 SW 96TH DR	TUALATIN	OR	97062
2S135AC05100 CHAMBERLAND MATHEW & CHAMBERLAND JAMES W	8975 SW IOWA DR	TUALATIN	OR	97062
3S102AB00100 CHAMBERLAIN JOHN & CHAMBERLAIN DEBRA	9000 SW GREENHILL LN	TUALATIN	OR	97062
3S102AB00200 CHAMBERLAIN JOHN & CHAMBERLAIN DEBRA	9000 SW GREENHILL LN	TUALATIN	OR	97062
3S102AB00300 CHAMBERLAIN JOHN & CHAMBERLAIN DEBRA	9000 SW GREENHILL LN	TUALATIN	OR	97062
3S102AB00400 CHAMBERLAIN JOHN & CHAMBERLAIN DEBRA	9000 SW GREENHILL LN	TUALATIN	OR	97062
3S102AB00500 CHAMBERLAIN JOHN & CHAMBERLAIN DEBRA	9000 SW GREENHILL LN	TUALATIN	OR	97062
3S102AB00600 CHAMBERLAIN JOHN & CHAMBERLAIN DEBRA	9000 SW GREENHILL LN	TUALATIN	OR	97062
3S102AB00700 CHAMBERLAIN JOHN & CHAMBERLAIN DEBRA	9000 SW GREENHILL LN	TUALATIN	OR	97062
3S102AB00800 CHAMBERLAIN JOHN & CHAMBERLAIN DEBRA	9000 SW GREENHILL LN	TUALATIN	OR	97062
2S135AD11700 CHAMPAGNE PATRICK & ROY CELINE	8880 SW IOWA DR	TUALATIN	OR	97062
2S135BD06700 CHAMSEDDINE WAEL M & CHAMSEDDINE BECKY A	22900 SW ERIO PL	TUALATIN	OR	97062
2S135AC14800 CHAN JOSEPH L	23156 BLAND CIR	WEST LINN	OR	97068
2S135AD01000 CHAN CHEUK YEE CHAN REVOC LIV TRUST	22800 SE VERMILION DR	TUALATIN	OR	97062
2S135AC08700 CHAPEK CARRIEANN & CHAPEK CALEB	9360 SW SKOKOMISH LN	TUALATIN	OR	97062
2S135AD10100 CHASE HARRY M & CHASE CATHY LEE	8799 SW STONO DR	TUALATIN	OR	97062
2S135BD04700 CHENG SIMON K REV TRUST	9860 SW LUMBEE LN	TUALATIN	OR	97062
2S135AD05000 CHILDS ROBERT M & CHILDS MARY J	22705 SW VERMILLION DR	TUALATIN	OR	97062
2S135AD06500 CHRISTENSEN STANFORD DEE & CAROL MAE REV INTERVIVOS TRUST	8980 SW STONO DR	TUALATIN	OR	97062
2S135AC07500 CLARK ROY H	9295 SW PALOUSE LN	TUALATIN	OR	97062
2S135AD14500 COBB DANIEL Z & COBB ROSA	22770 SW 89TH PL	TUALATIN	OR	97062
2S135AC12100 COKELEY HEATHER & COKELEY KEITH	9320 SW IOWA DR	TUALATIN	OR	97062
2S135BD04900 COLE STEVEN W & ROBERTS ANDREA M	22850 SW ENO PL	TUALATIN	OR	97062
2S135D000303 COMMUNITY PARTNERS FOR AFFORDABLE HOUSING	PO BOX 23206	TIGARD	OR	97281
2S135BD06800 COMPTON MARC A & COMPTON JODY L	22151 SW ANTIOCH DOWNS CT	TUALATIN	OR	97062
2S135AD02800 CONFER ANDREW B	22575 SW 87TH PL	TUALATIN	OR	97062
2S135AC11700 COOPER JULIE ANN LIV TRUST	9390 SW IOWA DR	TUALATIN	OR	97062
2S135BC01800 CORRY FAMILY TRUST	22905 SW MIAMI DR	TUALATIN	OR	97062
2S135BD09700 CRAWFORD JASON S	9563 SW IOWA DR	TUALATIN	OR	97062
2S135AC11800 CRISP TONI K	9380 SW IOWA DR	TUALATIN	OR	97062
2S135AC07400 CRONKRITE ERIK	9315 SW PALOUSE LN	TUALATIN	OR	97062
2S135AC08400 CRUZ ALEJANDRO FRANCISCO	9270 SW SKOKOMISH LN	TUALATIN	OR	97062
2S135AD10400 CURTHOYS CAROL ANN REV LIV TRUST	8879 SW IOWA DR	TUALATIN	OR	97062
2S135AC13400 DARLING LANCE F	22865 SW 94TH TER	TUALATIN	OR	97062
2S135AC01100 DAVIS JASON WAYNE	9180 SW STONO DR	TUALATIN	OR	97062
2S135AC10500 DEARDORFF CRAIG S & DEARDORFF ALBERTA	22595 SW 93RD TER	TUALATIN	OR	97062
2S135AD03700 DERIENZO NICHOLAS C & DERIENZO COURTNEY LEIGH	22755 SW 87TH PL	TUALATIN	OR	97062
2S135BD06200 DICKMAN SCOTT D & CHEN WEIWEN	22955 SW ERIO PL	TUALATIN	OR	97062
2S135BD07000 DIETRICH ROBERT & DIETRICH SUSAN	9650 SW IOWA DR	TUALATIN	OR	97062
2S135AD14700 DITTMAN ADAM H & DITTMAN ELIZABETH A C	22785 SW 89TH PL	TUALATIN	OR	97062
2S135AC11000 DOSS ANDREA & DOSS BRANDON	22580 SW 94TH TER	TUALATIN	OR	97062
2S135AC16100 DOW PETER J REV TRUST & SHERFY JENNIFER L REV TRUST	9360 SW QUINAULT LN	TUALATIN	OR	97062
2S135BC02000 DOWNES ADRIAN & DOWNES CATHERINE	22945 SW MIAMI PL	TUALATIN	OR	97062
2S135BD01600 DUFFY RONALD E TRUST	9795 SW IOWA DR	TUALATIN	OR	97062
2S135AC09800 DUNN PATRICK P & DUNN CLARA I RUSINQUE	9380 SW PALOUSE LN	TUALATIN	OR	97062
2S135BD00700 DUNN KARIN R	9500 SW IOWA DR	TUALATIN	OR	97062
2S135AC15600 EAKINS EILEEN G	22760 SW 93RD TERR	TUALATIN	OR	97062
2S135BD06300 EBERHARD JEFFERY D & TAAFFE CAROL E	22975 SW ERIO PL	TUALATIN	OR	97062
2S135AC16200 EDELINE JENNIFER A & EDELINE SEAN M	9350 SW QUINAULT LN	TUALATIN	OR	97062
2S135AC10400 EDWARDS DANIELLE	22585 SW 93RD TER	TUALATIN	OR	97062
2S135AC09500 EGGERT BRENDA & EGGERT CHARLES	30000 SW 35TH DR	WILSONVILLE	OR	97070
2S135AD01200 EISENSTEIN ETHAN & EISENSTEIN MEGAN	22750 SW VERMILLION DR	TUALATIN	OR	97062
2S135BD09600 ELLIOTT WESLEY & ELLIOTT TERRA	9521 SW IOWA DR	TUALATIN	OR	97062
2S135BD07100 ELLIS FAMILY REV TRUST	9640 SW IOWA DR	TUALATIN	OR	97062
2S135AC14300 ENNIS MARK & ENNIS BARBARA	9380 SW STONO DR	TUALATIN	OR	97062
2S135AD07600 ERDMAN PAUL & ERDMAN PAMALA B	8862 SW STONO DR	TUALATIN	OR	97062

2S135AC13600 ERWERT EMILY	22915 SW 94TH TER	TUALATIN	OR	97062
2S135AC12900 ESZLINGER ERIC & ESZLINGER NATASHA	9395 SW QUINAULT LN	TUALATIN	OR	97062
2S135AD02400 FADLING JULIE H	22630 SW VERMILLION DR	TUALATIN	OR	97062
2S135BD02100 FANT BRIAN ALAN & DEBORAH SPARCK TRUST	22680 SW ENO PL	TUALATIN	OR	97062
2S135AD03500 FEUCHT DANIEL & BEVERLY LIV TRUST	22715 SW 87TH PL	TUALATIN	OR	97062
2S135BD07200 FILANTRES GUST J & FILANTRES CYNTHIA K	9630 SW IOWA DR	TUALATIN	OR	97062
2S135AC07100 FINDERS DEBRA P	9355 SW PALOUSE LN	TUALATIN	OR	97062
2S135BC01000 FITZHENRY VIRGINIA LIV TRUST	7015 SW FOXFIELD CT	PORTLAND	OR	97225
2S135BD04600 FLETCHER CRAIG A & FLETCHER JENINE F	9840 SW LUMBEE LN	TUALATIN	OR	97062
2S135AC07000 FORCE LIVING TRUST	9365 SW PALOUSE LN	TUALATIN	OR	97062
2S135AD00600 FOSSE PATRICIA J & FOSSE RANDY C	22925 SW MANDAN DR	TUALATIN	OR	97062
2S135AD04700 FOWLER TREVOR & FOWLER KAYLA	22645 SW VERMILLION DR	TUALATIN	OR	97062
2S135AC03800 FRANCIS FRANK J & FRANCIS HELEN MARIE	9130 SW IOWA DR	TUALATIN	OR	97062
2S135AC10700 FRANCIS KATHLEEN	9345 SW SKOKOMISH LN	TUALATIN	OR	97062
2S135AC04700 FRANKS TERRENCE D	22730 SW 90TH PL	TUALATIN	OR	97062
2S135AC10800 FRAVEL LINDA SHAW TRUST	9365 SW SKOKOMISH LN	TUALATIN	OR	97062
2S135AC09700 FRAZIER FAMILY LLC	22830 SW 89TH PL	TUALATIN	OR	97062
2S135AC01400 FRENCH RODERICK LEE & FRENCH THERESE LYNN	9080 SW STONO DR	TUALATIN	OR	97062
2S135AC02000 FRIBLEY SARAH E & FRIBLEY CHAD C	9005 SW STONO DR	TUALATIN	OR	97062
2S135BD03900 FRITTS MICHELLE M & FRITTS BRETT C	22945 SW ENO PL	TUALATIN	OR	97062
2S135AD04400 FRONIUS JOHN A & FRONIUS SUSAN A 2S135AC02400 FRY ALBERTA A TRUST	22650 SW 87TH PL	TUALATIN TUALATIN	OR	97062
2S13SACU2400 FRY ALBERTA A TRUST 2S13SAC12700 FULLER ERIC M & FULLER XIAOYAN	9175 SW STONO DR 9365 SW QUINAULT LN	TUALATIN	OR OR	97062 97062
2S13SAC12700 FOLLER ERIC W & FOLLER XIAOTAN 2S13SAC11600 GALANG JAN VINCENT SUNGA & GALANG CINDY BUSTOS	9400 SW IOWA DR	TUALATIN	OR	97062
2S135ACT1000 GALVER ROBERTO & GALVER PATRICIA BYRNE	22995 SW VERMILLION DR	TUALATIN	OR	97062
2S13SAD00000 GALVER ROBERTO & GALVER PATRICIA BYRNE 2S13SAD01100 GAMACHE ROBERT R & GAMACHE CHERI M	22770 SW VERMILLION DR	TUALATIN	OR	97062
2S135BD10400 GANEY DANIEL T & BELLINGHAM TAUNI A	22556 SW 96TH DR	TUALATIN	OR	97062
2S135AC06600 GARIBAY JAIME	22555 SW 94TH TER	TUALATIN	OR	97062
2S135BD03100 GARRETT RYAN P & GARRETT KELLY E	22970 SW MIAMI PL	TUALATIN	OR	97062
2S135AD01800 GENSLER KRISTOPHER & GENSLER MARIAH	8540 SW MARICOPA DR	TUALATIN	OR	97062
2S135AC09300 GEORGE TIMOTHY P & GEORGE BETHANY	9335 SW IOWA DR	TUALATIN	OR	97062
2S135BD02400 GEORGE REV LIV TRUST	22695 SW ENO PL	TUALATIN	OR	97062
2S135AD14800 GHODS SHAWN M & GHODS JENNA N	22815 SW 89TH PL	TUALATIN	OR	97062
2S135AD11500 GIACCHI ROBYN M	8900 SW IOWA DR	TUALATIN	OR	97062
2S135AC12600 GIESS SIMONE ELISABETH & IVERSON SEAN PATRICK	9355 SW QUINAULT LN	TUALATIN	OR	97062
2S135AD04300 GILBERT CHRISTOPHER S & GILBERT TAYLOR A	22680 SW 87TH PL	TUALATIN	OR	97062
2S135AC12200 GILCHRIST BEVERLY & GILCHRIST ROLAND T	9310 SW IOWA ST	TUALATIN	OR	97062
2S135BC00500 GILLARD DAVID J & GILLARD SHELLIE S	22680 SW MIAMI DR	TUALATIN	OR	97062
2S135BD10200 GILLETT CHRIS & GILLETT BETSY	22604 SW 96TH DR	TUALATIN	OR	97062
2S135BD04200 GILLIHAN THOMAS M TRUST	22870 SW ENO PL	TUALATIN	OR	97062
2S135AC05000 GLAESER CHARLES W & GLAESER CHRISTA M	8955 SW IOWA DR	TUALATIN	OR	97062
2S135AD14600 GLASS BRIAN D & GLASS LEAH M	8900 SW SWEEK DR #537	TUALATIN	OR	97062
2S135AC04100 GOFORTH NATHAN L & TAAFFE JULIA C	22755 SW 90TH PL	TUALATIN	OR	97062
2S135BD04800 GOODY GREGORY & GOODY BRITTANY	22830 SW ENO PL	TUALATIN	OR	97062
2S135AC05200 GOUY PHIL	8995 SW IOWA DR	TUALATIN	OR	97062
2S135BD06500 GRANDON JOINT TRUST	22980 SW ERIO PL	TUALATIN	OR	97062
2S135AD01700 GREEN JUSTIN J	8560 SW MARICOPA DR	TUALATIN	OR	97062
2S135BC01100 GREGSON N DEAN & GREGSON DEBORAH U	22675 SW MIAMI DR	TUALATIN	OR	97062
2S135AD02500 GRENZ CAITLIN & GRENZ MACKENZIE	22590 SW VERMILLION DR	TUALATIN	OR	97062
2S135AD05800 GRIFFITH DWIGHT A & GRIFFITH H KAY	22905 SW VERMILLION DR	TUALATIN	OR	97062
2S135AD06700 GRIFFITH NOEL T JR & GRIFFITH ANGELA R	8898 SW STONO DR	TUALATIN	OR	97062
2S135AD10900 GUERRA FILEMON M JR & QUIRANTE MALINDA	8899 SW IOWA DR	TUALATIN	OR	97062
2S135BD11100 GUYETTE JONATHAN & GUYETTE REBECCA	22673 SW 96TH DR	TUALATIN	OR	97062
2S135BD09800 HACKENBRUCK JERRY ALDEN & LINDA JOAN REV TRUST	22680 SW 96TH DR	TUALATIN	OR	97062
2S135AC02100 HALL SCOTT & HALL BETH	9065 SW STONO DR	TUALATIN	OR	97062
2S135BD02200 HALLVIK BRUCE D & HALLVIK PAMELA S	22640 SW ENO PL	TUALATIN	OR	97062
2S135AD04100 HAMILTON GEORGE & ALICE TRUST	22740 SW 87TH PL	TUALATIN	OR	97062

2S135AD05100 HAMM STEVEN & HAMM SANDRA	22725 SW VERMILLION DR	TUALATIN	OR	97062
2S135AC06900 HANAWA IWAO & HANAWA LAURIE	3528 CHEROKEE CT	WEST LINN	OR	97068
2S135AD06600 HARRISON LIV TRUST	8976 SW STONO DR	TUALATIN	OR	97062
2S135BC00200 HASBROOK WILLIAM B & HASBROOK TRICIA	22790 SW MIAMI DR	TUALATIN	OR	97062
2S135BD05900 HASLAM KENNETH A & HASLAM JESSICA J	22825 SW ERIO PL	TUALATIN	OR	97062
2S135AC02500 HAUDBINE PATRICK E & HAUDBINE DELEE H	9215 SW STONO DR	TUALATIN	OR	97062
2S135AC04800 HEIRONIMUS JULIE A & VALLECK GEORGE D	22710 SW 90TH PL	TUALATIN	OR	97062
2S135CA00100 HELMS NICOLE E & HELMS ANDREW E	709 W 36TH ST	VANCOUVER	OR	98660
2S135AC08300 HERRERA FERNANDO JR & HERRERA REBEKAH	9260 SW SKOKOMISH LN	TUALATIN	OR	97062
2S135AC14500 HERRERA FERNANDO & HERRERA MARIA D	9360 SW STONO DR	TUALATIN	OR	97062
2S135AD05300 HEYER TRUST	22775 SW VERMILLION DR	TUALATIN	OR	97062
2S135CD00500 HICKOK TODD J & HICKOK MOLLY J	23855 SW BOONES FERRY RD	TUALATIN	OR	97062
2S135BD01000 HILL DEREK & HILL CYNTHIA	9600 SW IOWA DR	TUALATIN	OR	97062
2S135BD04400 HINES MICHAEL A & HINES MARLENE R	9730 SW IOWA DR	TUALATIN	OR	97062
2S135AC02600 HODGE KENNETH M	9235 SW STONO DR	TUALATIN	OR	97062
2S135AC08600 HOLDBROOK-DADSON DENISE	9330 SW SKOKOMISH LN	TUALATIN	OR	97062
2S135AC01900 HOOVER DAN M	8993 SW STONO DR	TUALATIN	OR	97062
2S135D000106 HORIZON COMMUNITY CHURCH	PO BOX 2690	TUALATIN	OR	97062
2S135AC00500 HOWE WARREN & YUHAS-HOWE HEATHER	9495 SW NORWOOD RD	TUALATIN	OR	97062
2S135AD07500 HUALA ROBIN PATRICK	14607 NE 57TH ST	BELLEVUE	WA	98007
2S135AC03300 HUMPHREY MARGIE LIV TRUST	22820 SW 92ND PL	TUALATIN	OR	97062
2S135AD10200 HUMPHREY SUSAN E	8801 SW STONO DR	TUALATIN	OR	97062
2S135AD00800 HYRE TIMOTHY R & HYRE ANNILEE D	22840 SW VERMILLION DR	TUALATIN	OR	97062
2S135AD03800 INGRAM CLIFFORD KEITH & INGRAM ELISABETH JOY	22785 SW 87TH PL	TUALATIN	OR	97062
2S135AC10100 JACOBS JEFFREY W	9360 SW PALOUSE LN	TUALATIN	OR	97062
2S135AC05300 JASTRAM WILLIAM E & JASTRAM CHRISTINE A	9015 SW IOWA DR	TUALATIN	OR	97062
2S135AC00900 JENKINS PHILIP D & JENKINS KRISTEN K	9240 SW STONO DR	TUALATIN	OR	97062
2S135AC16400 JOHNSON FLETCHER & JOHNSON CHRISTINA	9365 SW STONO DR	TUALATIN	OR	97062
2S135AC13700 JORGENSEN HEATHER & JORGENSEN COLBIE	9375 SW STONO DR	TUALATIN	OR	97062
2S135AD02900 KALATEH EBRAHIM SHIRDOOST & DOOST NOOSHIN NEZAM	22585 SW 87TH PL	TUALATIN	OR	97062
2S135AD00500 KARIS ALEXANDER DONALD	22930 SW MANDAN DR	TUALATIN	OR	97062
2S135BC01200 KAUFFMAN FAMILY TRUST	22725 SW MIAMI DR	TUALATIN	OR	97062
2S135AD03600 KENNEDY MICHAEL C & KENNEDY LINDA M	22735 SW 87TH PL	TUALATIN	OR	97062
2S135AC11400 KERN KEVIN	9450 SW IOWA DR	TUALATIN	OR	97062
2S135AD07900 KERNER ROBERT	8850 SW STONO DR	TUALATIN	OR	97062
2S135BD00501 KHAN SOHAIL & FARZANA LIV TRUST	2919 BEACON HILL DR	WEST LINN	OR	97068
2S135BD00600 KHAN SOHAIL & FARZANA LIV TRUST	2919 BEACON HILL DR	WEST LINN	OR	97068
2S135BD10700 KIM KYU & KIM MELISSA	22589 SW 96TH DR	TUALATIN	OR	97062
2S135CD00200 KIMMEL RONALD A & KIMMEL REBECCA A	23605 SW BOONES FERRY RD	TUALATIN	OR	97062
2S135AD09000 KINNAMAN JEFFREY B & KINNAMAN JENNIFER D	8780 SW STONO DR	TUALATIN	OR	97062
2S135BD10800 KIRK CHRISTINE A & HOFF JAMES A	22611 SW 96TH DR	TUALATIN	OR	97062
2S135AC10600 KIS JUAN ANTONIO & KIS CLAUDIA	22615 SW 93RD TER	TUALATIN	OR	97062
2S135AD03300 KLAUSS CYDNI M	22635 SW 87TH PL	TUALATIN	OR	97062
2S135BD01300 KLEPS MARK G & KLEPS LINDSAY K	9675 SW IOWA DR	TUALATIN	OR	97062
2S135AD07800 KLOSSNER ANDREW J	8854 SW STONO DR	TUALATIN	OR	97062
2S135BD03200 KNOX FAMILY TRUST	22950 SW MIAMI PL	TUALATIN	OR	97062
2S135AD09400 KNUDSON THOMAS & KNUDSON LINDA SALYERS	8725 SW STONO DR	TUALATIN	OR	97062
2S135BC01600 KREIS JOHN K	22835 SW MIAMI DR	TUALATIN	OR	97062
2S135AC06100 LACEY LONNIE D & LACEY LORI A	22665 SW 94TH TER	TUALATIN	OR	97062
2S135AD05600 LAM DAVID & NGUYEN BETH NGOC BICH	8700 SW STONO DR	TUALATIN	OR	97062
2S135AC14100 LARA SALVADOR	22845 SW 93RD TER	TUALATIN	OR	97062
2S135AC13300 LARSON ANDREW & WISEMAN LEAH DANIELLE	22845 SW 94TH TER	TUALATIN	OR	97062
2S135AC05700 LATHROP FAMILY LIV TRUST	9265 SW IOWA DR	TUALATIN	OR	97062
2S135AC07200 LEE WILLIAM B REV LIV TRUST	37301 28TH AVE S UNIT 65	FEDERAL WAY	WA	98003
2S135AD08600 LEE FLORENCE & YAM WAI LUN	8822 SW STONO DR	TUALATIN	OR	97062
2S135BD02700 LEEPER AVA J	9945 SW LUMBEE LN	TUALATIN	OR	97062
2S135AD15300 LEMON CHASE ANTHONY & LEMON HEIDI	8940 SW IOWA DR	TUALATIN	OR	97062

2S135D000100 LENNAR NORTHWEST LLC	11807 NE 99TH ST STE #1170	VANCOUVER	WA	98682
2S135D000400 LENNAR NORTHWEST INC	11807 NE 99TH ST STE 1170	VANCOUVER	WA	98682
2S135D000401 LENNAR NORTHWEST INC	11807 NE 99TH ST STE 1170	VANCOUVER	WA	98682
2S135D000500 LENNAR NORTHWEST INC	11807 NE 99TH ST STE 1170	VANCOUVER	WA	98682
2S135D000501 LENNAR NORTHWEST INC	11807 NE 99TH ST STE 1170	VANCOUVER	WA	98682
2S135D000600 LENNAR NORTHWEST INC	11807 NE 99TH ST STE 1170	VANCOUVER	WA	98682
2S135D000800 LENNAR NORTHWEST INC	11807 NE 99TH ST STE 1170	VANCOUVER	WA	98682
2S135D000900 LENNAR NORTHWEST INC	11807 NE 99TH ST STE 1170	VANCOUVER	WA	98682
2S135AD14400 LILLEY KRISTEN M & LILLEY NICHOLAS L	22800 SW 89TH PL	TUALATIN	OR	97062
2S135AC08800 LIMING JEANNE E	9380 SW SKOKOMISH LN	TUALATIN	OR	97062
2\$135BD05800 LINDAMAN LIVING TRUST	22805 SW ERIO PL	TUALATIN	OR	97062
2S135BD01700 LIVERMORE MICHAEL G & LIVERMORE SHERYL D	9835 SW LUMBEE LN	TUALATIN	OR	97062
2S135BD02300 LOEN EMILY G	22655 SW ENO PL	TUALATIN	OR	97062
2S135BC00100 LORENZEN TYLER J & LORENZEN TATJANA	22820 SW MIAMI DR	TUALATIN	OR	97062
2S135BD11000 LOVELACE LIVING TRUST	22659 SW 96TH DR	TUALATIN	OR	97062
2S135CD00302 LUCINI JOHN W & GRACE N FAM TRUST	23677 SW BOONES FERRY RD	TUALATIN	OR	97062
2S135AD03100 LUSCOMBE BRUCE C TRUST	22605 SW 87TH PL	TUALATIN	OR	97062
2S135AC06500 MACCLANATHAN MELANIE & MACCLANATHAN MICHAEL	22575 SW 94TH TER	TUALATIN	OR	97062
2S135BC00600 MACDONALD BRIAN & MACDONALD AMELIA	22640 SW MIAMI DR	TUALATIN	OR	97062
2S135AC13100 MADONDO JEFFRET & JOHNSON MORGAN IRENE	22795 SW 94TH TER	TUALATIN	OR	97062
2S135BD00800 MAGNUSON BRENT R & MAGNUSON HEATHER A	9540 SW IOWA DR	TUALATIN	OR	97062
2S135BD07600 MAGNUSON BRENT R & MAGNUSON HEATHER A	9540 SW IOWA DR	TUALATIN	OR	97062
2S135AC10200 MAIER DARLA & MAIER THOMAS	9340 SW PALOUSE LN	TUALATIN	OR	97062
2S135AD05900 MALONSON GARY D & MALONSON MARSHA L	22955 SW VERMILLION DR	TUALATIN	OR	97062
2S135AC01800 MARBLE AMANDA L TRUST	8989 SW STONO DR	TUALATIN	OR	97062
2S135AC04000 MARK HENRY & MARK CHRISTINE	22725 SW 90TH PL	TUALATIN	OR	97062
2S135AD04600 MARLEAU ALLISON P	22615 SW VERMILLION DR	TUALATIN	OR	97062
2S135AD06400 MARTIN FAMILY TRUST	8986 SW STONO DR	TUALATIN	OR	97062
2S135CD00400 MAST MARVIN R & JELI CARLENE M	23845 SW BOONES FERRY RD	TUALATIN	OR	97062
2S135AD11900 MCALLISTER DENNIS C & MCALLISTER RAGNHILD	8805 SW STONO DR	TUALATIN	OR	97062
2S135AD15200 MCCALEB KEVIN L	8950 SW IOWA DR	TUALATIN	OR	97062
2S135AD09100 MCDONOUGH JOHN MICHAEL & MCDONOUGH MAUREEN CLARE	8750 SW STONO DR	TUALATIN	OR	97062
2S135AC15800 MCGILCHRIST STEPHEN R & NYSTROM-GERDES ELIZABETH R	22720 SW 93RD TER	TUALATIN	OR	97062
2S135AD04900 MCKEAN AMY & MCKEAN RAYMOND	22685 SW VERMILLION DR	TUALATIN	OR	97062
2S135AC04900 MCLAUGHLIN NATHANIEL ANDREW & MCLAUGHLIN AREENA DEVI	8960 SW IOWA DR	TUALATIN	OR	97062
2S135CA00800 MCLEOD TRUST	23465 SW BOONES FERRY RD	TUALATIN	OR	97062
2S135AC04500 MCMANUS HEIDI	22820 SW 90TH PL	TUALATIN	OR	97062
2S135AD04200 MCREYNOLDS CHRIS & MCREYNOLDS AUDREY	22720 SW 87TH PL	TUALATIN	OR	97062
2S135AC15100 MENES MARK A	9280 SW STONO DR	TUALATIN	OR	97062
2S135AD01600 MICHAEL SCOTT CURTIS & MICHAEL TINA FRANCINE	8580 SW MARICOPA DR	TUALATIN	OR	97062
2S135AC07900 MICHELS ELIZABETH A	22590 SW 93RD TER	TUALATIN	OR	97062
2S135AC10300 MIKULA KATERINA	9330 SW PALOUSE LN	TUALATIN	OR	97062
2S135AD08300 MILLER CAROLE D LIV TRUST	8834 SW STONO DR	TUALATIN	OR	97062
2S135BD02000 MILLER JOHN LESLIE & PLATTEAU ASTRID S	22730 SW ENO PL	TUALATIN	OR	97062
2S135BD10900 MILLER ROBERT F	22631 SW 96TH DR	TUALATIN	OR	97062
2S135BC01700 MILSTED MAURICE SCOTT & STOVER-MILSTED SUSAN LEE	22875 SW MIAMI DR	TUALATIN	OR	97062
2S135BD04100 MIZE JOSHUA & MIZE CHRISTINE	22920 SW ENO PL	TUALATIN	OR	97062
2S135BD10300 MOEN DEBORAH & MOEN ERIK	22572 SW 96TH DR	TUALATIN	OR	97062
2S135AC14000 MOLLER THERESA	22825 SW 93RD TER	TUALATIN	OR	97062
2S135AC01700 MOORE DAVID C & MOORE TAMMY	8990 SW STONO DR	TUALATIN	OR	97062
2S135AD07300 MORELAND BEVERLY H & MORELAND BEVERLY H LIV TRUST	753 KOTZY AVE S	SALEM	OR	97302
2S135BD02500 MORRIS LARRY L & MORRIS JUANITA	22745 SW ENO PL	TUALATIN	OR	97062
2S135AC08500 MOSHOFSKY JOHN & MOSHOFSKY GINGER	9310 SW SKOKOMISH LN	TUALATIN	OR	97062
2S135AD09700 MOYES DUSTIN R & MOYES CAROL L	8765 SW STONO DR	TUALATIN	OR	97062
2S135AC08200 MUELLER FAMILY TRUST	22660 SW 93RD TER	TUALATIN	OR	97062
2S135AC04600 MULGAONKER SHAILESH S	PO BOX 367	TUALATIN	OR	97062
2S135AD11800 MURPHY MICHAEL F & OLSON-MURPHY ANTONETTE K	8870 SW IOWA DR	TUALATIN	OR	97062

2315AC-1200 MUSIAL LIUKE A MUNERY VICTORIA   2226 SW 94TH TER T TUALATIN OR 97002   3315AC-12000 NARAPY TUROTIY A MARPY LICKYY   2270 SW 924D P. TUALATIN OR 97002   3315AC-12000 NEILE RACHEE & HUSEM REENT   5950 SW 94TOND DE TUALATIN OR 97002   3315AC-12000 NEILE RACHEE & HUSEM REENT   5950 SW 94TOND DE TUALATIN OR 97002   3315AC-12000 NEILE RACHEE & HUSEM REENT   5950 SW 94TOND DE TUALATIN OR 97002   3315AC-12000 NEILE RACHEE & HUSEM REENT   5950 SW 94TOND DE TUALATIN OR 97002   3315AC-12000 NEWBERRY CARP & TUALATIN OR 97002   3315AC-12000 NEWBERRY CARP & TUALATIN OR 97002   3315AC-12000 NEWBERRY CARP & TUALATIN OR 97002   3315AC-12000 NEWTON TUAL CARP & SW 95TOND DE TUALATIN OR 97002   3315AC-12000 NEWTON TUAL CARP & SW 95TOND DE TUALATIN OR 97002   3315AC-12000 NORMODO HEIGHTS OWNERS OF LOTS 11124   5950 SW 95TOND DE TUALATIN OR 97002   3315AC-12000 NORMODO HEIGHTS OWNERS OF LOTS 30 S2-2   5950 SW 95TOND DE TUALATIN OR 97002   3315AC-12000 NORMODO HEIGHTS OWNERS OF LOTS 11124   5950 SW 95TOND DE TUALATIN OR 97002   3315AC-12000 NORMODO HEIGHTS OWNERS OF LOTS 11124   5950 SW 95TOND DE TUALATIN OR 97002   3315AC-12000 NORMODO HEIGHTS OWNERS OF LOTS 11124   5950 SW 95TOND DE TUALATIN OR 97002   3315AC-12000 NORMODO HEIGHTS OWNERS OF LOTS 11124   5950 SW 95TOND DE TUALATIN OR 97002   3315AC-12000 NORMODO HEIGHTS OWNERS OF LOTS 11124   5950 SW 95TOND DE TUALATIN OR 97002   3315AC-12000 NORMODO HEIGHTS OWNERS OF LOTS 11124   5950 SW 95TOND DE TUALATIN OR 97002   3315AC-12000 NORMODO HEIGHTS OWNERS OF LOTS 11124   5950 SW 95TOND DE TUALATIN OR 97002   3315AC-12000 NORMODO HEIGHTS OWNERS OF LOTS 11124   5950 SW 95TOND DE TUALATIN OR 97002   3315AC-12000 NORMODO HEIGHTS OWNERS OF LOTS 11124   5950 SW 95TOND DE TUALATIN OR 97002   3315AC-12000 NORMODO HEIGHTS OWNERS OF LOTS 11124   5950 SW 95TOND DE TUALATIN OR 97002   3315AC-12000 NORMODO HEIGHTS OWNERS OF LOTS 11124   5950 SW 95TOND DE TUALATIN OR 97002   3315AC-12000 NORMODO HEIGHTS OWNERS OF LOTS 11124   5950 SW 95TOND DE TUALATIN OR 97002   3315AC-12000 NORMODO					
28158-061600 MELL RACHEL & HUSUM BRENT	2S135AC13200 MUSIAL LUKE & MUNSEY VICTORIA	22825 SW 94TH TER	TUALATIN	OR	97062
28138A009800 NELL ZACHARY D & NELL KENDRA 28138A008100 NELL ZACHARY D & NELL KENDRA 28138A008100 NELL SACHARY D & STUMPSON DONINA L 28138A008100 NELL SACHARY D & STUMPSON DONINA L 28138A008100 NORTHORN DE SACHARY D & STUMPSON DONINA L 28138A008100 NORTHORN DE SACHARY D & STUMPSON DONINA L 28138A008100 NORTHORN DE SACHARY D & STUMPSON DONINA L 28138A008100 NORTHORN DE SACHARY D & STUMPSON DONINA L 28138A008100 NORTHORN DE SACHARY D & STUMPSON DONINA L 28138A008100 NORTHORN DE SACHARY D & STUMPSON DONINA L 28138A0012500 NORTHORN DE SACHARY D & STUMPSON DONINA L 28138A0012500 NORTHORN DE SACHARY D & STUMPSON D &	2S135AC03500 NEARY TIMOTHY & NEARY LUCY	22780 SW 92ND PL	TUALATIN	OR	97062
2513BACDUBBO NELSON KRINT H 2513BACTION DELICIERT SAMI R 2513BACTION DELICIERT SAMI R 2513BACDUBBO NEWBERRY CARY & A THOMPSON DONNA L 2513BACDUBBO NOWNOOD ELECHTS OWNERS OF LOTS 113-24 2513BACDUBBO NOWNOOD ELECHTS OWNERS OF LOTS 113-24 2513BACDUBBO NOWNOOD ELECHTS OWNERS OF LOTS 30 32-42 2513BACDUBBO NOWNOOD ELECHTS OWNERS OF LOTS 30 32-42 2513BACDUBBO NOWNOOD HEIGHTS OWNERS OF	2S135AC14600 NEILL RACHEL & HUSUM BRENT	9350 SW STONO DR	TUALATIN	OR	97062
251346.01100   NEULEB TAMER   \$958 SW SKOKOMISH   TUALATIN   OR 97052   251346.00600   NEWTON YLE C & NEWTON HAILEY   811 SW STOND OR TUALATIN   OR 97052   251346.00600   NEWTON YLE C & NEWTON HAILEY   811 SW STOND OR TUALATIN   OR 97052   251346.00600   NEWTON YLE C & NEWTON HAILEY   OR 90050   251346.00600   NEWTON YLE C & NEWTON HAILEY   OR 90050   251346.00600   NEWTON YLE C & NEWTON HAILEY   OR 90050   251346.00600   NEWTON YLE C & NEWTON HAILEY   OR 90050   251346.00600   NEWTON YLE C & NEWTON HAILEY   OR 90050   251346.00600   NEWTON YLE C & NEWTON HAILEY   OR 90050   251346.00600   NEWTON YLE C & TUALATIN   OR 97052   251346.00600   NOWED PATRICK A & THOMPSON CAMILLA M   22810 SW 6280   TUALATIN   OR 97052   251346.00600   ONES STRICK A & THOMPSON CAMILLA M   22810 SW 6280   TUALATIN   OR 97052   251346.00600   ONES STRICK A & THOMPSON CAMILLA M   22810 SW 6280   TUALATIN   OR 97052   251346.00600   ONES STRICK A & THOMPSON CAMILLA M   22810 SW 90000   TUALATIN   OR 97052   251346.00600   ONES STRICK A & THOMPSON CAMILLA M   22810 SW WERMILLON DR TUALATIN   OR 97052   251346.00600   ONES STRICK A & THOMPSON CAMILLA M   22810 SW WERMILLON DR TUALATIN   OR 97052   251346.00600   ONES STRICK A & THOMPSON CAMILLA M   22810 SW WERMILLON DR TUALATIN   OR 97052   251346.00600   ONES STRICK A & THOMPSON CAMILLA M   2280 SW HAMBUR T	2S135AD08100 NELL ZACHARY D & NELL KENDRA	8842 SW STONO DR	TUALATIN	OR	97062
25158ACDIBBOO NEWSERINY CARFY B & THOMPSON DONNA L 2515BADDBOOD NOT NEWTON THE CARE NEWTON HAILEY R 2515BADDBOOD NEWTON THE CARE NEWTON THE CARE NEW THE CARE	2S135AD08500 NELSON KIRIN H	8826 SW STONO DR	TUALATIN	OR	97062
25158ACDIBBOO NEWSERINY CARFY B & THOMPSON DONNA L 2515BADDBOOD NOT NEWTON THE CARE NEWTON HAILEY R 2515BADDBOOD NEWTON THE CARE NEWTON THE CARE NEW THE CARE					
25158AD08800 NEWTON KYLE C & NEWTON HALLEY R 25158AD08800 NEWTON BERNEY SONNERS OF LOTS 11 15-24  25158AD08800 NOWEN BERNEY SONNERS OF LOTS 11 15-24  25158AD08800 NOWEN BERNEY SONNERS OF LOTS 11 15-24  25158AD08800 NOWES PATRICK & \$ THOMPSON CAMILLA M 25158AD03800 NOWES PATRICK & \$ THOMPSON CAMILLA M 25158AD03800 NOWES PATRICK & \$ THOMPSON CAMILLA M 25158AD03800 OLIVERA APOLINAR & OLIVERA DEBBIE & WHITWORTH DAVID ET AL 25258AD03800 OLIVERA APOLINAR & OLIVERA DEBBIE & WHITWORTH DAVID ET AL 25258AD03800 OLIVERA APOLINAR & OLIVERA DEBBIE & WHITWORTH DAVID ET AL 25258AD03800 OLIVERA APOLINAR & OLIVERA DEBBIE & WHITWORTH DAVID ET AL 25258AD03800 OLIVERA APOLINAR & OLIVERA DEBBIE & WHITWORTH DAVID ET AL 25258AD03800 OLIVERA APOLINAR & OLIVERA DEBBIE & WHITWORTH DAVID ET AL 25258AD03800 OLIVERA APOLINAR & OLIVERA DEBBIE & WHITWORTH DAVID ET AL 25258AD03800 OLIVERA APOLINAR & OLIVERA DEBBIE & WHITWORTH DAVID ET AL 25258AD03800 OLIVERA APOLINAR & OLIVERA DEBBIE & WHITWORTH DAVID ET AL 25258AD03800 OWENS ROCHARD & ONES LONG AND APOLINAR & OLIVERA DEBBIE & WHITWORTH DAVID ET AL 25258AD03800 OWENS ROCHARD & ONES LONG APOLINAR & OLIVERA DEBBIE & WHITWORTH DAVID ET AL 25258AD03800 OWENS ROCHARD & ONES LONG APOLINAR & OLIVERA DEBBIE & OLIVERA					97062
251536006900 NOLVEN QUOC & NOLVEN DIANE 25153600700 NORTHOWO DE NORTH BAWIND P & NORTH BAWIND P & 97062 25153600700 NORTHOWO DE HIGHTS OWNERS OF LOTS 11 13-24 25153600700 NORTHOWO DE HIGHTS OWNERS OF LOTS 13 03-24 25153600700 NORTHOWO DE HIGHTS OWNERS OF LOTS 13 03-24 25153600700 NORTHOWO DE HIGHTS OWNERS OF LOTS 13 03-24 25153600700 NORTHOWN DE HIGHTS OWNERS OF LOTS 13 03-24 25153600700 NORTHOWN DE HIGHTS OWNERS OF LOTS 13 03-24 25153600700 NORTHOWN DE HIGHTS OWNERS OF LOTS 13 03-24 25153600700 NORTHOWN DE HIGHTS OWNERS OF LOTS 13 03-24 25153600700 NORTHOWN DE HIGHTS OWNERS OF LOTS 13 03-24 25153600700 NORTHOWN DE HIGHTS OWNERS OF LOTS 13 03-24 25153600700 NORTHOWN DE HIGHTS OWNERS OF LOTS 13 03-24 25153600700 NORTHOWN DE HIGHTS OWNERS OF LOTS 13 03-24 25153600700 NORTHOWN DE HIGHTS OWNERS OF LOTS 13 03-24 25153600700 NORTHOWN DE HIGHTS OWNERS					
28158AD08700 NORTH DAVID P & NORTH BARBARA  0819 SW STONO DR  100000 28158AD12800 NORWOOD HEIGHTS OWNERS OF LOTS 11 19-24  08 00000 28158AD12800 NORWOOD HEIGHTS OWNERS OF LOTS 31 32-42  100000 28158AD12800 NORWOOD HEIGHTS OWNERS OF LOTS 31 32-42  10000000 28158AD12800 NORWOOD HEIGHTS OWNERS OF LOTS 31 32-42  1000000000 28158AD12800 NORWOOD HEIGHTS OWNERS OF LOTS 31 32-42  100000000000000000000000000000000000					
28138AD12500 NORWOOD HEIGHTS OWNERS OF LOTS 31 13-24 28138AD12500 NORWOOD HEIGHTS OWNERS OF LOTS 30 32-42 28138AD02300 NOYES PATRICK A & THOMPSON CAMILLA M 22815 SW B2ND PL TUALATIN OR 97062 28138AD02300 OLVERA APOLINAR & OLVERA DEBIE & WHITWORTH DAVID ET AL 28158AD02300 OLVERA APOLINAR & OLVERA DEBIE & WHITWORTH DAVID ET AL 28158AD02300 OLVERA APOLINAR & OLVERA DEBIE & WHITWORTH DAVID ET AL 28158AD02300 OLVERA APOLINAR & OLVERA DEBIE & WHITWORTH DAVID ET AL 28158AD02300 OLVERA APOLINAR & OLVERA DEBIE & WHITWORTH DAVID ET AL 28158AD02300 OLVERA APOLINAR & OLVERA DEBIE & WHITWORTH DAVID ET AL 28158AD02300 OLVERA DAVID REVIEW & STORY OLVERA DEBIE & WHITWORTH DAVID ET AL 28158AD02300 OLVERA DAVID REVIEW & STORY OLVERA DEBIE & WHITWORTH DAVID ET AL 28158AD02300 ONEAL DAVID REVIEW & STORY OLVERA DEBIE & WHITWORTH DAVID ET AL 28158AD02300 OVERS OLVERA APOLINAR & OLVERA DEBIE & WHITWORTH DAVID ET AL 28158AD02300 OVERS OLVERA DAVID REVIEW & STORY OLVERA DEBIE & WHITWORTH DAVID ET AL 28158AD03700 OVERS OLVERA DAVID REVIEW & STORY OLVERA DEBIE & WHITWORTH DAVID ET AL 28158AD03700 OVERS OLVERA DAVID REVIEW & STORY OLVERA DAVID REVIEW & STORY OLVER DEBIE & WHITWORTH DAVID ET AL 28158AD03700 OVERS OLVERA DAVID REVIEW & STORY OLVER DAVID ET AL 28158AD03700 OPENGA LACADA DAVID REVIEW & STORY OLVER DAVID ET AL 28158AD03700 OPENGA LACADA DAVID REVIEW & STORY OLVER DAVID ET AL 28158AD03700 OPENGA LACADA DAVID REVIEW & STORY OLVER DAVID ET AL 28158AD03700 OPENGA LACADA DAVID REVIEW & STORY OLVER DAVID ET AL 28158AD03700 OPENGA LACADA DAVID REVIEW & STORY OLVER DAVID ET AL 28158AD03700 OPENGA LACADA DAVID REVIEW & STORY OLVER DAVID ET AL 28158AD03700 OPENGA LACADA DAVID REVIEW & STORY OLVER DAVID ET AL 28158AD03700 OPENGA LACADA DAVID REVIEW & STORY OLVER DAVID ET AL 28158AD03700 OPENGA LACADA DAVID REVIEW & STORY OLVER DAVID ET AL 28158AD03700 OPENGA LACADA DAVID REVIEW & STORY OLVER DAVID ET AL 28158AD03700 OPENGA LACADA DAVID REVIEW & STORY OLVER DAVID ET AL 28158AD03700 OPENGA LACADA DAVID REVIEW & STORY OLVER DAVID ET AL 2815					
28158AD12800 NORWOOD HEIGHTS OWNERS OF LOTS 30 324-2 28158AD2800 NORYS PATTER & A THOMPSON CAMILLA M 28158AD2800 NOVES PATTER & A THOMPSON CAMILLA M 28158AD2800 OND SULVERA ADELINIO TRUST 28158AD2800 OND CUNERA ADELINIAR & CLIVERA DEBBIE & WHITWORTH DAVID ET AL 28158AD2800 OND LIVERA ADELINIO TRUST 28158AD2800 ONVES ADELINIAR & CLIVERA DEBBIE & WHITWORTH DAVID ET AL 28158AD2800 ONVES ADELINIAR & CLIVERA DEBBIE & WHITWORTH DAVID ET AL 28158AD2800 ONVES ADELINIAR & CLIVERA DEBBIE & WHITWORTH DAVID ET AL 28158AD2800 ONVES ADELINIAR & CLIVERA DEBBIE & WHITWORTH DAVID ET AL 28158AD2800 ONVES ADELINIAR & CLIVERA DEBBIE & WHITWORTH DAVID ET AL 28158AD2800 ONVES ADELINIAR & CLIVERA DEBBIE & WHITWORTH DAVID ET AL 28158AD2800 ONVES ADELINIAR & CLIVERA DEBBIE & WHITWORTH DAVID ET AL 28158AD2800 ONVES ADELINIAR & CLIVERA DEBBIE & WHITWORTH DAVID ET AL 28158AD2800 ONVES ADELINIAR & CLIVERA DEBBIE & WHITWORTH DAVID ET AL 28158AD2800 ONVES ADELINIAR & PARKER ET AL 28158AD					
28158A003400 NOYES PATRICK A 8 THOMPSON CAMILLIA M 97062 28158A002300 OLIVERA APOLINAR & OLIVERA DEBBIE & WHITWORTH DAVID ET AL 28158A002300 OLIVERA APOLINAR & OLIVERA DEBBIE & WHITWORTH DAVID ET AL 28158A002300 OLIVERA APOLINAR & OLIVERA DEBBIE & WHITWORTH DAVID ET AL 28158AC02300 OLIVERA APOLINAR & OLIVERA DEBBIE & WHITWORTH DAVID ET AL 28158AC04300 ONEAL DAWN F & ONE PEBLES CRAIG ME PEBLES CRAIG M					
2515ADD02300   OLIVERA POLIVERA DEBILE X WHITWORTH DAVID ET AL   2254 OS W FEMILLION DR   70702   2515ADD02300   ONNEAL DANNY F & ONNEAL JONNY F & ONNEAL JON	2S135AC03400 NOYES PATRICK A & THOMPSON CAMILLIA M	22810 SW 92ND PL	TUALATIN	OR	97062
28158AC06300 ONEAL DANNY F & ONEAL JONNL   28265 SW 94TH TER   TUALATIN   OR   97062 28138BC00800 ONENC SURRAD & OSTROWSKI SHERIE M   28260 SW MIAMI DR   TUALATIN   OR   97062 28138BC00800 OWENS CULHARD D & O	3S102B000105 ODOMS LIVING TRUST	PO BOX 2446	TUALATIN	OR	97062
25158AC14400 OSTROWSKI MICHAEL JA GOSTROWSKI SHERIEM   97070E   2515850SW MIM DR TULALATIN OR 97062   2515850D2600 OWENS RICHARD D & OWENS VALERIED   22550 SW MIM DR TULALATIN OR 97062   251585D2600 OWENS RICHARD D & OWENS PLANT & PARKER PLANT	2S135AD02300 OLIVERA APOLINAR & OLIVERA DEBBIE & WHITWORTH DAVID ET AL	22640 SW VERMILLION DR	TUALATIN	OR	97062
25136000000 OWENS RICHARD D & OWENS VALERIE D   25200 SW MIMMI DR TUALATIN OR 97062 251358003700 OWENS CLINTON MICHAEL SHOOK   9696 SW LUMBEE LN TUALATIN OR 97062 251358003700 PARSER ETHAN T & PARKER JAMIE L   2885 SW END PL TUALATIN OR 97062 25135A01000 PAROSA JOSHUA DAVID   70062 25135A01000 PEBLES CRAIG M & PEEDLES TANYA   2700 W STOND DR TUALATIN OR 97062 25135A01000 PEBLES CRAIG M & PEEDLES TANYA   2800 SW 970 PEBLES CRAIG M & PEEDLES TANYA   700 PEBLES CRAIG M & PEEDLES CRA	2S135AC06300 O'NEAL DANNY F & O'NEAL JONI L	22625 SW 94TH TER	TUALATIN	OR	97062
2815BDD02800 OWENS CLINTON MICHAEL SHOOK   9965 SW LUMBEE LIN TUALATIN OR 97062 28153BD02000 PARKER ETHAN TA PARKER HAME L   2265 SW KNO PL TUALATIN OR 97062 28153BAC01900 PAROSA JOSHUA DAVID   9270 SW STONO DR TUALATIN OR 97062 28153BAC01900 PATTON ALINEW M & PATTON LINDSEYM   9270 SW STONO DR TUALATIN OR 97062 28153BAC01900 PETEIDES PHOREW M & PATTON LINDSEYM   9270 SW STONO DR TUALATIN OR 97062 28153BAC01900 PERA ZACHARY G & PERA ITERAN R   22865 SW KNO PL TUALATIN OR 97062 28153BAD12200 PERAY ZACHARY G & PERA ITERAN R   22865 SW KNO PL TUALATIN OR 97062 28153BAD12200 PETRICES PHOREW G & PETRIDES PHOREW G & PETRID	2S135AC14400 OSTROWSKI MICHAEL J & OSTROWSKI SHERIE M	9370 SW STONO DR	TUALATIN	OR	97062
28158B003700 PARKER ETHAN T & PARKER LAMIE L 2825 SW ENO PL TUALATIN OR 97082 28138AC00800 PARTON ANDREW M & PATTON LINDSEY M 28138AC00800 PARGOS AJOSPINA DAVID 28138AC00800 PARGOS AJOSPINA DAVID 28138BC00800 PERLIS CRAGIG M & PEEBLES TAMY A 2826 SW 90TH PL TUALATIN OR 97082 28138B003800 PERLIS CRAGIG M & PEEBLES TAMY A 2826 SW ENO PL TUALATIN OR 97082 28138B003800 PERLY AZCHARY G & PENA TIFFANY R 2826 SW ENO PL TUALATIN OR 97082 28138B003800 PERLY AZCHARY G & PENA TIFFANY R 2826 SW ENO PL TUALATIN OR 97082 28138B003800 PERLY ALVERTE & PERRY KENNETH 28215 SW MIAMI DR TUALATIN OR 97082 28138B003800 PERLY ALVERTE & PERRY KENNETH 28215 SW MIAMI DR TUALATIN OR 97082 28138B003800 PEICE FERLY I JOANNE & PIERCE BERLY LEAD 28213B003800 PERLY LINDS THE AVERT BERLY LEAD 28213B003800 PERLY LINDS THE AVERT BERLY LEAD 28213B003800 PERLY LINDS THE AVERT BERLY LEAD 28213B003800 PERLY LINDS THE AVER BERLY LINDS THE TUALATIN OR 97082 2813B003800 PERLY LINDS THE AVER BERLY LINDS THE TUALATIN OR 97082 2813B003800 PETT BERLY LINDS THE TUALATIN OR 97082 2813B003800 PETT BERLY LINDS THE TUALATIN OR 97082 2813B003800 PETT BERLY LINDS THE TUALATIN OR 97082 2813B003800 POTTER ENTIR W & POTTEL BERLY LINDS THE TUALATIN OR 97082 2813B003800 POTTER ENTIR W & POTTEL BERLY LINDS THE TUALATIN OR 97082 2813B003800 POTTER ENTIR W & POTTEL BERLY LINDS THE TUALATIN OR 97082 2813B003800 POTTER ENTIR W & POTTEL BERLY LINDS THE TUALATIN OR 97082 2813B003800 POTTER ENTIR W & POTTEL BERLY LINDS THE TUALATIN OR 97082 2813B003800 POTTEL ENTIR W & POTTEL BERLY LINDS THE TUALATIN OR 97082 2813B003800 POTTEL ENTIR W & POTTEL BERLY LINDS THE TUALATIN OR 97082 2813B003800 POTTEL ENTIR W & POTTEL BERLY LINDS THE TUALATIN OR 97082 2813B003800 POTTEL ENTIR W & POTTEL BERLY LINDS THE TUALATIN OR 97082 2813B003800 POTTEL ENTIR W & POTTEL BERLY LINDS THE TUALATIN OR 97082 2813B003800 POTTEL ENTIR W & POTTEL BERLY LINDS THE TUALATIN OR 97082 2813B003800 POTTEL ENTIR W & POTTEL BERLY LINDS THE TUALATIN OR 97082 2813B003800 POTTEL ENTIR W & POTTEL BERLY LINDS THE TUA	2S135BC00800 OWENS RICHARD D & OWENS VALERIE D	22580 SW MIAMI DR	TUALATIN	OR	97062
28138AC11900   PAROSA JOSHUA DAVID   97062   28138AC04400   PETELBES CRAIG M & PETELBES PROVER & SERVING M CONTROL MAINTEN CRAIG M CONTROL M CONTROL M CONTROL MAINTEN CRAIG M CONTROL M CONT	2S135BD02800 OWENS CLINTON MICHAEL SHOOK	9965 SW LUMBEE LN	TUALATIN	OR	97062
257138AC00980   PATTON ANDREW M & PATTON LINDSEY M   97062   257138AC00980   PEELBLES CRAIG M & PEEDELS TANYA A   22840 W90TH PL   TUALATIN   OR   97062   257138BD03800   PEERLA STACIA M & 95082   P	2S135BD03700 PARKER ETHAN T & PARKER JAMIE L	22855 SW ENO PL	TUALATIN	OR	97062
28135AC04400   PEEBLES CRAIG M & PEEBLES TANIYA A   2286 SW SM PO PL TUALATIN OR 97082   2813185B030800   PENA ZACHARY 6 & PENA TIFEANY R   2286 SW END PL TUALATIN OR 97082   2813185B012200   PERRIPY JANETITE & PERRY KENNETH   2815 SW MAMIN DR TUALATIN OR 97082   2813185C0700   PETRIDES PHILLIP LIVT TEURS   22815 SW MAMIN DR TUALATIN OR 97082   2813185C0700   PETRIDES PHILLIP LIVT TEURS   22815 SW MAMIN DR TUALATIN OR 97082   281358C0700   PETRIDES PHILLIP LIVT TEURS   22815 SW MAMIN DR TUALATIN OR 97082   281358C0700   PETRICES PHILLIP LIVT TEURS   2280 SW 9380 TER TUALATIN OR 97082   281358C0700   PETRICES PHILLIP LIVT TEURS	2S135AC11900 PAROSA JOSHUA DAVID	9360 SW IOWA DR	TUALATIN	OR	97062
28135BD03800   PENA ZACHARY G & PENA TIFFANY R   2813SAD10200   PERRY JANETTE & PERRY KENNETH   888 SW STONO DR TUALATIN OR 97062	2S135AC00800 PATTON ANDREW M & PATTON LINDSEY M	9270 SW STONO DR	TUALATIN	OR	97062
28138AD12200   PERRY JANETTE & PERRY KENNETH   2815 SW MIAMID R TUALATIN OR 97062   28138AD12600   PETRIOES PHILLIP LUT TRUST   2815 SW MIAMID R TUALATIN OR 97062   28138AD07600   PETRICES PHILLIP LUT TRUST   2825 SW 93RD TER TUALATIN OR 97062   28138AD08400   PICKETT E DEAN & PICKETT E RAYLEA   2296 SW ETRIO PL TUALATIN OR 97062   28138AD08400   PICKETT E DEAN & PICKETT E RAYLEA   2296 SW ETRIO PL TUALATIN OR 97062   28138AD08400   PICKETT E RAYLEA   2896 SW ETRIO PL TUALATIN OR 97062   28138AD08400   PIERCE KELLY JOANNE & PIERCE BRIAN LAWRENCE   8675 SW STONO DR TUALATIN OR 97082   28138AD08400   PIERCE KELLY JOANNE & PIERCE BRIAN LAWRENCE   8675 SW STONO DR TUALATIN OR 97082   28138AD08400   PITT CHARLES R   883 SW IOWA DR TUALATIN OR 97082   28138AD08400   PITT CHARLES R   28138AD08400   PITT CHARLES R   28138AD08400   POTTILE RETHIN & POTTILE DARCY A   PO BOX 1996   TUALATIN OR 97082   28138AD08400   POTTILE RETHIN & POTTILE DARCY A   PO BOX 1996   TUALATIN OR 97082   28138AD08400   QIAN LIDONG & YANG YUYUAN   811 SW STONO DR TUALATIN OR 97082   28138AD08900   RAWINE JOAN RAYNOW ANNIE M & RANSOM BRADLEY EDWARD   2260 SW 94TH TER TUALATIN OR 97082   28138AD08900   RAWINE JOAN RAYNOW ANNIE M & RANSOM BRADLEY EDWARD   22765 SW MIAMID R TUALATIN OR 97082   28138AD08900   RAWINE JOAN RAYNOW ANNIE M & RANSOM BRADLEY EDWARD   22765 SW MIAMID R TUALATIN OR 97082   28138AD08900   RAYNOW ANNIE M & RANSOM BRADLEY EDWARD   22765 SW MIAMID R TUALATIN OR 97082   28138AD08900   RAYNOW ANNIE M & RANSOM BRADLEY EDWARD   22765 SW MIAMID R TUALATIN OR 97082   28138AD08900   REYNOLDS KIRK & REYNOLDS NANCY J   22765 SW MIAMID R TUALATIN OR 97082   28138AD08900   REYNOLDS KIRK & REYNOLDS NANCY J   22765 SW MIAMID R TUALATIN OR 97082   28138AD08900   REYNOLDS KIRK & REYNOLDS CHANNEY   22865 SW 92ND PL TUALATIN OR 97082   28138AD08900   REYNOLDS KIRK & REYNOLDS CHANNEY   22806 SW MIAMID R TUALATIN OR 97082   28138AD08900   REYNOLDS KIRK & REYNOLDS CHANNEY   22806 SW MIAMID R TUALATIN OR 97082   28138AD08900   REYNOLDS KIRK & RE	2S135AC04400 PEEBLES CRAIG M & PEEBLES TANYA A	22840 SW 90TH PL	TUALATIN	OR	97062
28135BC01500         PETRIDES PHILLIP ILV TRUST         22815 SW MAMI DR         TUALATIN         OR         97062           2813BAC07600         PETRIERS STEPHANIE B         22905 SW SRID TR         TUALATIN         OR         97062           2813BAD0400         PICKETT R DEAN & PICKETT E RAYLEA         22905 SW ERIO PL         TUALATIN         OR         97062           2813BAD04000         PIENCE KELLY JOANNE & PIERCE BRIAN LAWRENCE         8675 SW STONO DR         TUALATIN         OR         97062           2813BAD04000         PITTE JAMES L JR & PIRTLE LINDA L         22780 SW 93RD TER         TUALATIN         OR         97062           2813BAD04000         PITTE DARCES R         28305 SW BONDES FERRY RD         TUALATIN         OR         97062           2813BAD04000         POTTER DYLAN D & POTTER MICHELLE P         28305 SW BONDES FERRY RD         TUALATIN         OR         97062           2813BAD04000         POTTLE KEITH W & POTTLE DARCY A         PO BOX 1996         TUALATIN         OR         97062           2813BAD04000         POTTLE KEITH W & POTTLE DARCY A         PO BOX 1996         TUALATIN         OR         97062           2813BAD04000         POTTLE KEITH W & POTTLE DARCY A         PO BOX 1996         TUALATIN         OR         97062           2813BAD04000	2S135BD03800 PENA ZACHARY G & PENA TIFFANY R	22865 SW ENO PL	TUALATIN	OR	97062
25135ACO7600   PIEFER STEPHANIE B   22595 SW BRIO PI	2S135AD12200 PERRY JANETTE & PERRY KENNETH	8885 SW STONO DR	TUALATIN	OR	97062
28135BD06400   PICKETT R DEAN & PICKETT E RAYLEA   22995 SW ERIO PL TUALATIN OR 97062   28135AD05400   PIERCE KELLY JOANNE & PIERCE BRIAN LAWRENCE   8675 SW STONO DR TUALATIN OR 97062   28135AD10500   PITTLE JAMES L. JR & PIERTLE LINDA   22760 SW 93RD TER TUALATIN OR 97062   28135AD10500   PITTLE JAMES L. JR & PIERTLE LINDA   22760 SW 93RD TER TUALATIN OR 97062   28135AD10500   PITTLE JAMES L. JR & PIERTLE LINDA   22760 SW 93RD TER TUALATIN OR 97062   28135AD10500   PITTLE JAMES L. JR & POTTLE DARCY A 90062   28135AD10500   PITTLE KEITH W & POTTLE DARCY A 90062   28135AD10500   PITTLE KEITH W & POTTLE DARCY A 90062   28135AD10500   PITTLE KEITH W & POTTLE DARCY A 90062   28135AD10500   POTTLE KEITH W & POTTLE DARCY A 90062   28135AD10500   PITTLE KEITH W & POTTLE DARCY A 90062   28135AD10500   PITTLE JAMES L. JR & POTTLE DARCY A 90062   28135AD10500   PITTLE JAMES L. JR & POTTLE DARCY A 90062   28135AD10500   PITTLE JAMES L. JR & POTTLE DARCY A 90062   28135AD10500   PITTLE JAMES L. JR & POTTLE DARCY A 90062   28135AD10500   PITTLE JAMES L. JR & POTTLE DARCY A 90062   28135AD10500   PITTLE JAMES L. JR & POTTLE DARCY A 90062   28135AD10500   PITTLE JAMES L. JR & POTTLE DARCY A 90062   28135AD10500   PITTLE JAMES L. JR & POTTLE DARCY A 90062   28135AD10500   PITTLE JAMES L. JR & POTTLE DARCY A 90062   28135AD10500   PITTLE JAMES L. JR & POTTLE DARCY A 90062   28135AD10500   PITTLE JAMES L. JR & POTTLE DARCY A 90062   28135AD10500   PITTLE JAMES L. JR & POTTLE DARCY A 90062   28135AD10500   PITTLE JAMES L. JR & POTTLE DARCY A 90062   28135AD10500   PITTLE JAMES L. JR & POTTLE DARCY A 90062   PITTLE JAMES L. JR & POTTLE DARCY A 90062   28135AD10500   PITTLE JAMES L. JR & POTTLE DARCY A 90062   28135AD10500   PITTLE JAMES L. JR & POTTLE DARCY A 90062   28135AD10500   PITTLE JAMES L. JR & POTTLE JAMES L. JR &		22815 SW MIAMI DR	TUALATIN	OR	97062
28135AD05400   PIERCE KEILY JOANNE & PIERCE BRIAN LAWRENCE   8875 SW STOND DR TUALATIN OR 97062   28135AD01500   PIERCE MARSE L.J.R. & PIRTLE LINDA L.	2S135AC07600 PFEIFER STEPHANIE B	22530 SW 93RD TER	TUALATIN	OR	97062
25135AC15500   PITTLE JAMES L JR & PIRTLE LINDA L   22780 SW 93RD TER   TUALATIN   OR   97062   25135AD10500   PITTL CHARLES R   8883 SW IOWA DR   TUALATIN   OR   97062   25135AC00700   POTTLER DYLAN D & POTTLE MICHELLE P   23405 SW BOONES FERRY RD   TUALATIN   OR   97062   25135AD10500   POTTLE KEITH W & POTTLE DARCY A   PO BOX 1996   TUALATIN   OR   97062   25135AD10500   OWELL MATTHEW & POWELL LAUREN   22835 SW ENO PL   TUALATIN   OR   97062   25135AD10500   ONA LIDDONG & YANG YUYUAN   8815 SW STONO DR   TUALATIN   OR   97062   25135AD10500   OAN LIDDONG & YANG YUYUAN   22560 SW 94TH TER   TUALATIN   OR   97062   25135AD0900   RAMIKU FAMILY TRUST   14193 NW MEADOWRIDGE DR   PORTLAND   OR   97022   25135AD0900   RAMIKU FAMILY TRUST   14193 NW MEADOWRIDGE DR   PORTLAND   OR   97062   25135AC0000   RAMCW FAMILY TRUST   14193 NW MEADOWRIDGE DR   TUALATIN   OR   97062   25135AC0000   RAMCW FAMILY TRUST   14193 NW MEADOWRIDGE DR   TUALATIN   OR   97062   25135AC0000   RAMCW FAMILY TRUST   14193 NW MEADOWRIDGE DR   TUALATIN   OR   97062   25135AC0000   RAMCW FAMILY TRUST   14193 NW MEADOWRIDGE DR   TUALATIN   OR   97062   25135AC0000   RAMCW FAMILY FAMILY FRUST   14193 NW MEADOWRIDGE DR   TUALATIN   OR   97062   25135AC0000   RAMCW FAMILY FAMILY FRUST   14193 NW MEADOWRIDGE DR   TUALATIN   OR   97062   25135AC0000   RAMCW FAMILY FAMILY FRUST   14193 NW MEADOWRIDGE DR   TUALATIN   OR   97062   25135AC0000   RAMCW FAMILY FAMILY FRUST   14193 NW MEADOWRIDGE DR   TUALATIN   OR   97062   25135AC0000   REYNHOLDS GLENN & REYNHOLDS MANCY J   22605 SW 94TH TER   TUALATIN   OR   97062   25135AC0000   REYNHOLDS GLENN & REYNHOLDS MANCY J   22795 SW 92ND PL   TUALATIN   OR   97062   25135AC0000   RICHER FAMILY JOINT TRUST   22600 SW MIAMI DR   TUALATIN   OR   97062   25135AC0000   RICHER FAMILY JOINT TRUST   22600 SW MIAMI DR   TUALATIN   OR   97062   25135AC0000   RICHER FAMILY JOINT TRUST   22600 SW JORD TER   TUALATIN   OR   97062   25135AD0000   ROMENTS CHRISTOPHER T & ROBERTS KELLY J   2980 SW VERMILLION   TUALATIN   OR	2S135BD06400 PICKETT R DEAN & PICKETT E RAYLEA	22995 SW ERIO PL	TUALATIN	OR	97062
25135AD10500   POTTER ARLES R   2405 SW BOONES FERRY RD   TULALATIN   OR   97062   25135BD20300   POTTER DYLAN D & POTTER MICHELLE P   22405 SW BOONES FERRY RD   TULALATIN   OR   97062   25135BD20300   POTTER ERITH W & POTTLE DARCY A   PO BOX 1996   TULALATIN   OR   97062   25135BD20300   POTTER ERITH W & POWELL LAUREN   22835 SW ENO P L   TULALATIN   OR   97062   25135AD09200   GANLIDONG & YANGY YUYUAN   8815 SW STONO DR   TULALATIN   OR   97062   25135AC09900   RAMIREZ JOSE ANTONIO & RAMIREZ SILVIA   22560 SW 94TH TER   TULALATIN   OR   97062   25135AC09900   RAMIREZ JOSE ANTONIO & RAMIREZ SILVIA   22560 SW 94TH TER   TULALATIN   OR   97062   25135AC09000   RAMNO HAMILY TRUST   14193 NW MEADOWRIDGE DR   TULALATIN   OR   97062   25135AD07200   RAY CYNTHIA P   TULALATIN   OR   97062   25135AD07200   RAY CYNTHIA P   22680 SW 94TH TER   TULALATIN   OR   97062   25135AC03000   REYNOLDS GLENN A & REYNHOLDS NANCY J   22865 SW 94TH TER   TULALATIN   OR   97062   25135AC03000   REYNHOLDS GLENN A & REYNHOLDS NANCY J   22795 SW MEMILLION DR   TULALATIN   OR   97062   25135AC03000   REYNHOLDS GLENN A & REYNHOLDS NANCY J   22795 SW DEAD   TULALATIN   OR   97062   25135BC00700   REYNHOLDS GLENN A & REYNHOLDS NANCY J   22795 SW DEAD   TULALATIN   OR   97062   25135BC00700   REYNHOLDS GLENN A & REYNHOLDS NANCY J   22795 SW DEAD   TULALATIN   OR   97062   25135BC00700   REYNHOLDS GLENN A & REYNHOLDS NANCY J   2290 SW WERMILLION DR   TULALATIN   OR   97062   25135BC00700   REYNHOLDS GLENN A & REYNHOLDS CORINNE   2290 SW WERMILLION DR   TULALATIN   OR   97062   25135BC00700   REJECT FAMILY JOINT TRUST   2290 SW WERMILLION DR   TULALATIN   OR   97062   25135BC00700   ROBERTS CHRISTOPHER T & ROBERTS KELLY J   9855 SW LUMBEE LN   TULALATIN   OR   97062   25135AD00300   ROMINE CLAUDIA   2290 SW SW STONO DR   TULALATIN   OR   97062   25135AD00300   ROMINE CLAUDIA   2290 SW SW STONO DR   TULALATIN   OR   97062   25135AD00300   ROBERTS CHRISTOPHER T & ROBERTS KELLY J   2800 SW SW STONO DR   TULALATIN   OR   97062   25135AD00300   RO	2S135AD05400 PIERCE KELLY JOANNE & PIERCE BRIAN LAWRENCE	8675 SW STONO DR	TUALATIN	OR	97062
25135CA00700 POTTER DYLAN D & POTTER MICHELLE P   23405 SW BOONES FERRY RD TUALATIN OR 97062   25135BD02900 POTTLE KEITH W & POTTLE DARCY A   PO BOX 1996 TUALATIN OR 97062   25135BD03600 POWELL MATTHEW & POWELL LAUREN   22835 SW END PL TUALATIN OR 97062   25135AD12000 (JAN LIDONG & YANG YUYUAN   2815 SW STOND DR TUALATIN OR 97062   25135AD0200 RAMIREZ JOSE ANTONIO & RAMIREZ SILVIA   2560 SW 94TH TER TUALATIN OR 97062   25135AD0200 RAMIREZ JOSE ANTONIO & RAMIREZ SILVIA   2560 SW 94TH TER TUALATIN OR 97062   25135AD0200 RAMIREZ SILVIA   2570 SW MIAMI DR TUALATIN OR 97062   25135AD0200 RAMICU FAMILY TRUST   25135EO RAMICU FAMILY TRUST   25135AD0200 RAY CYNTHIA P RAMISOM BRADLEY EDWARD   22765 SW MIAMI DR TUALATIN OR 97062   25135AC03000 RAY CYNTHIA P RAMISOM BRADLEY EDWARD   22685 SW 94TH TER TUALATIN OR 97062   25135AC03000 REYNHOLDS GLENN A REYNHOLDS NANCY J   22795 SW 92ND PL TUALATIN OR 97062   25135AC03000 REYNHOLDS KIRK & REYNOLDS CORINNE   22805 SW 92ND PL TUALATIN OR 97062   25135AD03000 REYNOLDS KIRK & REYNOLDS CORINNE   22805 SW 92ND PL TUALATIN OR 97062   25135AD03000 REYNOLDS KIRK & REYNOLDS CORINNE   22805 SW 92ND PL TUALATIN OR 97062   25135AD03000 REYNOLDS KIRK & REYNOLDS CORINNE   22805 SW 92ND PL TUALATIN OR 97062   25135AD03000 REYNOLDS KIRK & REYNOLDS CORINNE   22805 SW MIAMI PL TUALATIN OR 97062   25135AD03000 REYNOLDS KIRK & REYNOLDS CORINNE   22805 SW MIAMI PL TUALATIN OR 97062   25135AD03000 ROBERTS CHRISTOPHER TA ROBERTS KELLY J 9855 SW LUMBEE LN TUALATIN OR 97062   25135AD03000 ROBERTS CHRISTOPHER TA ROBERTS KELLY J 9855 SW LUMBEE LN TUALATIN OR 97062   25135AD03000 ROBERTS CHRISTOPHER TA ROBERTS KELLY J 9855 SW LUMBEE LN TUALATIN OR 97062   25135AD03000 ROBERTS CHRISTOPHER TA ROBERTS KELLY J 9855 SW LUMBEE LN TUALATIN OR 97062   25135AD03000 ROBERTS KABIDO JENNIFER M 97062 SW 15000 ROBERTS KABIDO JENNIFER M 97062 SW 15000 ROBERTS KABIDO JENNIFER M 97062 SW 15000 ROBERT	2S135AC15500 PIRTLE JAMES L JR & PIRTLE LINDA L	22780 SW 93RD TER	TUALATIN	OR	97062
251358D02900   POTTLE KEITH W & POTTLE DARCY A   POBX 1996   TUALATIN OR 97062   251358D03600   POWELL MATTHEW & POWELL LAUREN   22835 SW ENO PL TUALATIN OR 97062   25135AD12000   QIAN LIDONG & YANG YUYUAN   8815 SW STONO DR TUALATIN OR 97062   25135AD02900   RAMIREZ JOSE ANTONIO & RAMIREZ SILVIA   22560 SW 94TH TER TUALATIN OR 97062   25135AD02900   RAMIRE MAMILY TRUST   TUALATIN OR 97062   25135AD02900   RAMIRE MAMILY TRUST   TUALATIN OR 97062   25135AD07200   RAN CYNTHIA P   TUALATIN OR 97062   25135AD07200   RAY CYNTHIA P   22785 SW MIAMI DR TUALATIN OR 97062   25135AD07200   RAY CYNTHIA P   22885 SW 94TH TER TUALATIN OR 97062   25135AD07200   RAY CYNTHIA P   TUALATIN OR 97062   25135AD0300   REPORT ROMAN & PARK-REPCAK ROBIN   22885 SW 94TH TER TUALATIN OR 97062   25135AC03000   REPORT ROMAN & PARK-REPCAK ROBIN   22805 SW 94TH TER TUALATIN OR 97062   25135AD03000   REPORT ROMAN & PARK-REPCAK ROBIN   22805 SW 92MD PL TUALATIN OR 97062   25135AD03000   REPORT ROMAN & REVENIOLDS NOR SERVINOLDS NOR & REPORT ROMAN & REVENIOLDS NOR & REPORT ROMAN & REPORT ROMAN & REVENIOLDS NOR & REPORT ROMAN	2S135AD10500 PITT CHARLES R	8883 SW IOWA DR	TUALATIN	OR	97062
25135BD03600   POWELL MATTHEW & POWELL LAUREN   22835 SW END PL TUALATIN OR 97062   25135AD12000   QIAN LIDDING & YANG YUYUAN   8815 SW STOND DR TUALATIN OR 97062   25135AD03200 RAMKUF ZUJOSE ANTONIO & RAMIREZ SILVIA   22560 SW 94TH TER TUALATIN OR 97062   25135AD03200 RAMKU FAMILY TRUST   TUALATIN OR 97062   25135AD03200 RAMKU FAMILY TRUST   TUALATIN OR 97062   25135AD07200 RAY CYNTHIA P   TUALATIN OR 97062   25135AD07200 REYNOLDS KIRK & REYNOLDS CORINNE   22800 SW VERMILLION DR TUALATIN OR 97062   25135AD07200 RICHARDS MARK R & RICHARDS JILE   22800 SW WIAMI PL TUALATIN OR 97062   25135BD03300 RICHTER FAMILY JOINT TRUST   22930 SW MIAMI PL TUALATIN OR 97062   25135BD03300 RILEY SHAWN O 23365 SW BOONES FERRY RD TUALATIN OR 97062   25135BD03300 ROBERTS CHRISTOPHER T & ROBERTS KELLY J   2930 SW BOONES FERRY RD TUALATIN OR 97062   25135BD03300 ROBERTS CHRISTOPHER T & ROBERTS KELLY J   22600 SW 93RD TER TUALATIN OR 97062   25135BD0300 ROBERTS CHRISTOPHER T & ROBERTS KELLY J   22600 SW 93RD TER TUALATIN OR 97062   25135BD0300 ROBERTS CHRISTOPHER T & ROBERTS KELLY J   22600 SW 93RD TER TUALATIN OR 97062   25135BD0300 ROBERTS CHRISTOPHER T & ROBERTS KELLY J   22600 SW 93RD TER TUALATIN OR 97062   25135BD0300 ROBERTS CHRISTOPHER T & ROBERTS KELLY J   22600 SW 93RD TER TUALATIN OR 97062   25135BD0300 ROBERTS CHRISTOPHER T & ROBERTS KELLY J   22600 SW 93RD TER TUALATIN OR 97062   25135BD0300 ROBERTS CHRISTOPHER T & ROBERTS KELLY J   22600 SW 93RD TER TUALATIN OR 97062   25135BD04500 SAD0300 ROBERTS & ROSE SHANNON   22765 SW MIAMI DR TUAL	2S135CA00700 POTTER DYLAN D & POTTER MICHELLE P	23405 SW BOONES FERRY RD	TUALATIN	OR	97062
25135AD12000   QIAN LIDONG & YANG YUYUAN   2256D SW 94TH TER TUALATIN OR 97062   25135AC09900   RAMIREZ JOSE ANTONIO & RAMIREZ SILVIA   22560 SW 94TH TER TUALATIN OR 97062   25135AC09200   RAMKU FAMILY TRUST   14193 NW MEADOWRIDGE DR PORTLAND OR 97229   25135BC01400   RANSOM ANNIE M & RANSOM BRADLEY EDWARD   22785 SW MIAMI DR TUALATIN OR 97062   25135AC07200   RAY CYNTHIA P   0	2S135BD02900 POTTLE KEITH W & POTTLE DARCY A	PO BOX 1996	TUALATIN	OR	97062
25135AC09900   RAMIREZ JOSE ANTONIO & RAMIREZ SILVIA   22560 SW 94TH TER   TUALATIN   OR   97082   25135AC09200   RAMIKU FAUST   14193 NW MEADOWRIDGE DR   PORTLAND   OR   97282   25135AC07200   RAMSOM ANNIE M & RANSOM BRADLEY EDWARD   22785 SW MIAMI DR   TUALATIN   OR   97082   25135AC07200   RAY CYNTHIA P   22785 SW MIAMI DR   TUALATIN   OR   97082   25135AC07200   RAY CYNTHIA P   22810 SW 93RD TER   TUALATIN   OR   97082   25135AC03000   REZPORT ROMAN & PARK-REPCAK ROBIN   22810 SW 93RD TER   TUALATIN   OR   97082   25135AC03000   REYNHOLDS GLENN A & REYNHOLDS NANCY J   22795 SW 92ND PL   TUALATIN   OR   97082   25135AC03000   REYNHOLDS GLENN A & REYNHOLDS NANCY J   22805 SW VERMILLION DR   TUALATIN   OR   97082   25135AC03000   REYNHOLDS GLENN A & REYNHOLDS NANCY J   22805 SW VERMILLION DR   TUALATIN   OR   97082   25135BC003700   RICHTER FAMILY JOINT TRUST   22800 SW MIAMI DR   TUALATIN   OR   97082   25135BD03300   RICHTER FAMILY JOINT TRUST   22930 SW MIAMI PL   TUALATIN   OR   97082   25135BD03300   RICHTER FAMILY JOINT TRUST   22930 SW MIAMI PL   TUALATIN   OR   97082   25135BC00300   ROGERTS CHRISTOPHER T & ROBERTS KELLY J   9855 SW LUMBEE LN   TUALATIN   OR   97082   25135AC08000   ROGERS JOHN & AGUILAR-NELSON LIZI   22600 SW 93RD TER   TUALATIN   OR   97082   25135AC08000   ROGERS JOHN & AGUILAR-NELSON LIZI   22900 SW VERMILLION   TUALATIN   OR   97082   25135AC08000   ROSE THEODORE & ROSE SHANNON   22600 SW JORD TRUBLATIN   OR   97082   25135AC04000   ROSE THEODORE & ROSE SHANNON   22765 SW MIAMI DR   TUALATIN   OR   97082   25135BC01300   ROSE THEODORE & ROSE SHANNON   22765 SW MIAMI DR   TUALATIN   OR   97082   25135BC01300   ROBERT & SABIDO JENNIFER   97082   22765 SW MIAMI DR   TUALATIN   OR   97082   25135BC04500   SANDSTROM GLENN M   9708	2S135BD03600 POWELL MATTHEW & POWELL LAUREN	22835 SW ENO PL	TUALATIN	OR	97062
2S135AD09200       RAMKU FAMILY TRUST       14193 NW MEADOWRIDGE DR       PORTLAND       OR       97229         2S135BC01400       RANSOM ANNIE M & RANSOM BRADLEY EDWARD       22785 SW MIAMI DR       TUALATIN       OR       97062         2S135AC06000       RAZ DOUGLAS JOHN       22685 SW 94TH TER       TUALATIN       OR       97062         2S135AC15400       REPCAK ROMAN & PARK-REPCAK ROBIN       22810 SW 93RD TER       TUALATIN       OR       97062         2S135A00300       REYNHOLDS GLENN A & REYNHOLDS NANCY J       22795 SW 92MD PL       TUALATIN       OR       97062         2S135A00300       REYNOLDS KIRK & REYNOLDS CORINNE       22820 SW VERMILLION DR       TUALATIN       OR       97062         2S135B00300       RICHARDS MARK R & RICHARDS JILL E       22600 SW MIAMI DR       TUALATIN       OR       97062         2S135C00000       RICHARDS MARK R & RICHARDS JILL E       22930 SW MIAMI DR       TUALATIN       OR       97062         2S135C00000       RICHARDS MARK R & RICHARDS JILL E       22930 SW MIAMI DR       TUALATIN       OR       97062         2S135C00000       RICHARDS MARK R & RICHARDS JILL E       22930 SW MIAMI DR       TUALATIN       OR       97062         2S135C00000       RICHARDS MARK R & RICHARDS JILL E       22930 SW MIAMI DR       TUALATI	2S135AD12000 QIAN LIDONG & YANG YUYUAN	8815 SW STONO DR	TUALATIN	OR	97062
25135BC01400   RANSOM ANNIE M & RANSOM BRADLEY EDWARD   22785 SW MIAMI DR TUALATIN OR 97062   25135AC07000 RAY CYNTHIA P   97062   25135AC06000 RAZ DOUGLAS JOHN   22685 SW 94TH TER TUALATIN OR 97062   25135AC05000 RAZ DOUGLAS JOHN   22810 SW 93RD TER TUALATIN OR 97062   25135AC03000 REYNHOLDS GLENNA & REYNHOLDS NANCY J   22795 SW 92ND PL TUALATIN OR 97062   25135AC03000 REYNHOLDS GLENNA & REYNHOLDS CORINNE   22810 SW 92RD PL TUALATIN OR 97062   25135AC03000 REYNHOLDS GLENNA & REYNHOLDS CORINNE   22810 SW WERMILLION DR TUALATIN OR 97062   25135BC03700 RICHARDS MARK R & RICHARDS JILL E   22600 SW MIAMI DR TUALATIN OR 97062   25135BC03300 RICHTER FAMILY JOINT TRUST   22930 SW MIAMI PL TUALATIN OR 97062   25135BC03000 REYNHOLDS CORINNE   22930 SW MIAMI PL TUALATIN OR 97062   25135BC03000 RICHTER FAMILY JOINT TRUST   22930 SW MIAMI PL TUALATIN OR 97062   25135BC03000 ROBERTS CHRISTOPHER T & ROBERTS KELLY J   9855 SW LUMBEE LN TUALATIN OR 97062   25135AC08000 ROGERS JOHN & AGUILAR-NELSON LIZI   22600 SW 93RD TER TUALATIN OR 97062   25135AC08000 ROGERS JOHN & AGUILAR-NELSON LIZI   22600 SW 93RD TER TUALATIN OR 97062   25135AC08000 ROMINE CLAUDIA   22600 SW 93RD TER TUALATIN OR 97062   25135AC08000 ROSE THEODORE & ROSE SHANNON   22765 SW MIAMI DR TUALATIN OR 97062   25135BC01300 ROSE THEODORE & ROSE SHANNON   22765 SW MIAMI DR TUALATIN OR 97062   25135BC01300 ROSE THEODORE & ROSE SHANNON   22765 SW MIAMI DR TUALATIN OR 97062   25135BC01300 ROSE THEODORE & ROSE SHANNON   22765 SW MIAMI DR TUALATIN OR 97062   25135BC01300 ROSE THEODORE & ROSE SHANNON   97062	2S135AC09900 RAMIREZ JOSE ANTONIO & RAMIREZ SILVIA	22560 SW 94TH TER	TUALATIN	OR	97062
2S135AD07200       RAY CYNTHIA P       8878 SW STONO DR       TUALATIN       OR       97062         2S135AC05000       RAZ DOUGLAS JOHN       22685 SW 94TH TER       TUALATIN       OR       97062         2S135AC05400       REPCAK ROMAN & PARK-REPCAK ROBIN       22810 SW 93RD TER       TUALATIN       OR       97062         2S135AC03000       REYNHOLDS GLENN A & REYNHOLDS NANCY J       22795 SW 92ND PL       TUALATIN       OR       97062         2S135AD00900       REYNOLDS KIRK & REYNOLDS CORINNE       22820 SW VERMILLION DR       TUALATIN       OR       97062         2S135BD0300       RICHTER FAMILY JOINT TRUST       22600 SW MIAMIDR       TUALATIN       OR       97062         2S135BD0300       RILEY SHAWN O       223365 SW BOONES FERRY RD       TUALATIN       OR       97062         2S135BD01300       ROBERTS CHRISTOPHER T & ROBERTS KELLY J       9855 SW LUMBEE LN       TUALATIN       OR       97062         2S135BD01300       ROGERS JOHN & AGUILAR-NELSON LIZI       22600 SW 93RD TER       TUALATIN       OR       97062         2S135AD01000       ROMINE CLAUDIA       22980 SW VERMILLION       TUALATIN       OR       97062         2S135AD01000       ROSE THEODORE & ROSE SHANNON       22765 SW MIAMI DR       TUALATIN       OR       97062	2S135AD09200 RAMKU FAMILY TRUST	14193 NW MEADOWRIDGE DR	PORTLAND	OR	97229
2S135AC06000       RAZ DOUGLAS JOHN       22685 SW 94TH TER       TUALATIN       OR       97062         2S135AC15400       REPCAK ROMAN & PARK-REPCAK ROBIN       22810 SW 93RD TER       TUALATIN       OR       97062         2S135AC03000       REYNHOLDS GLENN A & REYNHOLDS NANCY J       22795 SW 92ND PL       TUALATIN       OR       97062         2S135AD00900       REYNOLDS KIRK & REYNOLDS CORINNE       22820 SW VERMILLION DR       TUALATIN       OR       97062         2S135BC00700       RICHARDS MARK R & RICHARDS JILL E       22600 SW MIAMI DR       TUALATIN       OR       97062         2S135BD03300       RICHTER FAMILY JOINT TRUST       22930 SW MIAMI PL       TUALATIN       OR       97062         2S135BA00600       RILEY SHAWN O       23365 SW BOONES FERY RD       TUALATIN       OR       97062         2S135BA00800       ROBERTS CHRISTOPHER T & ROBERTS KELLY J       9865 SW LUMBEE LN       TUALATIN       OR       97062         2S135A00300       ROGERS JOHN & AGUILAR-NELSON LIZI       22600 SW 93RD TER       TUALATIN       OR       97062         2S135AD00300       ROMINE CLAUDIA       22980 SW VERMILLION       TUALATIN       OR       97062         2S135AD07400       RONALD TY & RONALD JENNIFER       8870 SW SW STONO DR       TUALATIN       OR		22785 SW MIAMI DR	TUALATIN		
28135AC15400       REPCAK ROMAN & PARK-REPCAK ROBIN       22810 SW 93RD TER       TUALATIN       OR       97062         28135AC03000       REYNHOLDS GLENN A & REYNHOLDS NANCY J       22795 SW 92ND PL       TUALATIN       OR       97062         28135AD00900       REYNOLDS KIRK & REYNOLDS CORINNE       22820 SW VERMILLION DR       TUALATIN       OR       97062         28135BD0300       RICHARDS MARK R & RICHARDS JILL E       22600 SW MIAMI DR       TUALATIN       OR       97062         28135BD03300       RICHTER FAMILY JOINT TRUST       22930 SW MIAMI PL       TUALATIN       OR       97062         28135BD01800       ROBERTS CHRISTOPHER T & ROBERTS KELLY J       23365 SW BOONES FERRY RD       TUALATIN       OR       97062         28135AD00300       ROBERTS CHRISTOPHER T & ROBERTS KELLY J       9855 SW BUMBEE LN       TUALATIN       OR       97062         28135AD00300       ROBERTS CHRISTOPHER T & ROBERTS KELLY J       9855 SW BOONES FERRY RD       TUALATIN       OR       97062         28135AD00300       ROBERTS CHRISTOPHER T & ROBERTS KELLY J       9855 SW BOONES FERRY RD       TUALATIN       OR       97062         28135AD00300       ROBERTS CHRISTOPHER T & ROBERTS KELLY J       22800 SW SYBOTER       TUALATIN       OR       97062         28135AD00300       ROMIN E CLAUDIA					
2S135AC03000       REYNHOLDS GLENN A & REYNHOLDS NANCY J       22795 SW 92ND PL       TUALATIN       OR       97062         2S135AD003900       REYNHOLDS KIRK & REYNOLDS CORINNE       22820 SW VERMILLION DR       TUALATIN       OR       97062         2S135BC03700       RICHARDS MARK R & RICHARDS JILL E       22600 SW MIAMI DR       TUALATIN       OR       97062         2S135BD03300       RICHTER FAMILY JOINT TRUST       22930 SW MIAMI PL       TUALATIN       OR       97062         2S135BD01800       ROBERTS CHRISTOPHER T & ROBERTS KELLY J       23365 SW BOONES FERRY RD       TUALATIN       OR       97062         2S135AD00300       ROGERS JOHN & AGUILAR-NELSON LIZI       9855 SW LUMBEE LN       TUALATIN       OR       97062         2S135AD00300       ROMINE CLAUDIA       22980 SW VERMILLION       TUALATIN       OR       97062         2S135BC01300       ROSE THEODORE & ROSE SHANNON       22765 SW MIAMI DR       TUALATIN       OR       97062         2S135AC14200       RUDISEL A TRUST       PO BOX 1667       LAKE OSWEGO       OR       97062         2S135AC06800       SANIDSTROM GLENN M       9405 SW PALOUSE LN       TUALATIN       OR       97062         2S135AC06800       SANDSTROM GLENN M       28891 SW IOWA DR       TUALATIN       OR       97					
2S135AD00900       REYNOLDS KIRK & REYNOLDS CORINNE       22820 SW VERMILLION DR       TUALATIN       OR       97062         2S135BC00700       RICHARDS MARK R & RICHARDS JILL E       22600 SW MIAMI DR       TUALATIN       OR       97062         2S135BD03300       RICHTER FAMILY JOINT TRUST       22930 SW MIAMI PL       TUALATIN       OR       97062         2S135BD01800       ROBERTS CHRISTOPHER T & ROBERTS KELLY J       23365 SW BOONES FERRY RD       TUALATIN       OR       97062         2S135AC08000       ROGERS JOHN & AGUILAR-NELSON LIZI       9855 SW LUMBEE LN       TUALATIN       OR       97062         2S135AD00300       ROMINE CLAUDIA       22980 SW VERMILLION       TUALATIN       OR       97062         2S135AD07400       RONALD TY & RONALD JENNIFER       8870 SW STONO DR       TUALATIN       OR       97062         2S135AC04200       ROJEL A TRUST       8870 SW JOWA DR       TUALATIN       OR       97062         2S135AD04500       SABIDO ROBERT & SABIDO JENNIFER M       97062       LAKE OSWEGO       OR       97035         2S135AD10700       SABIDO ROBERT & SABIDO JENNIFER M       9405 SW PALOUSE LN       TUALATIN       OR       97062         2S135AD10700       SAWAI STUART T & SAWAI MARY JANE       8891 SW IOWA DR       TUALATIN       OR					
2S135BC00700       RICHARDS MARK R & RICHARDS JILL E       22600 SW MIAMI DR       TUALATIN       OR       97062         2S135BD03300       RICHTER FAMILY JOINT TRUST       22930 SW MIAMI PL       TUALATIN       OR       97062         2S135CA00600       RILEY SHAWN O       23365 SW BOONES FERRY RD       TUALATIN       OR       97062         2S135AD0300       ROBERTS CHRISTOPHER T & ROBERTS KELLY J       9855 SW LUMBEE LN       TUALATIN       OR       97062         2S135AC08000       ROGERS JOHN & AGUILAR-NELSON LIZI       22600 SW 93RD TER       TUALATIN       OR       97062         2S135AD00300       ROMINE CLAUDIA       22980 SW VERMILLION       TUALATIN       OR       97062         2S135AD007400       RONALD TY & RONALD JENNIFER       8870 SW STONO DR       TUALATIN       OR       97062         2S135BC01300       ROSE THEODORE & ROSE SHANNON       22765 SW MIAMI DR       TUALATIN       OR       97062         2S135AC14200       RUDISEL A TRUST       PO BOX 1667       LAKE OSWEGO       OR       97035         2S135AC04300       SANDSTROM GLENN M       97062       SW PALOUSE LN       TUALATIN       OR       97062         2S135AD10700       SAWAI STUART T & SAWAI MARY JANE       8891 SW IOWA DR       TUALATIN       OR       97062 <td></td> <td></td> <td></td> <td></td> <td></td>					
2S135BD03300       RICHTER FAMILY JOINT TRUST       22930 SW MIAMI PL       TUALATIN       OR       97062         2S135CA00600       RILEY SHAWN O       23365 SW BOONES FERRY RD       TUALATIN       OR       97062         2S135BD01800       ROBERTS CHRISTOPHER T & ROBERTS KELLY J       9855 SW LUMBEE LN       TUALATIN       OR       97062         2S135AC08000       ROGERS JOHN & AGUILAR-NELSON LIZI       22600 SW 93RD TER       TUALATIN       OR       97062         2S135AD07400       ROMINE CLAUDIA       22980 SW VERMILLION       TUALATIN       OR       97062         2S135AD07400       RONALD TY & RONALD JENNIFER       8870 SW STONO DR       TUALATIN       OR       97062         2S135BC01300       ROSE THEODORE & ROSE SHANNON       22765 SW MIAMI DR       TUALATIN       OR       97062         2S135AC14200       RUDISEL A TRUST       PO BOX 1667       LAKE OSWEGO       OR       97035         2S135AD04500       SABIDO ROBERT & SABIDO JENNIFER M       9760 SW IOWA DR       TUALATIN       OR       97062         2S135AC04300       SAWAI STUART T & SAWAI MARY JANE       8891 SW IOWA DR       TUALATIN       OR       97062         2S135AC04300       SAYLOR ERIC M & SAYLOR BRITTA M       22835 SW 90TH PL       TUALATIN       OR       97062					
2S135CA00600       RILEY SHAWN O       23365 SW BOONES FERRY RD       TUALATIN       OR       97062         2S135BD01800       ROBERTS CHRISTOPHER T & ROBERTS KELLY J       9855 SW LUMBEE LN       TUALATIN       OR       97062         2S135AC08000       ROGERS JOHN & AGUILAR-NELSON LIZI       22600 SW 93RD TER       TUALATIN       OR       97062         2S135AD00300       ROMINE CLAUDIA       22980 SW VERMILLION       TUALATIN       OR       97062         2S135AD07400       RONALD TY & RONALD JENNIFER       8870 SW STONO DR       TUALATIN       OR       97062         2S135BC01300       ROSE THEODORE & ROSE SHANNON       22765 SW MIAMI DR       TUALATIN       OR       97062         2S135AC14200       RUDISEL A TRUST       PO BOX 1667       LAKE OSWEGO       OR       97035         2S135BD04500       SABIDO ROBERT & SABIDO JENNIFER M       9760 SW IOWA DR       TUALATIN       OR       97062         2S135AC06800       SANDSTROM GLENN M       9405 SW PALOUSE LN       TUALATIN       OR       97062         2S135AC04300       SAYLOR ERIC M & SAYLOR BRITTA M       22835 SW 90TH PL       TUALATIN       OR       97062					
2S135BD01800       ROBERTS CHRISTOPHER T & ROBERTS KELLY J       9855 SW LUMBEE LN       TUALATIN       OR       97062         2S135AC08000       ROGERS JOHN & AGUILAR-NELSON LIZI       22600 SW 93RD TER       TUALATIN       OR       97062         2S135AD0300       ROMINE CLAUDIA       22980 SW VERMILLION       TUALATIN       OR       97062         2S135AD07400       RONALD TY & RONALD JENNIFER       8870 SW STONO DR       TUALATIN       OR       97062         2S135BC01300       ROSE THEODORE & ROSE SHANNON       22765 SW MIAMI DR       TUALATIN       OR       97062         2S135AC14200       RUDISEL A TRUST       PO BOX 1667       LAKE OSWEGO       OR       97035         2S135AC04300       SABIDO ROBERT & SABIDO JENNIFER M       9760 SW IOWA DR       TUALATIN       OR       97062         2S135AD10700       SAWAI STUART T & SAWAI MARY JANE       8891 SW IOWA DR       TUALATIN       OR       97062         2S135AC04300       SAYLOR ERIC M & SAYLOR BRITTA M       22835 SW 90TH PL       TUALATIN       OR       97062					
2S135AC08000       ROGERS JOHN & AGUILAR-NELSON LIZI       22600 SW 93RD TER       TUALATIN       OR       97062         2S135AD0300       ROMINE CLAUDIA       22980 SW VERMILLION       TUALATIN       OR       97062         2S135AD07400       RONALD TY & RONALD JENNIFER       8870 SW STONO DR       TUALATIN       OR       97062         2S135BC01300       ROSE THEODORE & ROSE SHANNON       22765 SW MIAMI DR       TUALATIN       OR       97062         2S135AC14200       RUDISEL A TRUST       PO BOX 1667       LAKE OSWEGO       OR       97035         2S135BD04500       SABIDO ROBERT & SABIDO JENNIFER M       9760 SW IOWA DR       TUALATIN       OR       97062         2S135AC06800       SANDSTROM GLENN M       9405 SW PALOUSE LN       TUALATIN       OR       97062         2S135AD10700       SAWAI STUART T & SAWAI MARY JANE       8891 SW IOWA DR       TUALATIN       OR       97062         2S135AC04300       SAYLOR ERIC M & SAYLOR BRITTA M       22835 SW 90TH PL       TUALATIN       OR       97062					
2S135AD00300       ROMINE CLAUDIA       22980 SW VERMILLION       TUALATIN       OR       97062         2S135AD07400       RONALD TY & RONALD JENNIFER       8870 SW STONO DR       TUALATIN       OR       97062         2S135BC01300       ROSE THEODORE & ROSE SHANNON       22765 SW MIAMI DR       TUALATIN       OR       97062         2S135AC14200       RUDISEL A TRUST       PO BOX 1667       LAKE OSWEGO       OR       97035         2S135BD04500       SABIDO ROBERT & SABIDO JENNIFER M       9760 SW IOWA DR       TUALATIN       OR       97062         2S135AC06800       SANDSTROM GLENN M       9405 SW PALOUSE LN       TUALATIN       OR       97062         2S135AD10700       SAWAI STUART T & SAWAI MARY JANE       8891 SW IOWA DR       TUALATIN       OR       97062         2S135AC04300       SAYLOR ERIC M & SAYLOR BRITTA M       22835 SW 90TH PL       TUALATIN       OR       97062		****			
2S135AD07400       RONALD TY & RONALD JENNIFER       8870 SW STONO DR       TUALATIN       OR       97062         2S135BC01300       ROSE THEODORE & ROSE SHANNON       22765 SW MIAMI DR       TUALATIN       OR       97062         2S135AC14200       RUDISEL A TRUST       PO BOX 1667       LAKE OSWEGO       OR       97035         2S135BD04500       SABIDO ROBERT & SABIDO JENNIFER M       9760 SW IOWA DR       TUALATIN       OR       97062         2S135AC06800       SANDSTROM GLENN M       9405 SW PALOUSE LN       TUALATIN       OR       97062         2S135AD10700       SAWAI STUART T & SAWAI MARY JANE       8891 SW IOWA DR       TUALATIN       OR       97062         2S135AC04300       SAYLOR ERIC M & SAYLOR BRITTA M       22835 SW 90TH PL       TUALATIN       OR       97062					
2S135BC01300       ROSE THEODORE & ROSE SHANNON       22765 SW MIAMI DR       TUALATIN       OR       97062         2S135AC14200       RUDISEL A TRUST       PO BOX 1667       LAKE OSWEGO       OR       97035         2S135BD04500       SABIDO ROBERT & SABIDO JENNIFER M       9760 SW IOWA DR       TUALATIN       OR       97062         2S135AC06800       SANDSTROM GLENN M       9405 SW PALOUSE LN       TUALATIN       OR       97062         2S135AD10700       SAWAI STUART T & SAWAI MARY JANE       8891 SW IOWA DR       TUALATIN       OR       97062         2S135AC04300       SAYLOR ERIC M & SAYLOR BRITTA M       22835 SW 90TH PL       TUALATIN       OR       97062					
2S135AC14200       RUDISEL A TRUST       PO BOX 1667       LAKE OSWEGO       OR       97035         2S135BD04500       SABIDO ROBERT & SABIDO JENNIFER M       9760 SW IOWA DR       TUALATIN       OR       97062         2S135AC06800       SANDSTROM GLENN M       9405 SW PALOUSE LN       TUALATIN       OR       97062         2S135AD10700       SAWAI STUART T & SAWAI MARY JANE       8891 SW IOWA DR       TUALATIN       OR       97062         2S135AC04300       SAYLOR ERIC M & SAYLOR BRITTA M       22835 SW 90TH PL       TUALATIN       OR       97062					
2S135BD04500       SABIDO ROBERT & SABIDO JENNIFER M       9760 SW IOWA DR       TUALATIN       OR       97062         2S135AC06800       SANDSTROM GLENN M       9405 SW PALOUSE LN       TUALATIN       OR       97062         2S135AD10700       SAWAI STUART T & SAWAI MARY JANE       8891 SW IOWA DR       TUALATIN       OR       97062         2S135AC04300       SAYLOR ERIC M & SAYLOR BRITTA M       22835 SW 90TH PL       TUALATIN       OR       97062					
2S135AC06800 SANDSTROM GLENN M       9405 SW PALOUSE LN       TUALATIN       OR       97062         2S135AD10700 SAWAI STUART T & SAWAI MARY JANE       8891 SW IOWA DR       TUALATIN       OR       97062         2S135AC04300 SAYLOR ERIC M & SAYLOR BRITTA M       22835 SW 90TH PL       TUALATIN       OR       97062					
2S135AD10700 SAWAI STUART T & SAWAI MARY JANE       8891 SW IOWA DR       TUALATIN       OR       97062         2S135AC04300 SAYLOR ERIC M & SAYLOR BRITTA M       22835 SW 90TH PL       TUALATIN       OR       97062					
2S135AC04300 SAYLOR ERIC M & SAYLOR BRITTA M 22835 SW 90TH PL TUALATIN OR 97062					
25 I SOADUOZUU SCHAFRUTH JF & SCHAFRUTH KATE K 8838 SW STUNU DR TUALATIN OR 9/062					
	ZO IDDADUOZUU OCHAFKUIH J F & OCHAFKUIH KAIE K	0000 200 210INO DK	TUALATIN	UK	97062

2S135AD01500 SCHOTT DAVID M & SCHOTT COURTNEY A	22690 SW VERMILLION DR	TUALATIN	OR	97062
2S135BD06000 SCHREIBER FAMILY TRUST	22885 SW ERIO PL	TUALATIN	OR	97062
2S135AD11600 SCHULTZ LARRY & JOANN REV LIV TRUST	8890 SW IOWA DR	TUALATIN	OR	97062
2S135AC08900 SCHWEITZ ERIC J & SCHWEITZ KAREN M	9390 SW SKOKOMISH LN	TUALATIN	OR	97062
2S135AC03900 SCOTT JERRY MICHAEL & STAMBAUGH DEBRA R	9080 SW IOWA DR	TUALATIN	OR	97062
2S135AD03200 SEKI KATSUMICHI & SEKI MIYUKI	22625 SW 87TH PL	TUALATIN	OR	97062
2S135AD11200 SELIVONCHICK GREGORY A & SELIVONCHICK GEORGANNE	8945 SW IOWA DR	TUALATIN	OR	97062
2S135AC01200 SEPP JULIE & SEPP ROBERT	9150 SW STONO DR	TUALATIN	OR	97062
3S102B000104 SHAMBURG SCOTT A	PO BOX 908	WILSONVILLE	OR	97070
2S135D000101 SHAVLOVSKIY FAMILY REV LIV TRUST	32031 SW GUISE WAY	WILSONVILLE	OR	97070
2S135D000102 SHAVLOVSKIY VITALIY & SHAVLOVSKIY NATALIA	32031 SW GUISS WAY	WILSONVILLE	OR	97070
2S135BC00900 SHEARER THOMAS M & CHERIE M SHEARER FAMILY TRUST	22595 SW MIAMI DR	TUALATIN	OR	97062
2S135AC05400 SHEETZ DONALD K & MARY M SHEETZ REV LIV TRUST	9155 SW IOWA DR	TUALATIN	OR	97062
2S135AC06200 SHIMADA HIROSHI & SHIMADA ANGELIQUE	22645 SW 94TH TER	TUALATIN	OR	97062
2S135AC09200 SHIPLEY HEATHER	9355 SW IOWA DR	TUALATIN	OR	97062
2S135AD10000 SHOBAKEN THOMAS R	8795 SW STONO CT	TUALATIN	OR	97062
2S135BD03400 SIMMONS LINDA C TRUST	22920 SW MIAMI PL	TUALATIN	OR	97062
2S135AD02000 SIROIS TYSON & JARRARD LINDSEY	22500 SW PINTO DR	TUALATIN	OR	97062
2S135AD15000 SMITH WILLIAM R & SMITH BARBARA J	22865 SW 89TH PL	TUALATIN	OR	97062
2S135BD03500 SMITH GREGORY D & LINDA S REV TRUST	9930 SW LUMBEE LN	TUALATIN	OR	97062
2S135AC11500 SNODDY ROBERT B	9430 SW IOWA DR	TUALATIN	OR	97062
2S135AC09100 SOMERTON RITA G & SOMERTON MARVIN	9375 SW IOWA DR	TUALATIN	OR	97062
2S135BD06100 SPACKMAN KENT A & SPACKMAN DONNA J	22915 SW ERIO PL	TUALATIN	OR	97062
2S135AC13800 SPECHT-SMITH DANA LYNN & SPECHT DAVID LEE	9380 SW QUINAULT LN	TUALATIN	OR	97062
2S135AC15300 SPENCER EVERETT & SPENCER LORRIE HEAPE	22830 SW 93RD TER	TUALATIN	OR	97062
2S135AC12800 ST CLAIR DEBORAH J LIVING TRUST	9375 SW QUINAULT LN	TUALATIN	OR	97062
2S135BD01200 STACKLIE TIM & KAREN LIV TRUST	9655 SW IOWA DR	TUALATIN	OR	97062
2S135AD10300 STILLS DANNY T & STILLS DEBRA J	3498 CHAPARREL LOOP	WEST LINN	OR	97068
2\$135AD06800 STIMSON TOM P & GUTIERREZ-STIMSON ERINN M	8894 SW STONO DR	TUALATIN	OR	97062
2S135AD09600 STONE LEAH	8755 SW STONO DR	TUALATIN	OR	97062
2S135AC05500 STRATTON GILLIAN M LIVING TRUST	9195 SW IOWA DR	TUALATIN	OR	97062
2S135AC05600 STUART JAMES W & STUART HOLLY V	9235 SW IOWA DR	TUALATIN	OR	97062
2S135AC03100 SUTHERLAND STUART P & SUTHERLAND LEEANN N FAM TRUST	22805 SW 92ND PL	TUALATIN	OR	97062
2S135AD10800 SYVERSON FAMILY LIV TRUST	8895 SW IOWA DR	TUALATIN	OR	97062
2S135BD01100 TAKALLOU MOJTABA B & AMINI AFSANEH	9625 SW IOWA DR	TUALATIN	OR	97062
2S135AC02800 TAM AARON L M & TAM AMY	9250 SW IOWA DR	TUALATIN	OR	97062
2S135AC06400 TAPASA HEIDI L & TAPASA TUUMAMAO	22605 SW 94TH TER	TUALATIN	OR	97062
2S135AC06700 TAYLOR FLORDELIZA J	22535 SW 94TH TER	TUALATIN	OR	97062
2S135AC13500 TAYLOR BRENDA & TAYLOR JOE N	22885 SW 94TH TER	TUALATIN	OR	97062
2S135AD04800 TAYLOR ARTHUR R & MANANDIL MYLYN	22675 SW VERMILLION DR	TUALATIN	OR	97062
2S135BC00300 THOMAS FAMILY TRUST	22770 SW MIAMI DR	TUALATIN	OR	97062
2S135AC01300 THOMPSON JOYCE TRUST	PO BOX 91	TUALATIN	OR	97062
2S135BD00900 THORSTENSON PEDER H & THORNSTENSON KATHLEEN M	9580 SW IOWA DR	TUALATIN	OR	97062
2S135AC02300 THURLEY CHRISTOPHER	9135 SW STONO DR	TUALATIN	OR	97062
2S135A000700 TIGARD-TUALATIN SCHOOL DISTRICT #23J	6960 SW SANDBURG ST	TIGARD	OR	97223
2S135BD10100 TOJONG EDWARD & TOJONG MARISSA	9549 SW IOWA DR	TUALATIN	OR	97062
2S135AD03000 TOLER E TRENT & TOLER ROSEANN T	22595 SW 87TH PL	TUALATIN	OR	97062
2S135AD02700 TOMPKINS TIMOTHY L & TOMPKINS RACHEL N	22570 SW VERMILLION DR	TUALATIN	OR	97062
2S135AD15100 TRAN NICHOLAS	8983 SW STONO DR	TUALATIN	OR	97062
2S135AD02600 TRICKETT AARON & TRICKETT HEATHER	22580 SW VERMILLION DR	TUALATIN	OR	97062
2S135AC04200 TRIKUR MARTA LUIZA & TRIKUR SERGEY F	22775 SW 90TH PL	TUALATIN	OR	97062
2S135AC09000 TROTMAN NEIL	9385 SW IOWA DR	TUALATIN	OR	97062
2S135BD01400 TROYER KENNETH A & VALERIE LEE REV LIV TRUST	24548 SW QUARRYVIEW DR	WILSONVILLE	OR	97070
2S135AC05800 TUALATIN CITY OF	18880 SW MARTINAZZI AVE	TUALATIN	OR	97062
2S135AC11200 TUALATIN CITY OF	18880 SW MARTINAZZI AVE	TUALATIN	OR	97062
2S135AC11300 TUALATIN CITY OF	18880 SW MARTINAZZI AVE	TUALATIN	OR	97062
2S135AC15900 TUALATIN CITY OF	18880 SW MARTINAZZI AVE	TUALATIN	OR	97062

2S135AC16000 TUALATIN CITY OF	18880 SW MARTINAZZI AVE	TUALATIN	OR	97062
2S135AD12700 TUALATIN CITY OF	18880 SW MARTINAZZI AVE	TUALATIN	OR	97062
2S135BC02100 TUALATIN CITY OF	18880 SW MARTINAZZI AVE	TUALATIN	OR	97062
2S135BC02200 TUALATIN CITY OF	18880 SW MARTINAZZI AVE	TUALATIN	OR	97062
2S135BC02300 TUALATIN CITY OF	18880 SW MARTINAZZI AVE	TUALATIN	OR	97062
2S135BD05200 TUALATIN CITY OF	18880 SW MARTINAZZI AVE	TUALATIN	OR	97062
2S135BD05400 TUALATIN CITY OF	18880 SW MARTINAZZI AVE	TUALATIN	OR	97062
2S135BD07300 TUALATIN CITY OF	18880 SW MARTINAZZI AVE	TUALATIN	OR	97062
2S135BD07400 TUALATIN CITY OF	18880 SW MARTINAZZI AVE	TUALATIN	OR	97062
2S135BD11300 TUALATIN CITY OF	18880 SW MARTINAZZI AVE	TUALATIN	OR	97062
2S135BD11500 TUALATIN CITY OF	18880 SW MARTINAZZI AVE	TUALATIN	OR	97062
2S135D000107 TUALATIN CITY OF	18880 SW MARTINAZZI AVE	TUALATIN	OR	97062
2S135D000107 TOALATIN CITT OF 2S135D000109 TUALATIN HILLS CHRISTIAN CHURCH INC	23050 SW BOONES FERRY RD	TUALATIN	OR	97062
			OR	
2S135AC12000 TURNBULL BRENT D	9340 SW IOWA DR	TUALATIN		97062
2S135AD05200 TURNER BENJAMIN & PERKINS EMILY A	22745 SW VERMILLION DR	TUALATIN	OR	97062
2S135AD12300 VANDERBURG SUSAN B & VANDERBURG JOHN TIMOTHY REV TRUST & VANDERBURG JACQUELIN	21715 SW HEDGES DR	TUALATIN	OR	97062
2S135AC07300 VELAZQUEZ BRIAN A & VELAZQUEZ CHRISTINA RALSTON	9325 SW PALOUSE LN	TUALATIN	OR	97062
2S135AC01000 VETETO NANCY LIV TRUST	9220 SW STONO DR	TUALATIN	OR	97062
2S135BC02400 VICTORIA WOODS OWNERS COMMITTEE	PO BOX 1282	TUALATIN	OR	97062
2S135BD05000 VICTORIA WOODS OWNERS COMMITTEE	PO BOX 1282	TUALATIN	OR	97062
2S135BD05100 VICTORIA WOODS OWNERS COMMITTEE	PO BOX 1282	TUALATIN	OR	97062
2S135BD11400 VICTORIA MEADOWS HOA			OR	00000
2S135BD11600 VICTORIA MEADOWS HOA			OR	00000
2S135BD11700 VICTORIA MEADOWS HOA			OR	00000
2S135CA00300 VUKANOVICH MARK	23155 SW BOONES FERRY RD	TUALATIN	OR	97062
2S135AC02700 WADSWORTH ERIC & WADSWORTH WENDY	9265 SW STONO DR	TUALATIN	OR	97062
2S135AD08401 WASHINGTON COUNTY FACILITIES MGMT	169 N 1ST AVE #42	HILLSBORO	OR	97124
2S135AD07100 WEGENER RODNEY R	8882 SW STONO DR	TUALATIN	OR	97062
2S135AD05700 WELBORN RANDALL J & JULIE ANN WELBORN LIV TRUST	22885 SW VERMILLION DR	TUALATIN	OR	97062
2S135AD02200 WELCH RAYMOND P & WELCH PAMELA K	8575 SW MARICOPA DR	TUALATIN	OR	97062
2S135AD02100 WHEELER MARK TIMOTHY & WHEELER YIN TUN	8555 SW MARICOPA DR	TUALATIN	OR	97062
2S135AD09500 WHEELER TERRANCE J & WHEELER LINDA K	8745 SW STONO DR	TUALATIN	OR	97062
2S135BD06600 WHITE RYAN K & WHITE BRENNA R	22930 SW ERIO PL	TUALATIN	OR	97062
2S135BD01500 WHITT JASON & WHITT MELANIE	9745 SW IOWA DR	TUALATIN	OR	97062
2S135AD08400 WILLIAMS MEGANN E & WILLIAMS AUSTIN J	8830 SW STONO DR	TUALATIN	OR	97062
2S135D000108 WILLIAMS TOM K	9300 SW NORWOOD RD	TUALATIN	OR	97062
2S135AC03600 WILSON DAVID L & WILSON KAREN A	22750 SW 92ND PL	TUALATIN	OR	97062
2S135BD01900 WISE ROBERT C & WISE SUSAN M	9875 SW LUMBEE LN	TUALATIN	OR	97062
2S135AD14900 WISER BRIAN R & LIRA MARIA ALEJANDRA	22845 SW 89TH PL	TUALATIN	OR	97062
2S135BC00400 WISER THOMAS WAYNE & WISER DIANE MARIE	22750 SW MIAMI DR	TUALATIN	OR	97062
2S135AC16600 WONG JONATHAN D & WONG BETH J		TUALATIN	OR	97062
	9345 SW STONO DR			
2S135AC15700 WOODRUFF VIRGINIA C	22740 SW 93RD TER	TUALATIN	OR	97062
2S135AD09800 WOOLSEY RANDY M & WOOLSEY DONNA J	8775 SW STONO DR	TUALATIN	OR	97062
2S135AD08900 WORKMAN STEPHEN G & WORKMAN MARY B	8810 SW STONO DR	TUALATIN	OR	97062
2S135AD04500 YARNELL REV LIV TRUST	22620 SW 87TH PL	TUALATIN	OR	97062
2S135AC02200 YEE DONALD M & YEE PAMELA E	9105 SW STONO DR	TUALATIN	OR	97062
2S135AC05900 YOUNG REV TRUST	987 SOLANA CT	MOUNTAIN VIEW		94040
2S135AC12300 ZACHER BRIAN M & ZACHER MICHAELA F	9325 SW QUINAULT LN	TUALATIN	OR	97062



# Horizon Church Sanctuary

Transportation Impact Analysis

Tualatin, OR

Date:

May 1, 2024

Prepared for:

Ken Allen, Norwood Horizon Holdings LLC Glen Southerland, AKS Engineering & Forestry, LLC

Prepared by:

Myla Cross

Jennifer Danziger, PE



## **Table of Contents**

Executive Summary	4
Project Description Introduction Location Description Transit	5 5 5 7
Site Trips  Trip Generation  Trip Distribution	<b>9</b> 9 10
Traffic Volumes  Existing Conditions  Background Conditions  Buildout Conditions	<b>12</b> 12 12 12
Safety Analysis  Crash History Review  Sight Distance Evaluation  Warrant Analysis	16 16 16 17
Operational Analysis Intersection Capacity Analysis Performance Standards Delay & Capacity Analysis Queuing Analysis	18 18 18 18 19
Conclusions	20
Appendix	21



# List of Figures

Figure 1: Project Location (©Google Earth 2024)	6
Figure 2: Vicinity Map	8
Figure 3: Site Trip Distribution & Assignment	11
Figure 4: 2024 Existing Conditions	13
Figure 5: 2026 Background Conditions	14
Figure 6: 2026 Buildout Conditions	15

## **List of Tables**

Table 1: Vicinity Roadway Descriptions	6
Table 2: Study Intersection Descriptions	7
Table 3: Trip Generation Summary	9
Table 4: Capacity Analysis Summary	18
Table 5: 95 <sup>th</sup> Percentile Queueing Analysis Summary	19



## **Executive Summary**

- 1. The proposed Horizon Sanctuary will include the construction of a 19,268-square-foot building to be located on the Horizon Community Church and High School property in Tualatin, Oregon. A baseball field will be constructed in the southeast quadrant of the site. Additionally, a parking lot expansion is proposed, which will include the construction of 234 parking spaces (including 14 ADA spaces) to offset the loss of parking associated with future subdivision of the site.
- 2. The trip generation calculations show that the proposed development is estimated to generate 6 morning peak hour, 9 evening peak hour, 146 weekday, and 200 Sunday peak hour trips. Compared with the existing church uses a net increase of 2 morning peak hour, 3 evening peak hour, 52 weekday, and 72 Sunday peak hour trips is anticipated.
- 3. No significant trends or crash patterns were identified at any of the site accesses.
- 4. Sight distance requirements are met at all site accesses.
- 5. Preliminary traffic signal warrants are not expected to be met for any of the site accesses.
- 6. Left-turn lane warrants are not expected to be met for any the site accesses.
- 7. All study intersections are expected to operate within jurisdictional standards under all analysis scenarios.
- 8. Queuing analysis results show the 95th percentile queues at the site accesses are anticipated to provide adequate vehicle storage space that does not inhibit safe and expeditious travel under all scenarios.



## **Project Description**

## Introduction

The proposed Horizon Sanctuary will include the construction of a 19,268-square-foot building to be located on the Horizon Community Church and High School property in Tualatin, Oregon. A baseball field will be constructed in the southeast quadrant of the site. Additionally, a parking lot expansion is proposed, which will include the construction of 234 parking spaces (including 14 ADA spaces) to offset the loss of parking associated with future subdivision of the site.

Based on scoping coordination with the City of Tualatin and Washington County, it was determined that a full TIA would not be warranted, but rather a limited access and safety review that examines crash history, sight distance, and warrants at the three site driveways.

Detailed information on traffic counts, trip generation calculations, safety analyses, and level of service calculations are included in the appendix to this report.

## Location Description

The Horizon Campus is located on Tax Lot 2S135D 000106 and encompasses approximately 37.99 acres which has been annexed into the City of Tualatin. A portion of the tax lot, approximately 8.3 acres, is planned to be subdivided from the campus and developed with other uses.

The site currently includes an existing building and four modular classrooms that serve as the learning center, preschool, and high school facilities for the Horizon Christian School. Church services are currently held in the high school gymnasium, which has a capacity of approximately 660 seats for the service. The 800-seat Horizon Sanctuary would create a new building dedicated to the Church activities. Services would no longer be held in the gym.

The proposed baseball field will replace the existing field in the northwest corner of the property. The existing field will not be removed at this time but a portion of the field lies in Tax Lot 2S135D 000401 to the south. This property is approved for the Autumn Sunrise residential development and the baseball field will no longer be usable.

Three existing driveways serve the campus. The main access road connects to a driveway connecting with SW Boones Ferry Road and a driveway connection with SW Norwood Road. A third driveway serving the parking lot north of the access road also connects with SW Norwood Road. With redevelopment of the subdivided parcel, this access will no longer be available for church and school use.

Figure 1 presents an aerial image with the Horizon Christian Church property outlined in yellow. The location for the proposed Horizon Sanctuary building is outlined in red, the proposed parking is outlined in blue, and the proposed baseball field is outlined in aqua. The 8.3-acre portion of the site to be subdivided for future development is hatched in yellow. A site plan is included as an attachment to this memorandum.





Figure 1: Project Location (©Google Earth 2024)

## **Vicinity Streets**

The proposed development is expected to impact two roadways near the site. Table 1 provides a description of each of the vicinity roadways.

Table 1: Vicinity Roadway Descriptions

Street Name	Jurisdiction	Functional Classification	Cross- Section	Speed	Curbs & Sidewalks	On-Street Parking	Bicycle Facilities
CM/ Doones	City of Tualatin	Major Arterial		35 mph	Both Sides		Bike
SW Boones Ferry Road <sup>1</sup>	Washington Co.	Arterial (Major Arterial <sup>2</sup> )	3 Lanes	45 mph	Partial Both Sides	None	Lanes
SW Norwood Road	Washington Co.	Collector (Major Collector <sup>2</sup> )	2 Lanes	45 mph	Partial Both Sides	None	None

#### Notes:

- 1. SW Boones Ferry Road is under City jurisdiction north of SW Norwood Road and County jurisdiction south of SW Norwood Road.
- 2. City of Tualatin classification of road under County jurisdiction.



#### **Study Intersections**

Based on coordination with the City of Tualatin and Washington County staff, the three site accesses were identified for analysis. A summarized description of the study intersections is provided in Table 2.

**Table 2: Study Intersection Descriptions** 

Intersection		Geometry	Traffic Control	Phasing/Stopped Approaches
1	SW Boones Ferry Road & Main Site Access	Four-Legged <sup>1</sup>	Stop-Controlled	WB Stop-Controlled
2	SW Norwood Road & West Site Access <sup>2</sup>	Three-Legged	Stop-Controlled	NB Stop-Controlled
3	SW Norwood Road & East Site Access	Three-Legged	Stop-Controlled	NB Stop-Controlled

#### Notes:

## **Transit**

The project is located near one transit line that has stops within less than a one-quarter mile walking/biking distance of the site.

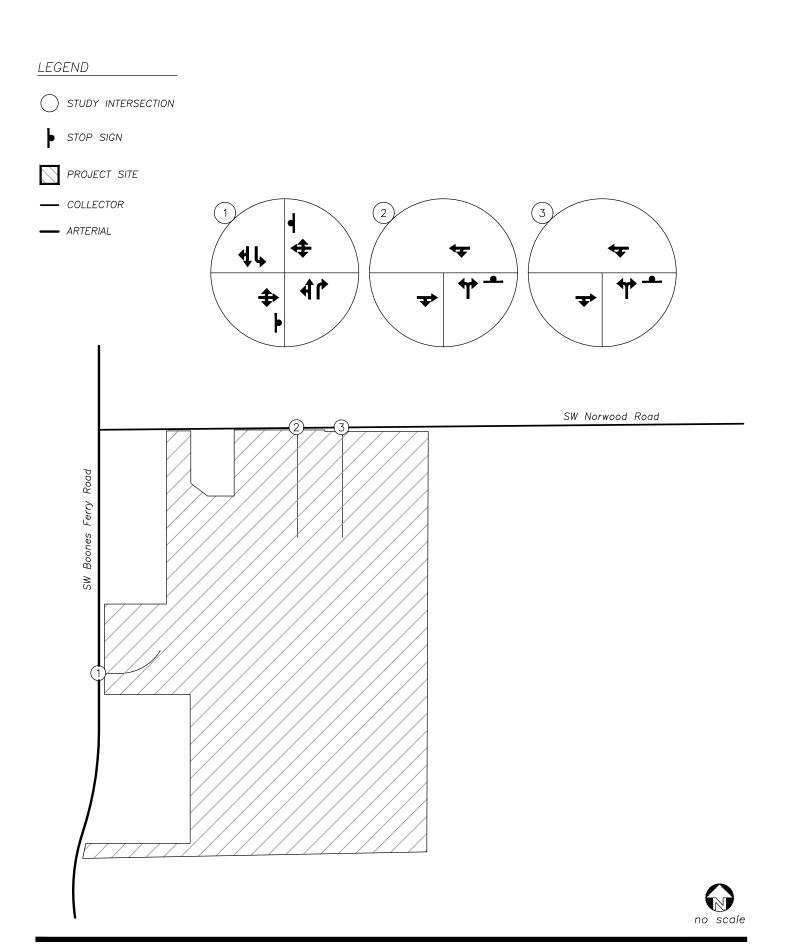
Route 96 – Tualatin/I-5 provides weekday rush-hour service between Commerce Circle and the Mohawk Park & Ride in Tualatin, and regular service between Mohawk Park & Ride and Portland City Center. Weekday service is scheduled from approximately 5:15 AM to 9:10 PM with headways of approximately 30 to 60 minutes. There is currently no weekend or holiday service. The nearest bus stops to the site are currently located just south of the intersection of SW Boones Ferry Road at SW Norwood Road.

A vicinity map showing the project site, vicinity streets, and study intersection configurations is shown in Figure 2.



<sup>1.</sup> West leg of intersection is a residential driveway.

<sup>2.</sup> When development of the subdivided portion of the church property occurs, this access will no longer be available for use by activities on the Horizon Campus.





4/17/2024

## **Site Trips**

## Trip Generation

To estimate trips that will be generated by the proposed development, a combination of traffic counts and trip rates from the Institute of Transportation Engineers (ITE) *Trip Generation Manual*<sup>†</sup> were used. City of Tualatin staff requested that trip generation estimates be prepared based on building size. An explanation of the trip generation methodology is provided below.

#### **Existing Condition**

The Horizon Christian Church currently holds services in the high school gym on campus. The 7,750-SF gym has a service capacity of approximately 660 seats. While the gym currently serves as the sanctuary for the church, it does not include an of the accessory spaces, such as offices and meeting rooms, that a church would typically include

Traffic counts at the three site accesses were collected on Sunday, March 10, 2024, from 10:00 AM to 11:30 AM. The peak traffic volumes entering and exiting were measured at 59 inbound and 69 outbound trips for a total of 128 peak hour trips. Using data from land-use code 560, *Church*, these Sunday peak hour volumes are estimated to be approximately equivalent to a 12,332-SF church. With an equivalent building size, trip generation for other church functions on the campus for the weekday peak hours and daily conditions could also be estimated. The results are summarized in Table 3.

**Table 3: Trip Generation Summary** 

ITE Code Intensity		Mc	rning   Hour		Ev	ening f Hour		Weekday	Sund	ay Peal	k Hour
		In	Out	Total	In	Out	Total	Trips	In	Out	Total
	Existing Condition										
Existing Traff	ic Counts	-	-	-	-	-	-	-	59	69	128
560 – Church (Equivalent)	12,332 SF <sup>1</sup>	2	2	4	3	3	6	94	61	67	128
	Proposed Condition										
560 – Church	19,268 SF	4	2	6	4	5	9	146	96	104	200
Net Cha	nge	2	0	2	1	2	3	52	35	37	72

#### Notes.

Using the equivalent building size, the existing church functions on campus are estimated to generate 4 morning peak hour, 6 evening peak hour, 94 weekday, and 128 Sunday peak hour trips.

<sup>&</sup>lt;sup>1</sup> Institute of Transportation Engineers (ITE), *Trip Generation Manual*, 11<sup>th</sup> Edition, 2021.



<sup>1.</sup> Based on the measured traffic counts, the traffic volumes for the services held in the Horizon Christian School gym are equivalent to a church of approximately 12,332 SF.

#### **Proposed Condition**

Data from land-use code 560, *Church*, was also used to estimate the proposed church trip generation based on the building size. The resulting trip generation estimates are summarized in Table 3.

Because the proposed baseball field will replace an existing field that can no longer be used, no additional trip generation will be created with this improvement.

The calculations show that the proposed development is estimated to generate 6 morning peak hour, 9 evening peak hour, 146 weekday, and 200 Sunday peak hour trips.

#### **Net Trip Increase**

The proposed development is estimated to result in a net increase of 2 morning peak hour, 3 evening peak hour, 52 weekday, and 72 Sunday peak hour trips.

Detailed trip generation calculations for both the existing and proposed church activities are included in the appendix.

## Trip Distribution

The directional distribution of site trips to and from the proposed site was estimated based on the locations of likely trip origins and destinations, locations of major transportation facilities in the site vicinity, and existing travel patterns at the study intersections.

The following trip distribution was estimated and used for analysis for inbound trips:

- Approximately 47 percent of site trips will travel from the south along SW Boones Ferry Road;
- Approximately 41 percent of site trips will travel from the north along SW Boones Ferry Road; and
- Approximately 12 percent of site trips will travel from the east along SW Norwood Road.

The following trip distribution was estimated and used for analysis for outbound trips:

- Approximately 46 percent of site trips will travel to the south along SW Boones Ferry Road;
- Approximately 47 percent of site trips will travel to the north along SW Boones Ferry Road; and
- Approximately 7 percent of site trips will travel to the east along SW Norwood Road.

The trip distribution and assignment for the total site trips generated during the Sunday peak hour is shown in Figure 3.

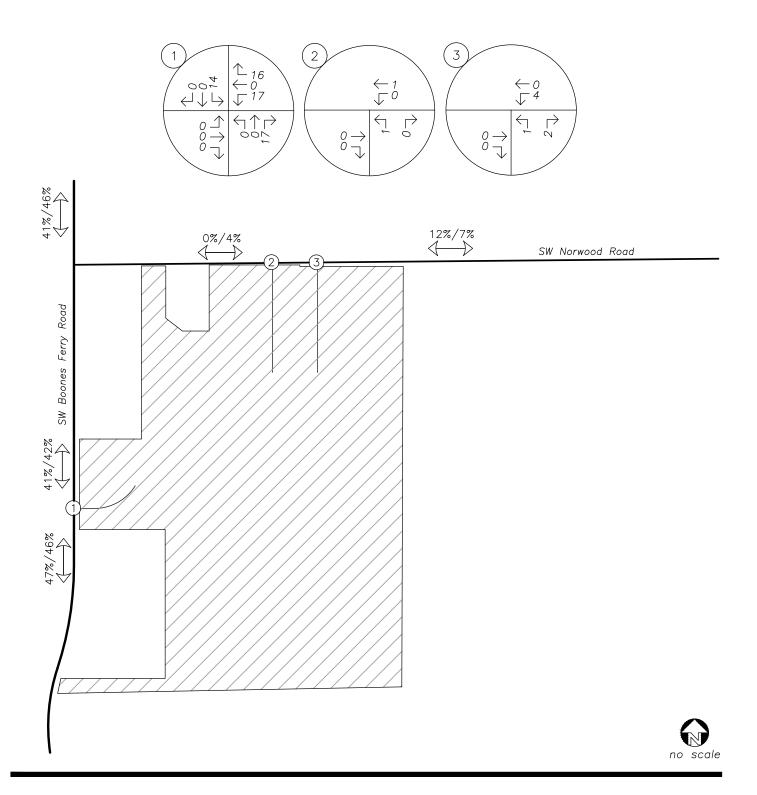


#### LEGEND

IN%/OUT% PERCENT OF PROJECT TRIPS

TRIP GENERATION					
IN OUT TOTAL					
AM	2	0	2		
PM	1	2	3		
SUN	35	37	72		

## SUNDAY PEAK HOUR





## **Traffic Volumes**

Given the low weekday activity associated with the church under both existing and future conditions, traffic volumes were only developed for the Sunday peak hour condition.

## **Existing Conditions**

Traffic counts were conducted at the study intersections on Sunday, March 10, 2024, from 10:00 AM to 11:30 AM. Data was used from each intersection's Sunday peak hour.

Figure 4 shows the resulting year 2024 existing traffic volumes.

## **Background Conditions**

To provide an analysis of the impact of the proposed development on the nearby transportation facilities, an estimate of future traffic volumes is required. For the general background growth, the annual growth rate of 2.0 percent per year over two years was applied to the year 2024 existing traffic volumes. In addition to the general growth, the following nearby developments are approved but were not yet constructed at the time of the traffic counts will be included as in-process traffic:

- Autumn Sunrise
- Plambeck Gardens

Figure 5 shows the resulting year 2026 background traffic volumes.

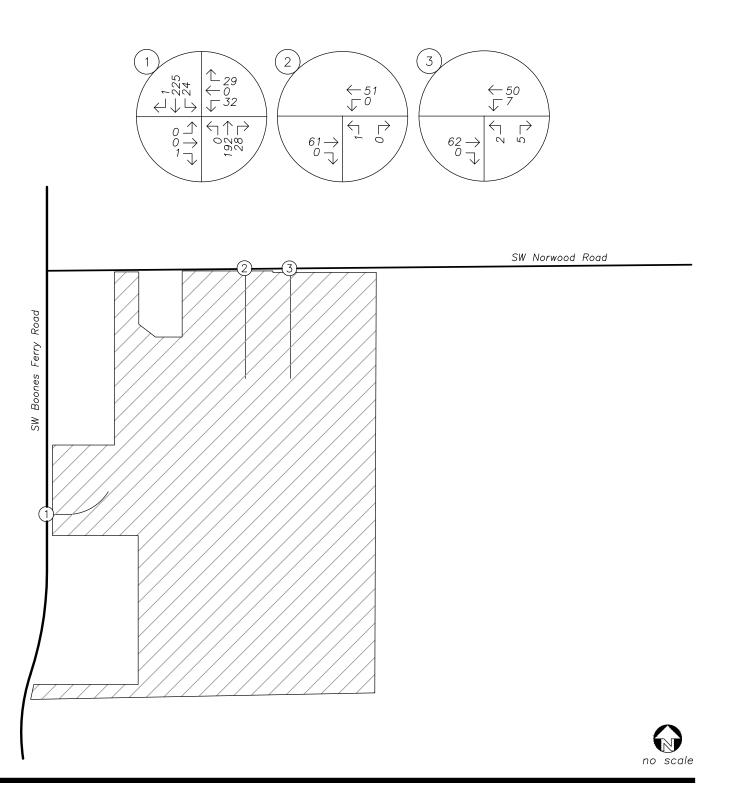
## **Buildout Conditions**

The net increase in Sunday peak hour trips described in the *Site Trips* section, was added to the year 2026 background volumes to obtain the expected year 2026 buildout conditions.

Figure 6 shows the resulting year 2026 buildout traffic volumes.

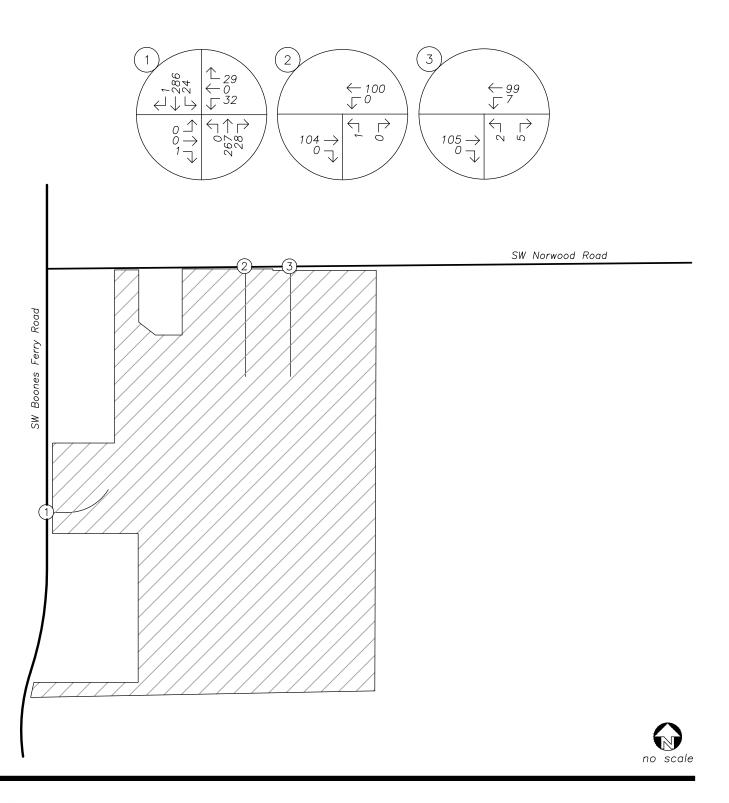


## EXISTING CONDITIONS



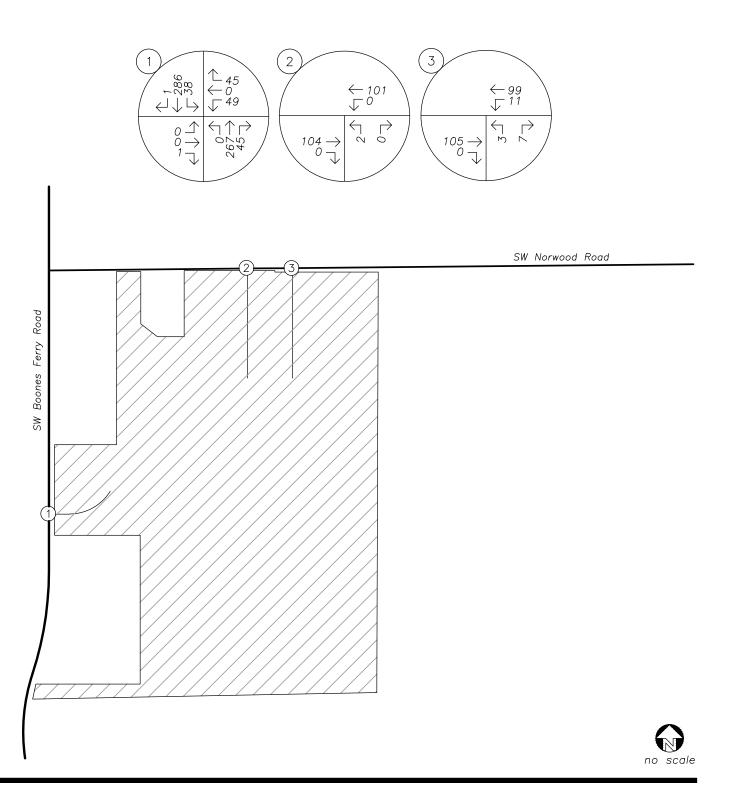


## BACKGROUND CONDITIONS





## **BUILDOUT CONDITIONS**





## **Safety Analysis**

## Crash History Review

Using data obtained from ODOT's Crash Data System, a review of approximately five years of the most recent available crash history (January 2018 through December 2022) was performed at the site access intersections. The crash data was evaluated based on the number of crashes, the type of collisions, and the severity of the collisions. Crash severity is based on injuries sustained by people involved in the crash, and includes five categories:

- Property Damage Only (PDO)
- Suspected Serious Injury (Injury C)
- Suspected Minor Injury (Injury B)

- Possible Injury (Injury A)
- Fatal Injury

Crash rates provide the ability to compare safety risks at different intersections by accounting for both the number of crashes that have occurred during the study period and the number of vehicles that typically travel through the intersection. Crash rates were calculated using the common assumption that traffic counted during the evening peak hour represents approximately 10 percent of the annual average daily traffic (AADT) at the intersection. Crash rates in excess of 1.00 crashes per million entering vehicles (CMEV) may be indicative of design deficiencies and therefore require a need for further investigation and possible mitigation.

One crash was reported at the main site access on SW Boones Ferry Road during the study period. The crash was occurred on Wednesday afternoon between 4:00 and 5:00 PM, which more likely correlates with school activity rather than church activity. It was reported as a turning collision, and resulted in property damage only (PDO). Neither of the site accesses on SW Norwood Road had any crashes reported during the study period.

Based on a review of the most recent five years of available crash data, no significant trends or crash patterns were identified at any of the site access intersections. No safety mitigation is recommended per the crash data analysis.

## Sight Distance Evaluation

A sight distance analysis was conducted at the three site access driveways. Both intersection sight distance (ISD) and stopping sight distance (SSD) were assessed. The ISD is an operational measure, intended to provide sufficient line of sight along the major street so that a driver could turn from the minor street without impeding traffic flow. The SSD is the minimum requirement to ensure safe operation of the roadway. Stopping sight distance allows an oncoming driver to see a hazard in the roadway, react, and come to a complete stop if necessary to avoid a collision. As long as the available intersection sight distance is at least equal to the minimum required stopping sight distance for the design speed of the roadway, adequate sight distance is available for safe operation of the intersection.

#### Sight Distance Measurements

Since all three site accesses are located on roads under Washington County jurisdiction, sight distance was measured at the proposed access locations as required by Development Code Section 501-8.5F., which requires



an eye height of 3.5 feet and an object height of 4.25 feet above the road and be assumed to be 10 feet from the near edge pavement to the front of a stopped vehicle, (actual measurement is taken from 15 feet from pavement edge.) Minimum intersection sight distance shall be equal to ten times the vehicles speed of the road, which is determined by the design speed, posted speed, or the 85th percentile speed.

#### **Available Sight Distance**

Both SW Boones Ferry Road and SW Norwood Road have posted speeds of 45 mph where the site accesses are located. Per Washington County code, the minimum sight distance is 450 feet and the required stopping sight distance is 360 feet. The following observations were made at the three site accesses:

- Site Access at SW Boones Ferry Road: Sight distance was measured to exceed 530 feet north and south of the site access which meets the minimum recommendation.
- West Site Access at SW Norwood Road: Sight distance was measured to exceed 500 feet east and west of the site access which meets the minimum recommendation.
- East Site Access at SW Norwood Road: Sight distance was measured to exceed 500 feet east and west of the site access which meets the minimum recommendation.

## Warrant Analysis

## **Preliminary Traffic Signal Warrants**

Preliminary traffic signal warrants were examined at the three site accesses to determine whether the installation of a new traffic signal will be warranted at these intersections upon completion of the proposed development. Methodologies were based on the *Manual on Uniform Traffic Control Devices*<sup>2</sup> (MUTCD). Warrant 1, Eight-Hour Vehicular Volumes, was evaluated based on the common assumption that traffic counted during the evening peak hour represents 10 percent of the average daily traffic (ADT) and that the 8<sup>th</sup> highest hour is 5.65 percent of the daily volume.

The 70 percent warrant for speeds of 40 mph or greater was analyzed due to the posted speeds of 45 mph along SW Boones Ferry Road and SW Norwood Road. Based on the preliminary analysis, traffic signal warrants are not expected to be met for the intersection. Accordingly, no signalization of the unsignalized study intersection is necessary or recommended.

#### **Left-turn Lane Warrants**

Left-turn lanes are not present on SW Norwood Road; therefore, left-turn lane warrants were examined at the existing site accesses on SW Norwood Road using the methodology outlined in the National Cooperative Highway Research Program Report (NCHRP) 457, published by the Transportation Research Board in 2001. These turn-lane warrants are evaluated based on the number of left-turning vehicles, the number of advancing and opposing vehicles, and the roadway travel speed.

Based on the analysis left-turn lane warrants are not met at the proposed site accesses along SW Norwood Road.

<sup>&</sup>lt;sup>2</sup> Federal Highway Administration, Manual on Uniform Traffic Control Devices, 11th Edition, 2023



## **Operational Analysis**

## Intersection Capacity Analysis

A capacity and delay analysis were conducted for each of the study intersections per the signalized and unsignalized intersection analysis methodologies in the *Highway Capacity Manual* (HCM)<sup>3</sup>. Intersections are generally evaluated based on the average control delay experienced by vehicles and are assigned a grade according to their operation. The level of service (LOS) of an intersection can range from LOS A, which indicates very little, or no delay experienced by vehicles, to LOS F, which indicates a high degree of congestion and delay. The volume-to-capacity (v/c) ratio is a measure that compares the traffic volumes (demand) against the available capacity of an intersection.

## Performance Standards

The following agency performance standards are applicable in the study area:

- The City of Tualatin requires minimum LOS E operations for unsignalized intersections.
- Washington County has a mobility target of 0.90 but a v/c ratio of 0.99 or less is acceptable.

## Delay & Capacity Analysis

The LOS, delay, and v/c results of the capacity analysis are shown in Table 4 for the Sunday peak hour.

**Table 4: Capacity Analysis Summary** 

Internation 9 Condition	Sunday Peak Hour				
Intersection & Condition	LOS	Delay (s)	V/C		
1. SW Boones Ferry Road & Main Site Access					
2024 Existing Conditions	В	13	0.15		
2026 Background Conditions	С	15	0.19		
2026 Buildout Conditions	С	18	0.30		
2. SW Norwood Roa	2. SW Norwood Road & West Site Access				
2024 Existing Conditions	Α	9	0.01		
2026 Background Conditions	Α	10	0.01		
2026 Buildout Conditions	Α	10	0.01		

<sup>&</sup>lt;sup>3</sup> Transportation Research Board, *Highway Capacity Manual 7<sup>th</sup> Edition*, 2022.



**Table 4: Capacity Analysis Summary** 

Interpostion 9 Condition	Sunday Peak Hour			
Intersection & Condition	LOS	Delay (s)	V/C	
3. SW Norwood Road & East Site Access				
2024 Existing Conditions	Α	9	0.01	
2026 Background Conditions	А	9	0.01	
2026 Buildout Conditions	А	9	0.02	

As shown, all site accesses are expected to operate within jurisdictional standards under all analysis scenarios.

## Queuing Analysis

An analysis of expected queuing was conducted for the study intersections. The 95<sup>th</sup> percentile queue lengths were estimated based on the same Synchro/SimTraffic simulations used for the delay calculations. The 95<sup>th</sup> percentile queue is a statistical measurement which indicates there is a 5 percent chance that the queue may exceed this length during the analysis period; however, given this is a probability, the 95<sup>th</sup> percentile queue length may theoretically never be met or observed in the field.

The 95<sup>th</sup> percentile queue lengths reported in the simulation are presented in Table 5 for the morning and evening peak hours. Reported queue lengths were rounded up to the nearest 25 feet, equivalent to an average vehicle length. Detailed queuing analysis reports are included in the appendix.

Table 5: 95th Percentile Queueing Analysis Summary

Intersection/Movement	Available Storage (ft)	2026 Background Queue (ft)	2026 Buildout Queue (ft)			
1. SW Boones Ferry Road & Main Site Access						
SB LTL	340	50	50			
NB RTL	125	25	-			
WB Approach	>500	50	75			
	2. SW Nor	wood Road & West Site Access				
NB Approach	>500	25	25			
WB Approach	150	-	-			
3. SW Norwood Road & East Site Access						
NB Approach	>500	50	50			
WB Approach	400	25	25			

Queuing analysis results show the 95th percentile queues at the site accesses are anticipated to provide adequate vehicle storage space that does not inhibit safe and expeditious travel under all scenarios.



## **Conclusions**

Key findings of this study include:

- No significant trends or crash patterns were identified at any of the site accesses.
- Sight distance requirements are met at all site accesses.
- Preliminary traffic signal warrants are not expected to be met for any of the site accesses.
- Left-turn lane warrants are not expected to be met for any the site accesses.
- All study intersections are expected to operate within jurisdictional standards under all analysis scenarios.
- Queuing analysis results show the 95th percentile queues at the site accesses are anticipated to provide adequate vehicle storage space that does not inhibit safe and expeditious travel under all scenarios.



# **Appendix**

- Site Plan
- Trip Generation Calculations
- Traffic Counts
- In-Process Trips
- Crash History Data
- Left-Turn Lane Warrant Analysis
- Preliminary Signal Warrant Analysis
- Definitions
- Synchro Reports
- Queuing Reports



#### **GENERAL NOTES:**

I. DEFERRED SUBMITTALS SHALL BE SUBMITTED TO THE ARCHITECT FOR REVIEW PER OSSC 106.3.4.2.

DEFERRED SUBMITTALS (BIDDER DESIGN)



DAVID BISSETT
S03.341.4445 davidb@dbaarch.com
www.DBAarch.com

#### KEY NOTES:

- NOTE: SOME NOTES DO NOT APPLY TO EACH SHEET
- (C) EXISTING STORM FACILITY
- (3C) PROPOSED SANCTUARY NEW 19,268 sq.ft.
- (5C) PROPOSED CENTRAL PARKING IIO SPACES
- 60 BREEZEWAY ALTERNATE COST
- (7C) RADIUS IMPROVEMENTS ALTERNATE COST
- (8C) EXISTING BLDG'S TO REMAIN

- (2C) EXISTING BUILDING TO REMAIN (48,565 sq.ft.)
- 40 NEW DRIVE LANE

- 9C) 20'x25' RESTROOM & CONCESSION
- (0) BLEACHERS & DUGOUT
- (10) 65'x200/ TRAINING FACILITY FUTURE
- (2) OPTIONAL 50'XIOO' TRAINING FACILITY -FUTURE (3) FUTURE DEVELOPMENT
- (4) LANDSCAPE QUAD AREA
- (5) EXISTING MODULAR CLASSROOM'S

HORIZON COMMUNITY CHURCH 23620 SW BOONES FERRY RG, TUALATIN, OR OVERALL SITE PLAN





Drown By Checked By
TA DB Nov. 30, 2023

A1.1

PARKING SUMMARY:

NEW SANCTUARY (200 BASED ON 800 SEATS) CURRENT MIDDLE SCHOOL EXTRA IOTAL 40 102 367 CURRENT SPACES REMOVED TOTAL 448 -191 257

NEW CENTRAL PARKING LOT

TOTAL PROVIDED

PERMIT SET

110



# TRIP GENERATION CALCULATIONS

Source: Trip Generation Manual, 11th Edition

Land Use: Church

Land Use Code: 560

Land Use Subcategory: All Sites

Setting/Location General Urban/Suburban

Variable: 1000 SF GFA

Trip Type: Vehicle

Formula Type: Rate

EXISTING: Variable Quantity: 12.332

## AM PEAK HOUR

Trip Rate: 0.32

	Enter	Exit	Total
Directional Split	62%	38%	
Trip Ends	2	2	4

## PM PEAK HOUR

Trip Rate: 0.49

	Enter	Exit	Total
Directional Split	44%	56%	
Trip Ends	3	3	6

## **WEEKDAY**

Trip Rate: 7.6

	Enter	Exit	Total
Directional Split	50%	50%	
Trip Ends	47	47	94

## SUNDAY PEAK HOUR

Trip Rate: 10.36

	Enter	Exit	Total
Directional Split	48%	52%	
Trip Ends	61	67	128



# TRIP GENERATION CALCULATIONS

Source: Trip Generation Manual, 11th Edition

Land Use: Church

Land Use Code: 560

Land Use Subcategory: All Sites

Setting/Location General Urban/Suburban

Variable: 1000 SF GFA

Trip Type: Vehicle

Formula Type: Rate

PROPOSED: Variable Quantity: 19.268

## AM PEAK HOUR

Trip Rate: 0.32

	Enter	Exit	Total
Directional Split	62%	38%	
Trip Ends	4	2	6

## PM PEAK HOUR

Trip Rate: 0.49

	Enter	Exit	Total
Directional Split	44%	56%	
Trip Ends	4	5	9

## **WEEKDAY**

Trip Rate: 7.6

	Enter	Exit	Total
Directional Split	50%	50%	
Trip Ends	73	73	146

## SUNDAY PEAK HOUR

Trip Rate: 10.36

	Enter	Exit	Total
Directional Split	48%	52%	
Trip Ends	96	104	200



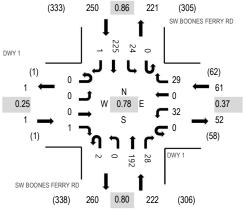
Location: 1 SW BOONES FERRY RD & DWY 1 AM

**Date:** Sunday, March 10, 2024 **Peak Hour:** 10:30 AM - 11:30 AM

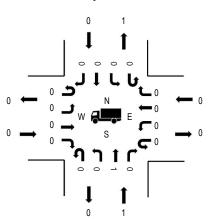
Peak 15-Minutes: 10:45 AM - 11:00 AM

## **Peak Hour**

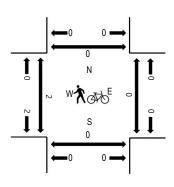
#### Motorized Vehicles



## **Heavy Vehicles**



## Pedestrians/Bicycles in Crosswalk



Note: Total study counts contained in parentheses.

	HV%	PHF
EB	0.0%	0.25
WB	0.0%	0.37
NB	0.5%	0.80
SB	0.0%	0.86
All	0.2%	0.78

## **Traffic Counts - Motorized Vehicles**

	Interval		Eastl	VY 1 bound			West	VY 1 bound			North	S FERRY bound			South	S FERRY bound			Rolling
	Start Time	U-Turn	Left	Thru	Right	U-Turn	Left	Thru	Right	U-Turn	Left	Thru	Right	U-Turn	Left	Thru	Right	Total	Hour
	10:00 AM	0	0	0	0	0	0	0	0	0	0	38	0	0	1	38	0	77	459
	10:15 AM	0	0	0	0	0	1	0	0	0	0	46	0	0	5	39	0	91	512
	10:30 AM	0	0	0	0	0	0	0	1	0	0	48	4	0	4	62	0	119	534
	10:45 AM	0	0	0	0	0	19	0	22	1	0	55	16	0	9	50	0	172	
	11:00 AM	0	0	0	1	0	11	0	6	0	0	53	7	0	9	42	1	130	
	11:15 AM	0	0	0	0	0	2	0	0	1	0	36	1	0	2	71	0	113	
C	Count Total	0	0	0	1	0	33	0	29	2	0	276	28	0	30	302	1	702	
	Peak Hour	0	0	0	1	0	32	0	29	2	0	192	28	0	24	225	1	534	

## Traffic Counts - Heavy Vehicles, Bicycles on Road, and Pedestrians/Bicycles in Crosswalk

Interval		Hea	avy Vehicle	es		Interval		Bicycle	es on Road	lway		Interval	Ped	destrians/E	Bicycles on	Crosswa	lk
Start Time	EB	NB	WB	SB	Total	Start Time	EB	NB	WB	SB	Total	Start Time	EB	NB	WB	SB	Total
10:00 AM	0	0	0	1	1	10:00 AM	0	0	0	0	0	10:00 AM	0	0	0	0	0
10:15 AM	0	1	0	0	1	10:15 AM	0	0	0	0	0	10:15 AM	3	0	0	0	3
10:30 AM	0	1	0	0	1	10:30 AM	0	0	0	0	0	10:30 AM	1	0	0	0	1
10:45 AM	0	0	0	0	0	10:45 AM	0	0	0	0	0	10:45 AM	1	0	0	0	1
11:00 AM	0	0	0	0	0	11:00 AM	0	0	0	0	0	11:00 AM	0	0	0	0	0
11:15 AM	0	0	0	0	0	11:15 AM	0	0	0	0	0	11:15 AM	0	0	0	0	0
Count Total	0	2	0	1	3	Count Total	0	0	0	0	0	Count Total	5	0	0	0	5
Peak Hour	0	1	0	0	1	Peak Hour	0	0	0	0	0	Peak Hour	2	0	0	0	2

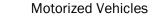


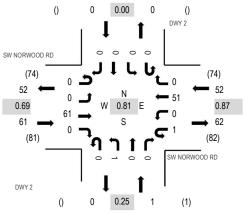
Location: 2 DWY 2 & SW NORWOOD RD AM

**Date:** Sunday, March 10, 2024 **Peak Hour:** 10:30 AM - 11:30 AM

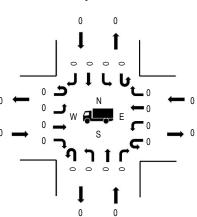
Peak 15-Minutes: 11:00 AM - 11:15 AM

## **Peak Hour**

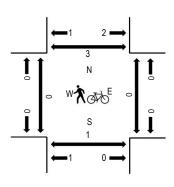




## **Heavy Vehicles**



## Pedestrians/Bicycles in Crosswalk



Note: Total study counts contained in parentheses.

	HV%	PHF
EB	0.0%	0.69
WB	0.0%	0.87
NB	0.0%	0.25
SB	0.0%	0.00
All	0.0%	0.81

#### **Traffic Counts - Motorized Vehicles**

Interval	S		WOOD R	D	9		WOOD R	RD		DW North	Y 2 bound			DW South	Y 2 nbound			Rolling
Start Time	U-Turn	Left	Thru	Right	U-Turn	Left	Thru	Right	U-Turn	Left	Thru	Right	U-Turn	Left	Thru	Right	Total	Hour
10:00 AM	0	0	11	0	0	0	9	0	0	0	0	0	0	0	0	0	20	95
10:15 AM	0	0	9	0	0	0	13	0	0	0	0	0	0	0	0	0	22	110
10:30 AM	0	0	10	0	0	0	12	0	0	0	0	0	0	0	0	0	22	114
10:45 AM	0	0	16	0	1	0	14	0	0	0	0	0	0	0	0	0	31	
11:00 AM	0	0	22	0	0	0	12	0	0	1	0	0	0	0	0	0	35	
11:15 AM	0	0	13	0	0	0	13	0	0	0	0	0	0	0	0	0	26	
Count Total	0	0	81	0	1	0	73	0	0	1	0	0	0	0	0	0	156	
Peak Hour	0	0	61	0	1	0	51	0	0	1	0	0	0	0	0	0	114	

## Traffic Counts - Heavy Vehicles, Bicycles on Road, and Pedestrians/Bicycles in Crosswalk

Interval		Hea	avy Vehicle	es		Interval		Bicycle	es on Road	lway		Interval	Pe	destrians/E	Bicycles on	Crosswa	lk
Start Time	EB	NB	WB	SB	Total	Start Time	EB	NB	WB	SB	Total	Start Time	EB	NB	WB	SB	Total
10:00 AM	0	0	0	0	0	10:00 AM	0	0	0	0	0	10:00 AM	0	0	0	2	2
10:15 AM	0	0	0	0	0	10:15 AM	0	0	0	0	0	10:15 AM	0	0	0	0	0
10:30 AM	0	0	0	0	0	10:30 AM	0	0	0	0	0	10:30 AM	0	1	0	0	1
10:45 AM	0	0	0	0	0	10:45 AM	0	0	0	0	0	10:45 AM	0	0	0	1	1
11:00 AM	0	0	0	0	0	11:00 AM	0	0	0	0	0	11:00 AM	0	0	0	0	0
11:15 AM	0	0	0	0	0	11:15 AM	0	0	0	0	0	11:15 AM	0	0	0	2	2
Count Total	0	0	0	0	0	Count Total	0	0	0	0	0	Count Total	0	1	0	5	6
Peak Hour	0	0	0	0	0	Peak Hour	0	0	0	0	0	Peak Hour	0	1	0	3	4



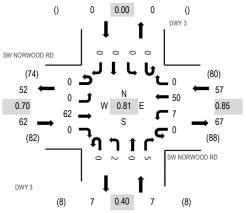
Location: 3 DWY 3 & SW NORWOOD RD AM

**Date:** Sunday, March 10, 2024 **Peak Hour:** 10:30 AM - 11:30 AM

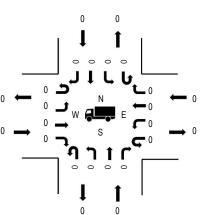
Peak 15-Minutes: 10:45 AM - 11:00 AM

## **Peak Hour**

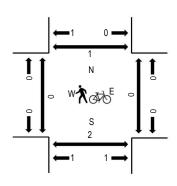
## Motorized Vehicles



## **Heavy Vehicles**



## Pedestrians/Bicycles in Crosswalk



Note: Total study counts contained in parentheses.

	HV%	PHF
EB	0.0%	0.70
WB	0.0%	0.85
NB	0.0%	0.40
SB	0.0%	0.00
All	0.0%	0.81

## **Traffic Counts - Motorized Vehicles**

Interval				WOOD R	RD			/Y 3 nbound				/Y 3 nbound			Rolling			
Start Time	U-Turn	Left	Thru	Right	U-Turn	Left	Thru	Right	U-Turn	Left	Thru	Right	U-Turn	Left	Thru	Right	Total	Hour
10:00 AM	0	0	11	0	0	0	9	0	0	0	0	0	0	0	0	0	20	107
10:15 AM	0	0	9	0	0	1	13	0	0	0	0	1	0	0	0	0	24	124
10:30 AM	0	0	10	0	0	2	12	0	0	0	0	0	0	0	0	0	24	126
10:45 AM	0	0	17	0	0	3	14	0	0	1	0	4	0	0	0	0	39	
11:00 AM	0	0	22	0	0	2	11	0	0	1	0	1	0	0	0	0	37	
11:15 AM	0	0	13	0	0	0	13	0	0	0	0	0	0	0	0	0	26	
Count Total	0	0	82	0	0	8	72	0	0	2	0	6	0	0	0	0	170	
Peak Hour	0	0	62	0	0	7	50	0	0	2	0	5	0	0	0	0	126	

## Traffic Counts - Heavy Vehicles, Bicycles on Road, and Pedestrians/Bicycles in Crosswalk

Interval		Hea	avy Vehicle	es		Interval		Bicycle	es on Road	lway		Interval	Ped	destrians/E	Bicycles on	Crosswa	lk
Start Time	EB	NB	WB	SB	Total	Start Time	EB	NB	WB	SB	Total	Start Time	EB	NB	WB	SB	Total
10:00 AM	0	0	0	0	0	10:00 AM	0	0	0	0	0	10:00 AM	0	0	0	0	0
10:15 AM	0	0	0	0	0	10:15 AM	0	0	0	0	0	10:15 AM	0	0	0	0	0
10:30 AM	0	0	0	0	0	10:30 AM	0	0	0	0	0	10:30 AM	0	2	0	0	2
10:45 AM	0	0	0	0	0	10:45 AM	0	0	0	0	0	10:45 AM	0	0	0	1	1
11:00 AM	0	0	0	0	0	11:00 AM	0	0	0	0	0	11:00 AM	0	0	0	0	0
11:15 AM	0	0	0	0	0	11:15 AM	0	0	0	0	0	11:15 AM	0	0	0	0	0
Count Total	0	0	0	0	0	Count Total	0	0	0	0	0	Count Total	0	2	0	1	3
Peak Hour	0	0	0	0	0	Peak Hour	0	0	0	0	0	Peak Hour	0	2	0	1	3

**In-Process Trips: Sunday Estimates** 

ITE Code	Into	ensity	Sunda	y (10:30-11:	30 AM)	Daily
TTE Code	iiice	Hisity	In	Out	Total	Trips
	Autumn Sเ	ınrise				
210 - Single-Family Detached Housing	320	<b>Dwelling Units</b>	111	138	249	2714
215 - Single-Family Attached Housing	80	<b>Dwelling Units</b>	23	29	52	574
Total	400		134	167	301	3288
	Plambeck G	ardens				
223 - Affordable Housing	116	<b>Dwelling Units</b>	31	49	80	1096

TRANSPORTATION DATA SECTION - CRASH ANAYLYSIS AND REPORTING UNIT

URBAN NON-SYSTEM CRASH LISTING

CITY OF TUALATIN, WASHINGTON COUNTY

#### BOONES FERRY RD and Intersectional Crashes at BOONES FERRY RD, City of Tualatin, Washington County, 01/01/2018 to 12/31/2022

Page: 45

95 - 99 of 200 Crash records shown.

S D M																			
	S W DATE	CLASS	CITY STREET		INT-TYPE					SPCL USE									
INVEST E A U I		DIST	FIRST STREET	RD CHAR		INT-REL	OFFRD	WTHR	CRASH	TRLR QTY	MOVE			А	S				
RD DPT E L G N	H R TIME	FROM	SECOND STREET	DIRECT	LEGS	TRAF-	RNDBT	SURF	COLL	OWNER	FROM	PRTC	INJ	G	E LICNS	S PED			
UNLOC? D C S V	L K LAT	LONG	LRS	LOCTN	(#LANES)	CONTL	DRVWY	LIGHT	SVRTY	V# TYPE	TO	P# TYPE	SVRTY	E	X RES	LOC	ERROR	ACT EVENT	CAUSE
04164 N N N N	11/13/2020	16	SW BOONES FERRY RD	INTER	3-LEG	N	N	RAIN	ANGL-OTH	01 NONE 9	STRGHT								02,03
NONE	FR	θ	SW NORWOOD RD	CN		STOP SIGN	N	WET	TURN	N/A	S-N							000	00
N	<del>6A</del>			02	θ		N	DARK	PDO	PSNGR CAR		01 DRVR	NONE	00	<del>Unk UNK</del>		000	000	00
N	45 21 13.2	5 -122 46 29.07													UNK				
		<del>29.07</del>								02 NONE 9	TURN-L								
										N/A	E-S							000	00
										PSNGR CAR		01 DRVR	NONE	00	Unk UNK		000	000	00
															UNK				
04196 N N N N	N N 10/06/2021	16	SW BOONES FERRY RD	ALLEY		N	N	CLD	ANGL-OTH	01 NONE 9	TURN-L								02
STATE	WE	565	SW NORWOOD RD	S	(NONE)	UNKNOWN	N	WET	TURN	N/A	E -S							018	00
N	<b>4</b> P			08			N	DAY	PDO	PSNGR CAR		01 DRVR	NONE	00	Unk UNK		000	000	00
N	45 21 3.95				(02)										UNK				
		29.05								02 NONE 9	STRGHT								
										N/A	S -N							000	00
										PSNGR CAR		01 DRVR	NONE	00			000	000	00
															UNK				
05839 N N N N	10/29/2018	<del>16</del>	SW BOONES FERRY RD	STRCHT		N	N	CLD	S-1STOP	01 NONE 9	STRGHT								<del>29</del>
NONE	₩ <del>O</del>	<del>115</del>	SW NORWOOD RD	N	(NONE)	UNKNOWN	N	WET	REAR	N/A	N -S							000	00
N	<del>3P</del>			<del>08</del>			N	Đ <del>AY</del>	<del>PDO</del>	PSNGR CAR		01 DRVR	NONE	00	<del>Unk UNK</del>		000	000	00
И	45 21 14.63	1 -122 46 29.08			(02)										UNK				
		25.00								02 NONE 9	STOP								
										N/A	N-S							<del>011</del>	00
										PSNGR CAR		01 DRVR	NONE	00	Unk UNK UNK		000	000	00
02675 N N N N	07/09/2021	<del>16</del>	SW BOONES FERRY RD	STRCHT		¥	<del>N</del>	CLR	S-1STOP	01 NONE 9	STRCHT				OWN				<del>29</del>
					(MONE)													0.00	
NONE	FR	<del>25</del>	SW NORWOOD RD	Ş	(NONE)	UNKNOWN	N	DRY	REAR	N/A	S-N							000	<del>00</del>
N	4 <del>P</del>			<del>06</del>			N	DAY	PDO	PSNGR CAR		01 DRVR	NONE	00	Unk UNK		000	000	00
N	45 21 12.7	7 <del>-122 46</del> <del>29.06</del>			(02)										UNK				
										02 NONE 9	STOP								
										N/A	S-N	0.0		0				011	00
										PSNGR CAR		01 DRVR	NONE	00	Unk UNK UNK		000	000	00
00560 N Y N N	01/27/2020	16	SW BOONES FERRY RD	STRCHT		N	¥	CLR	FIX OBJ	01 NONE 0	STRCHT							053,121	10
NO RPT	MO	410	SW NORWOOD RD	S	(NONE)	UNKNOWN	N	WET	FIX	PRVTE	S-N							000 053,121	00
¥	<del>2A</del>			00			N	DLIT	INJ	PSNGR CAR		01 DRVR	INJC	48	M OR-Y		081	000	<del>10</del>
N	45 21 9.07				(02)										OR<25	5			
		29.02																	

TRANSPORTATION DATA SECTION - CRASH ANAYLYSIS AND REPORTING UNIT

URBAN NON-SYSTEM CRASH LISTING

CITY OF TUALATIN, WASHINGTON COUNTY

#### NORWOOD RD and Intersectional Crashes at NORWOOD RD, City of Tualatin, Washington County, 01/01/2018 to 12/31/2022

1 - 3 of 3 Crash records shown.

	S D M																			
SER#	P R J S	W DATE	CLASS	CITY STREET		INT-TYPE					SPCL USE									
INVEST	E A U I C	O DAY	DIST	FIRST STREET	RD CHAR	(MEDIAN)	INT-REL	OFFRD	WTHR	CRASH	TRLR QTY	MOVE			A	S				
RD DPT	E L G N H	R TIME	FROM	SECOND STREET	DIRECT	LEGS	TRAF-	RNDBT	SURF	COLL	OWNER	FROM	PRTC	INJ	G	E LICNS	PED			
UNLOC?	DCSVL	K LAT	LONG	LRS	LOCTN	(#LANES)	CONTL	DRVWY	LIGHT	SVRTY	V# TYPE	TO	P# TYPE	SVRTY	E	X RES	LOC	ERROR	ACT EVENT	CAUSE
04147	Y Y N N N	N 11/11/2020	16	SW BOONES FERRY RD	INTER	3-LEG	N	N	CLR	ANGL-STP	01 NONE 9	TURN-R								30,08
CITY		WE	0	SW NORWOOD RD	E		UNKNOWN	N	DRY	TURN	N/A	S-E							000	00
N		<del>1P</del>			<del>06</del>	Đ		N	DAY	PDO	PSNGR CAR		01 DRVR	NONE	<del>00</del> U	nk UNK		000	000	00
N		45 21 13.2														UNK				
			<del>29.07</del>								02 NONE 9	STOP								
											N/A	<del>SIOP</del> E-W							011	00
											PSNGR CAR	- W	01 DRVR	NONE	00 H	nk UNK		000	000	00
																UNK				
04164	N N N	11/13/2020	<del>16</del>	SW BOONES FERRY RD	INTER	3-LEG	N	N	RAIN	ANGL-OTH	01 NONE 9	STRGHT								02,03
NONE		FR	0	SW NORWOOD RD	CN		STOP SIGN	N	WET	TURN	N/A	S-N							000	00
N		<del>6A</del>			<del>02</del>	0		N	DARK	PDO	PSNGR CAR		01 DRVR	NONE	<del>00</del> U	nk UNK		000	000	00
N		45 21 13.2														UNK				
			<del>29.07</del>								02 NONE 9	TURN-L								
											N/A	E-S							000	00
											PSNGR CAR	E 5	01 DRVR	NONE	00 H	nk UNK		000	000	00
											T DIVOIT OTH		01 211111	110112		UNK				
03705	N N N	10/11/2020	<del>17</del>	SW NORWOOD RD	STRGHT		N	¥	RAIN	FIX OBJ	01 NONE 0	STRGHT							079,002	<del>27</del>
CITY		SU	50	SW 89TH AVE	M	(NONE)	UNKNOWN	И	WET	FIX	PRVTE	E −W							000 079	00
¥		11A			05			N	DAY	<del>INJ</del>	PSNGR CAR		01 DRVR	INJB	55 F	OR-Y		016,081	038	<del>27</del>
N		45 21 13.3	1 -122 46			(02)										OR<25		,		
			<del>10.63</del>								0.0									
											01 NONE 0	STRCHT							000 070	0.0
											<del>PRVTE</del> <del>PSNGR CAR</del>	<del>E −W</del>	0.0 David	TNT T7	E0 14	,		000	000 079	<del>00</del>
											PSNGK CAR		02 PSNG	INJA	59 M	•		000	000 002	00



# Left-Turn Lane Warrant Analysis

Project: Horizon Church Sanctuary

Intersection: SW Norwood Road & West Access No left turns NA

Date: 5/1/2024

Scenario: 2026 Buildout Conditions Sunday Peak Hour

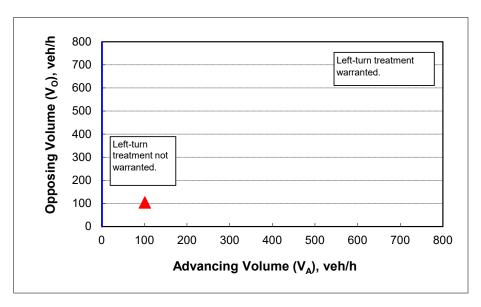
## 2-lane roadway (English)

#### **INPUT**

Variable	Value
85 <sup>th</sup> percentile speed, mph:	45
Percent of left-turns in advancing volume (V <sub>A</sub> ), %:	0%
Left turns in advancing volume (V <sub>A</sub> ), veh/h:	0
Advancing volume (V <sub>A</sub> ), veh/h:	101
Opposing volume ( $V_O$ ), veh/h:	104

#### OUTPUT

Variable	Value			
Limiting advancing volume (V <sub>A</sub> ), veh/h:	#DIV/0!			
Guidance for determining the need for a major-road left-turn bay:				
#DIV/0!				



#### **CALIBRATION CONSTANTS**

Variable	Value
Average time for making left-turn, s:	3.0
Critical headway, s:	5.0
Average time for left-turn vehicle to clear the advancing lane, s:	1.9



# Left-Turn Lane Warrant Analysis

Project: Horizon Church Sanctuary
Intersection: SW Norwood Road & East Access

Date: 5/1/2024

Scenario: 2026 Buildout Conditions Sunday Peak Hour

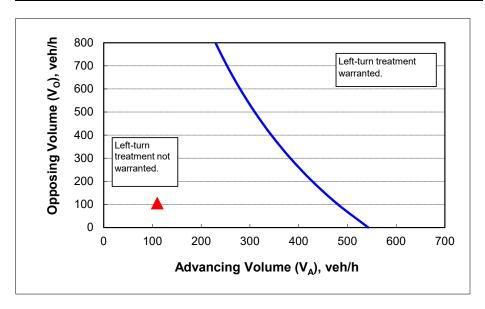
## 2-lane roadway (English)

#### **INPUT**

Variable	Value
85 <sup>th</sup> percentile speed, mph:	45
Percent of left-turns in advancing volume (V <sub>A</sub> ), %:	10%
Left turns in advancing volume (V <sub>A</sub> ), veh/h:	11
Advancing volume (V <sub>A</sub> ), veh/h:	110
Opposing volume (V <sub>O</sub> ), veh/h:	105

#### **OUTPUT**

Variable	Value		
Limiting advancing volume (V <sub>A</sub> ), veh/h:	478		
Guidance for determining the need for a major-road left-turn bay:			
Left-turn treatment NOT warranted.			



#### **CALIBRATION CONSTANTS**

Variable	Value
Average time for making left-turn, s:	3.0
Critical headway, s:	5.0
Average time for left-turn vehicle to clear the advancing lane, s:	1.9

# Traffic Signal Warrant Analysis

Project: Horizon Church Sanctuary

Date: 5/1/2024

Scenario: 2026 Buildout Conditions Sunday Peak Hour

Major Street: SW Boones Ferry Road Minor Street: Main Site Access

Number of Lanes: 1 Number of Lanes: 1

PM Peak Hour Volumes: PM Peak Hour Volumes: 95

#### Warrant Used:

100 percent of standard warrants used

X 70 percent of standard warrants used due to 85th percentile speed in excess of 40 mph or isolated community with population less than 10,000.

	f Lanes for Moving n Each Approach:	ADT on l (total of both	Major St. approaches)	ADT on Minor St. (higher-volume approach)		
WARRANT 1, CONDITION A		100%	70%	100%	70%	
Major St.	Minor St.	<u>Warrants</u>	<u>Warrants</u>	<u>Warrants</u>	<u>Warrants</u>	
1	1	8,850	6,200	2,650	1,850	
2 or more	1	10,600	7,400	2,650	1,850	
2 or more	2 or more	10,600	7,400	3,550	2,500	
1	2 or more	8,850	6,200	3,550	2,500	
WARRANT 1, CONDITION B						
1	1	13,300	9,300	1,350	950	
2 or more	1	15,900	11,100	1,350	950	
2 or more	2 or more	15,900	11,100	1,750	1,250	
1	2 or more	13,300	9,300	1,750	1,250	

Note: ADT volumes assume 8th highest hour is 5.6% of the daily volume

	Approach Volumes	Minimum Volumes	Is Signal Warrant Met?
Warrant 1			
Condition A: Minimum Vehicular Volun	ne		
Major Street	6,370	6,200	
Minor Street*	950	1,850	No
Condition B: Interruption of Continuous	s Traffic		
Major Street	6,370	9,300	
Minor Street*	950	950	No
Combination Warrant			
Major Street	6,370	7,440	
Minor Street*	950	1,480	No

Note: Minor street right-turning traffic volumes reduced by 25%.



# Traffic Signal Warrant Analysis

Project: Horizon Church Sanctuary

Date: 5/1/2024

Scenario: 2026 Buildout Conditions Sunday Peak Hour

Major Street: SW Norwood Road Minor Street: West Site Access

Number of Lanes: 1 Number of Lanes: 1

PM Peak
Hour Volumes:

PM Peak
Hour Volumes:
205

#### Warrant Used:

100 percent of standard warrants used

X 70 percent of standard warrants used due to 85th percentile speed in excess of 40 mph or isolated community with population less than 10,000.

	f Lanes for Moving n Each Approach:		Major St. approaches)	ADT on Minor St. (higher-volume approach)		
Traine of	т Еаоп Арргоаоп.	(total of both	арргоаопоз	(Higher-volume approach)		
WARRANT 1, CO	<u>ONDITION A</u>	100%	70%	100%	70%	
<u>Major St.</u>	Minor St.	<u>Warrants</u>	<u>Warrants</u>	<u>Warrants</u>	<u>Warrants</u>	
1	1	8,850	6,200	2,650	1,850	
2 or more	1	10,600	7,400	2,650	1,850	
2 or more	2 or more	10,600	7,400	3,550	2,500	
1	2 or more	8,850	6,200	3,550	2,500	
WARRANT 1, CO	ONDITION B					
1	1	13,300	9,300	1,350	950	
2 or more	1	15,900	11,100	1,350	950	
2 or more	2 or more	15,900	11,100	1,750	1,250	
1	2 or more	13,300	9,300	1,750	1,250	

Note: ADT volumes assume 8th highest hour is 5.6% of the daily volume

	Approach Volumes	Minimum Volumes	Is Signal Warrant Met?
14/2 4	Volumes	Volumes	vvairant iviet:
Warrant 1			
Condition A: Minimum Vehicular Volu	me		
Major Street	2,050	6,200	
Minor Street*	20	1,850	No
Condition B: Interruption of Continuou			
Major Street	2,050	9,300	
Minor Street*	20	950	No
Combination Warrant			
Major Street	2,050	7,440	
Minor Street*	20	1,480	No

Note: Minor street right-turning traffic volumes reduced by 25%.



# Traffic Signal Warrant Analysis

Project: Horizon Church Sanctuary

Date: 5/1/2024

Scenario: 2026 Buildout Conditions Sunday Peak Hour

Major Street: SW Norwood Road Minor Street: East Site Access

Number of Lanes: 1 Number of Lanes: 1

PM Peak Hour Volumes: PM Peak Hour Volumes: 10

#### Warrant Used:

100 percent of standard warrants used

X 70 percent of standard warrants used due to 85th percentile speed in excess of 40 mph or isolated community with population less than 10,000.

	f Lanes for Moving n Each Approach:	ADT on l (total of both	Major St. approaches)	ADT on Minor St. (higher-volume approach)		
WARRANT 1, CONDITION A		100%	70%	100%	70%	
Major St.	Minor St.	<u>Warrants</u>	<u>Warrants</u>	<u>Warrants</u>	<u>Warrants</u>	
1	1	8,850	6,200	2,650	1,850	
2 or more	1	10,600	7,400	2,650	1,850	
2 or more	2 or more	10,600	7,400	3,550	2,500	
1	2 or more	8,850	6,200	3,550	2,500	
WARRANT 1, CONDITION B						
1	1	13,300	9,300	1,350	950	
2 or more	1	15,900	11,100	1,350	950	
2 or more	2 or more	15,900	11,100	1,750	1,250	
1	2 or more	13,300	9,300	1,750	1,250	

Note: ADT volumes assume 8th highest hour is 5.6% of the daily volume

	Approach Volumes	Minimum Volumes	Is Signal Warrant Met?
Warrant 1			
Condition A: Minimum Vehicular Volume	е		
Major Street	2,150	6,200	
Minor Street*	100	1,850	No
Condition B: Interruption of Continuous	Traffic		
Major Street	2,150	9,300	
Minor Street*	100	950	No
Combination Warrant			
Major Street	2,150	7,440	
Minor Street*	100	1,480	No

Note: Minor street right-turning traffic volumes reduced by 25%.





## **Level of Service Definitions**

Level of service is used to describe the quality of traffic flow. Levels of service A to C are considered good, and rural roads are usually designed for level of service C. Urban streets and signalized intersections are typically designed for level of service D. Level of service E is considered to be the limit of acceptable delay. For unsignalized intersections, level of service E is generally considered acceptable. Here is a more complete description of levels of service:

- Level of service A: Very low delay at intersections, with all traffic signal cycles clearing and no vehicles waiting through more than one signal cycle. On highways, low volume and high speeds, with speeds not restricted by other vehicles.
- Level of service B: Operating speeds beginning to be affected by other traffic; short traffic delays at intersections. Higher average intersection delay than for level of service A resulting from more vehicles stopping.
- Level of service C: Operating speeds and maneuverability closely controlled by other traffic; higher delays at intersections than for level of service B due to a significant number of vehicles stopping. Not all signal cycles clear the waiting vehicles. This is the recommended design standard for rural highways.
- Level of service D: Tolerable operating speeds; long traffic delays occur at intersections. The influence of congestion is noticeable. At traffic signals many vehicles stop, and the proportion of vehicles not stopping declines. The number of signal cycle failures, for which vehicles must wait through more than one signal cycle, are noticeable. This is typically the design level for urban signalized intersections.
- Level of service E: Restricted speeds, very long traffic delays at traffic signals, and traffic volumes near capacity. Flow is unstable so that any interruption, no matter how minor, will cause queues to form and service to deteriorate to level of service F. Traffic signal cycle failures are frequent occurrences. For unsignalized intersections, level of service E or better is generally considered acceptable.
- Level of service F: Extreme delays, resulting in long queues which may interfere with other traffic movements. There may be stoppages of long duration, and speeds may drop to zero. There may be frequent signal cycle failures. Level of service F will typically result when vehicle arrival rates are greater than capacity. It is considered unacceptable by most drivers.



# Level of Service Criteria For Signalized Intersections

Level of Service (LOS)	Control Delay per Vehicle (Seconds)
А	<10
В	10-20
С	20-35
D	35-55
E	55-80
F	>80

# Level of Service Criteria For Unsignalized Intersections

Level of Service (LOS)	Control Delay per Vehicle (Seconds)
А	<10
В	10-15
С	15-25
D	25-35
E	35-50
F	>50

Intersection												
Int Delay, s/veh	1.9											
		EDT	EDD	\\/DI	WDT	WDD	NDI	NDT	NDD	CDI	CDT	CDD
Movement	EBL	EBT	EBR	WBL	WBT	WBR	NBL	NBT	NBR	SBL	SBT	SBR
Lane Configurations	0	4	1	20	4	20	۸	4	7	7	<b>\$</b>	4
Traffic Vol, veh/h	0	0	1	32	0	29	0	192	28	24	225	1
Future Vol, veh/h	0	0	1 0	32	0	29	0	192	28	24	225	1
Conflicting Peds, #/hr	0	0		0	0	0	0	0	0	0	0 Free	0
Sign Control RT Channelized	Stop	Stop	Stop None	Stop	Stop	Stop None	Free	Free	Free None	Free		Free None
	-	-	None	0	-	None	-	-	125	350	-	None
Storage Length Veh in Median Storage	- #	0	-		0		-	0		350	0	-
Grade, %	-,# -	0	-	-	0	-	-	0	-	_	0	-
Peak Hour Factor	78	78	78	78	78	78	78	78	78	78	78	78
	0	0	0			0		1	0	0	0	0
Heavy Vehicles, % Mvmt Flow	0	0	1	0 41	0	37	0	246	36	31	288	1
IVIVIIIL FIUW	U	U		41	U	31	U	240	30	31	200	I
	Minor2			Minor1			Major1		N	Major2		
Conflicting Flow All	597	633	289	596	597	246	290	0	0	282	0	0
Stage 1	351	351	-	246	246	-	-	-	-	-	-	-
Stage 2	246	282	-	350	351	-	-	-	-	-	-	-
Critical Hdwy	7.1	6.5	6.2	7.1	6.5	6.2	4.1	-	-	4.1	-	-
Critical Hdwy Stg 1	6.1	5.5	-	6.1	5.5	-	-	-	-	-	-	-
Critical Hdwy Stg 2	6.1	5.5	-	6.1	5.5	-	-	-	-	-	-	-
Follow-up Hdwy	3.5	4	3.3	3.5	4	3.3	2.2	-	-	2.2	-	-
Pot Cap-1 Maneuver	418	400	755	418	419	798	1284	-	-	1292	-	-
Stage 1	670	636	-	762	706	-	-	-	-	-	-	-
Stage 2	762	681	-	671	636	-	-	-	-	-	-	-
Platoon blocked, %								-	-		-	-
Mov Cap-1 Maneuver	389	390	755	408	409	798	1284	-	-	1292	-	-
Mov Cap-2 Maneuver	389	390	-	408	409	-	-	-	-	-	-	-
Stage 1	654	621	-	762	706	-	-	-	-	-	-	-
Stage 2	727	681	-	654	620	-	-	-	-	-	-	-
Approach	EB			WB			NB			SB		
HCM Control Delay, s/v	v 9.78			12.95			0			0.75		
HCM LOS	Α			В								
Minor Lane/Major Mvm	nt	NBL	NBT	NBR I	EBLn1V	VBLn1	SBL	SBT	SBR			
Capacity (veh/h)		1284	-	-	755	531	1292	_	-			
HCM Lane V/C Ratio			_	_		0.147		_	_			
HCM Control Delay (s/	veh)	0	_	-	9.8	12.9	7.9	-	-			
HCM Lane LOS		A	_	_	A	В	A	_	_			
HCM 95th %tile Q(veh)		0	_	_	0	0.5	0.1	-	-			
7000 0(1011)						5.5	<b>J.</b> 1					

Intersection						
Int Delay, s/veh	0.1					
	EBT	EBR	WBL	WBT	NBL	NBR
Lane Configurations	1			स	Y	
Traffic Vol, veh/h	61	0	0	51	1	0
Future Vol, veh/h	61	0	0	51	1	0
Conflicting Peds, #/hr	0	0	0	0	0	0
Sign Control I	Free	Free	Free	Free	Stop	Stop
RT Channelized	-	None	-	None	-	None
Storage Length	-	-	-	-	0	-
Veh in Median Storage, #	ŧ 0	-	-	0	0	-
Grade, %	0	-	-	0	0	-
Peak Hour Factor	81	81	81	81	81	81
Heavy Vehicles, %	0	0	0	0	0	0
Mymt Flow	75	0	0	63	1	0
WWIICTIOW	10	U	U	00		U
Major/Minor Ma	ijor1	N	//ajor2		/linor1	
Conflicting Flow All	0	0	75	0	138	75
Stage 1	-	-	-	-	75	-
Stage 2	-	-	-	-	63	-
Critical Hdwy	-	-	4.1	-	6.4	6.2
Critical Hdwy Stg 1	_	_	_	-	5.4	-
Critical Hdwy Stg 2	-	-	-	-	5.4	_
Follow-up Hdwy	_	_	2.2	_	3.5	3.3
Pot Cap-1 Maneuver	_	_	1537	_	860	992
Stage 1	_	_	-	_	953	-
Stage 2	_	_	_	_	965	_
Platoon blocked, %	_	_		_	300	
Mov Cap-1 Maneuver	-	-	1537	_	860	992
Mov Cap-2 Maneuver	-	-	-	-	860	-
Stage 1	-	-	-	-	953	-
Stage 2	-	-	-	-	965	-
Approach	EB		WB		NB	
HCM Control Delay, s/v	0		0		9.19	
HCM LOS	U		U		Α	
TIOM LOO						
Minor Lane/Major Mvmt	1	NBLn1	EBT	EBR	WBL	WBT
Capacity (veh/h)		860	-	-	1537	-
HCM Lane V/C Ratio		0.001	-	_	_	_
HCM Control Delay (s/ve	h)	9.2	-	-	0	-
HCM Lane LOS	,	Α	-	_	A	-
HCM 95th %tile Q(veh)		0	_	-	0	_
TOM JOHN JOHN JOHN Q(VOII)		9			J	

Intersection						
	0.9					
				==		
	ВТ	EBR	WBL	WBT	NBL	NBR
Lane Configurations	1			4	Y	
Traffic Vol, veh/h	62	0	7	50	2	5
Future Vol, veh/h	62	0	7	50	2	5
Conflicting Peds, #/hr	0	0	0	0	0	0
	ree	Free	Free	Free	Stop	Stop
RT Channelized	-	None	-	None	-	None
Storage Length	-	-	-	-	0	-
Veh in Median Storage, #	0	-	-	0	0	-
Grade, %	0	-	-	0	0	-
Peak Hour Factor	81	81	81	81	81	81
Heavy Vehicles, %	0	0	0	0	0	0
Mvmt Flow	77	0	9	62	2	6
Major/Minor Maj			//ajor2		Minor1	
Conflicting Flow All	0	0	77	0	156	77
Stage 1	-	-	-	-	77	-
Stage 2	-	-	-	-	79	-
Critical Hdwy	-	-	4.1	-	6.4	6.2
Critical Hdwy Stg 1	-	-	-	-	5.4	-
Critical Hdwy Stg 2	-	-	-	-	5.4	-
Follow-up Hdwy	-	-	2.2	-	3.5	3.3
Pot Cap-1 Maneuver	_	-	1535	-	841	990
Stage 1	_	_	-	_	952	-
Stage 2	_	_	_	_	949	_
Platoon blocked, %	-	_		_	0 10	
Mov Cap-1 Maneuver	_	_	1535	_	836	990
Mov Cap-1 Maneuver	-	_	-	_	836	990
•		-			952	
Stage 1	-	-	-	-		-
Stage 2	-	-	-	-	944	-
Approach	EB		WB		NB	
HCM Control Delay, s/v	0		0.9		8.86	
HCM LOS	_				А	
Minor Lane/Major Mvmt	1	NBLn1	EBT	EBR	WBL	WBT
Capacity (veh/h)		940	-	-	221	-
HCM Lane V/C Ratio		0.009	-	-	0.006	-
HCM Control Delay (s/veh	1)	8.9	-	-	7.4	0
HCM Lane LOS		Α	-	-	Α	Α
HCM 95th %tile Q(veh)		0	-	-	0	-

Intersection												
Int Delay, s/veh	1.7											
Movement	EBL	EBT	EBR	WBL	WBT	WBR	NBL	NBT	NBR	SBL	SBT	SBR
Lane Configurations		4			4			4	7	1	1	
Traffic Vol, veh/h	0	0	1	32	0	29	0	267	28	24	286	1
Future Vol, veh/h	0	0	1	32	0	29	0	267	28	24	286	1
Conflicting Peds, #/hr	0	0	0	0	0	0	0	0	0	0	0	0
Sign Control	Stop	Stop	Stop	Stop	Stop	Stop	Free	Free	Free	Free	Free	Free
RT Channelized	-	-	None	-	-	None	-	-	None	-	-	None
Storage Length	-	-	-	0	-	-	-	-	125	350	-	-
Veh in Median Storage	, # -	0	-	-	0	-	-	0	-	-	0	-
Grade, %	-	0	-	-	0	-	-	0	-	-	0	-
Peak Hour Factor	78	78	78	78	78	78	78	78	78	78	78	78
Heavy Vehicles, %	0	0	0	0	0	0	0	1	0	0	0	0
Mvmt Flow	0	0	1	41	0	37	0	342	36	31	367	1
Major/Minor I	Minor2		N	/linor1			Major1		_	Major2		
Conflicting Flow All	771	807	367	771	772	342	368	0	0	378	0	0
Stage 1	429	429	-	342	342	-	-	-	-	-	-	-
Stage 2	342	378	-	428	429	-	-	-	-	_	-	-
Critical Hdwy	7.1	6.5	6.2	7.1	6.5	6.2	4.1	-	_	4.1	_	-
Critical Hdwy Stg 1	6.1	5.5	-	6.1	5.5			_	-	_	-	_
Critical Hdwy Stg 2	6.1	5.5	-	6.1	5.5	-	-	-	-	_	-	-
Follow-up Hdwy	3.5	4	3.3	3.5	4	3.3	2.2	-	-	2.2	-	-
Pot Cap-1 Maneuver	319	317	683	320	333	705	1202	-	-	1191	-	-
Stage 1	608	588	-	677	641	-	-	-	-	-	-	-
Stage 2	677	619	-	609	587	-	-	-	-	-	-	-
Platoon blocked, %								-	-		-	-
Mov Cap-1 Maneuver	295	309	683	311	324	705	1202	-	-	1191	-	-
Mov Cap-2 Maneuver	295	309	-	311	324	-	-	-	-	-	-	-
Stage 1	592	572	-	677	641	-	-	-	-	-	-	-
Stage 2	641	619	-	592	572	-	-	-	-	-	-	-
Approach	EB			WB			NB			SB		
HCM Control Delay, s/v				15.42			0			0.63		
HCM LOS	В			C						0.00		
Minor Lane/Major Mvm	+	NBL	NBT	NIPD	EBLn1\	MRI n1	SBL	SBT	SBR			
	ı.			INDIX				ODI	אמט			
Capacity (veh/h) HCM Lane V/C Ratio		1202	-	-	683	423 0.185	1191	-	-			
	voh)	-	<del>-</del>	-			8.1	<del>-</del>	<del>-</del>			
HCM Control Delay (s/v	ven)	0	-	-	10.3	15.4 C		-	-			
		A 0	-	-	В	0.7	A	<del>-</del>	-			
HCM 95th %tile Q(veh)	)	U	-	-	0	0.7	0.1	-	-			

Intersection						
Int Delay, s/veh	0					
	EBT	EBR	WBL	WBT	NBL	NBR
Lane Configurations	1			4	Y	
Traffic Vol, veh/h	104	0	0	100	1	0
Future Vol, veh/h	104	0	0	100	1	0
Conflicting Peds, #/hr	0	0	0	0	0	0
Sign Control	Free	Free	Free	Free	Stop	Stop
RT Channelized	-	None	-	None	-	None
Storage Length	-	-	-	-	0	-
Veh in Median Storage,	# 0	-	-	0	0	-
Grade, %	0	-	-	0	0	-
Peak Hour Factor	81	81	81	81	81	81
Heavy Vehicles, %	0	0	0	0	0	0
Mvmt Flow	128	0	0	123	1	0
WWW.CT IOW	120	•		120	•	•
	ajor1	N	//ajor2	N	/linor1	
Conflicting Flow All	0	0	128	0	252	128
Stage 1	-	-	-	-	128	-
Stage 2	-	-	-	-	123	-
Critical Hdwy	-	-	4.1	-	6.4	6.2
Critical Hdwy Stg 1	_	_	-	_	5.4	-
Critical Hdwy Stg 2	_	_	_	_	5.4	_
Follow-up Hdwy	_	_	2.2	_	3.5	3.3
Pot Cap-1 Maneuver	_	_	1470	_	741	927
Stage 1	_	_	-	_	902	-
Stage 2			_	_	907	
Platoon blocked, %	_	-	_	_	301	-
	-	_	1470		7/1	027
Mov Cap-1 Maneuver	-	-	1470	-	741	927
Mov Cap-2 Maneuver	-	-	-	-	741	-
Stage 1	-	-	-	-	902	-
Stage 2	-	-	-	-	907	-
Approach	EB		WB		NB	
HCM Control Delay, s/v	0		0		9.87	
HCM LOS	U		U		9.07 A	
HOW LOS					А	
Minor Lane/Major Mvmt	1	NBLn1	EBT	EBR	WBL	WBT
Capacity (veh/h)		741	-		1470	_
HCM Lane V/C Ratio		0.002	_	_	-	_
HCM Control Delay (s/ve	eh)	9.9	_	_	0	_
HCM Lane LOS	<i>(</i> 11)	3.5 A	_	_	A	_
HCM 95th %tile Q(veh)		0		_	0	_
How som whe diven)		U	-	-	U	-

Intersection						
Int Delay, s/veh	0.5					
		ED.5	14/51	14/57	MBI	NIDD
	EBT	EBR	WBL	WBT	NBL	NBR
Lane Configurations	1			4	M	
Traffic Vol, veh/h	105	0	7	99	2	5
Future Vol, veh/h	105	0	7	99	2	5
Conflicting Peds, #/hr	0	0	0	0	0	0
Sign Control	Free	Free	Free	Free	Stop	Stop
RT Channelized	-	None	-	None	-	None
Storage Length	-	-	-	-	0	-
Veh in Median Storage,	<del>#</del> 0	_	_	0	0	_
Grade, %	0	_	_	0	0	_
Peak Hour Factor	81	81	81	81	81	81
Heavy Vehicles, %	0	0	0	0	0	0
Mvmt Flow	130	0	9	122	2	6
IVIVIIIL I IOW	100	U	J	122		U
Major/Minor Ma	ajor1	N	//ajor2	ľ	Minor1	
Conflicting Flow All	0	0	130	0	269	130
Stage 1	-	-	-	-	130	-
Stage 2	-	-	-	-	140	-
Critical Hdwy	-	-	4.1	-	6.4	6.2
Critical Hdwy Stg 1	_	_	_	_	5.4	-
Critical Hdwy Stg 2	_	_	_	-	5.4	_
Follow-up Hdwy	_	_	2.2	_	3.5	3.3
Pot Cap-1 Maneuver			1468	<del>-</del>	724	926
	_		1400	_	901	920
Stage 1	-	-	-			
Stage 2	-	-	-	-	892	-
Platoon blocked, %	-	-	4.400	-	700	000
Mov Cap-1 Maneuver	-	-	1468	-	720	926
Mov Cap-2 Maneuver	-	-	-	-	720	-
Stage 1	-	-	-	-	901	-
Stage 2	-	-	-	-	887	-
Approach	EB		WB		NB	
HCM Control Delay, s/v	0		0.49		9.25	
HCM LOS					Α	
Minor Lane/Major Mvmt	1	NBLn1	EBT	EBR	WBL	WBT
Capacity (veh/h)		856		-	119	-
HCM Lane V/C Ratio		0.01			0.006	_
	h\					
HCM Control Delay (s/ve	11)	9.3	-	-	7.5	0
HCM Lane LOS		A	-	-	A	Α
HCM 95th %tile Q(veh)		0	-	-	0	-

Intersection												
Int Delay, s/veh	2.7											
		EDT	EDD	WDI	WOT	WDD	NDI	NDT	NDD	CDI	CDT	CDD
Movement	EBL	EBT	EBR	WBL	WBT	WBR	NBL	NBT	NBR	SBL	SBT	SBR
Lane Configurations	^	4	4	40	4	45	^	4	7	7	<b>\$</b>	4
Traffic Vol, veh/h	0	0	1	49	0	45	0	267	45	38	286	1
Future Vol, veh/h	0	0	1	49	0	45	0	267	45	38	286	1
Conflicting Peds, #/hr	0	0	0	0	0	0	_ 0	0	_ 0	0	0	_ 0
Sign Control	Stop	Stop	Stop	Stop	Stop	Stop	Free	Free	Free	Free	Free	Free
RT Channelized	-	-	None	-	-	None	-	-	None	-	-	None
Storage Length	-	-	-	0	-	-	-	-	125	350	-	-
Veh in Median Storage		0	-	-	0	-	-	0	-	-	0	-
Grade, %	-	0	-	-	0	-	-	0	-	-	0	-
Peak Hour Factor	78	78	78	78	78	78	78	78	78	78	78	78
Heavy Vehicles, %	0	0	0	0	0	0	0	1	0	0	0	0
Mvmt Flow	0	0	1	63	0	58	0	342	58	49	367	1
Major/Minor N	Minor2		N	Minor1			Major1		N	/lajor2		
Conflicting Flow All	807	865	367	806	808	342	368	0	0	400	0	0
Stage 1	465	465	-	342	342	_	_	-	-	-	_	-
Stage 2	342	400	-	464	465	-	-	-	-	-	-	-
Critical Hdwy	7.1	6.5	6.2	7.1	6.5	6.2	4.1	-	-	4.1	-	-
Critical Hdwy Stg 1	6.1	5.5	-	6.1	5.5	-	-	-	-	_	-	-
Critical Hdwy Stg 2	6.1	5.5	-	6.1	5.5	_	-	_	-	-	-	-
Follow-up Hdwy	3.5	4	3.3	3.5	4	3.3	2.2	_	_	2.2	-	_
Pot Cap-1 Maneuver	302	294	683	302	317	705	1202	_	-	1170	-	-
Stage 1	582	566	-	677	641	-	-	_	_	-	-	_
Stage 2	677	605	-	582	566	_	-	-	-	-	-	-
Platoon blocked, %								_	_		-	_
Mov Cap-1 Maneuver	266	282	683	289	304	705	1202	_	-	1170	-	-
Mov Cap-2 Maneuver	266	282	-	289	304	-	-	_	_	-	-	_
Stage 1	557	543	-	677	641	-	-	_	-	-	-	-
Stage 2	622	605	_	557	543	_	-	_	_	_	-	_
-												
Approach	EB			WB			NB			SB		
HCM Control Delay, s/\				17.69			0			0.96		
HCM LOS	710.20 B			17.03 C			U			0.00		
TOW LOO	U			U								
Minor Lane/Major Mvm	t	NBL	NBT	NIPD	EBLn1V	VRI p1	SBL	SBT	SBR			
Capacity (veh/h)			NDT		683		1170		אמט			
1 3 \ /		1202	-	-		403		-	-			
HCM Control Dolay (a)	(ab)	_	-				0.042	-	-			
HCM Control Delay (s/v	ven)	0	-	-	10.3	17.7	8.2	-	-			
HCM CEth (/tile O/ceh)		A	-	-	В	C	Α	-	-			
HCM 95th %tile Q(veh)		0	-	-	0	1.2	0.1	-	-			

Intersection						
Int Delay, s/veh	0.1					
<u>-</u>			MO	14/5=	ND	NDE
	EBT	EBR	WBL	WBT	NBL	NBR
Lane Configurations	1			4	Y	
Traffic Vol, veh/h	104	0	0	101	2	0
Future Vol, veh/h	104	0	0	101	2	0
Conflicting Peds, #/hr	0	0	0	0	0	0
	Free	Free	Free	Free	Stop	Stop
RT Channelized	-	None	-	None	-	None
Storage Length	-	-	-	-	0	-
Veh in Median Storage, #	<del>#</del> 0	-	-	0	0	-
Grade, %	0	-	-	0	0	_
Peak Hour Factor	81	81	81	81	81	81
Heavy Vehicles, %	0	0	0	0	0	0
Mvmt Flow	128	0	0	125	2	0
WWW.CT IOW	120	•		120	_	•
	ajor1		//ajor2		/linor1	
Conflicting Flow All	0	0	128	0	253	128
Stage 1	-	-	-	-	128	-
Stage 2	-	-	-	-	125	-
Critical Hdwy	-	-	4.1	-	6.4	6.2
Critical Hdwy Stg 1	_	-	_	-	5.4	-
Critical Hdwy Stg 2	_	-	_	-	5.4	-
Follow-up Hdwy	_	_	2.2	-	3.5	3.3
Pot Cap-1 Maneuver	_	_	1470	_	740	927
Stage 1	_	_	-	_	902	-
Stage 2				_	906	
Platoon blocked, %	_			_	300	_
	_	_	1470		740	927
Mov Cap-1 Maneuver	-	-		-	740	
Mov Cap-2 Maneuver	-	-	-	-	740	-
Stage 1	-	-	-	-	902	-
Stage 2	-	-	-	-	906	-
Approach	EB		WB		NB	
HCM Control Delay, s/v	0		0		9.88	
HCM LOS	U		U		9.00 A	
TIOIVI LOO						
Minor Lane/Major Mvmt	1	NBLn1	EBT	EBR	WBL	WBT
Capacity (veh/h)		740	-	-	1470	_
HCM Lane V/C Ratio		0.003	-	-	-	-
HCM Control Delay (s/ve	h)	9.9	_	_	0	_
HCM Lane LOS	,	Α	_	_	A	_
HCM 95th %tile Q(veh)		0	_	_	0	_
HOW SOUT WITE Q(VEIT)		U	_		U	_

-						
Intersection						
Int Delay, s/veh	0.8					
Movement	EBT	EBR	WBL	WBT	NBL	NBR
Lane Configurations	1€	LDIN	WDL	₩ 4	Y	INDIX
Traffic Vol, veh/h	105	0	11	99	3	7
Future Vol, veh/h	105	0	11	99	3	7
Conflicting Peds, #/hr	0	0	0	0	0	0
Sign Control	Free	Free	Free	Free	Stop	Stop
RT Channelized	-	None	-	None	-	None
Storage Length	_	-	_	-	0	-
Veh in Median Storage	,# 0	_	_	0	0	_
Grade, %	0	_	_	0	0	_
Peak Hour Factor	81	81	81	81	81	81
Heavy Vehicles, %	0	0	0	0	0	0
Mvmt Flow	130	0	14	122	4	9
		•	• •		•	
NA = : = = /NA:== = = 1	14-:4		4-:0		\	
	Major1		Major2		Minor1	400
Conflicting Flow All	0	0	130	0	279	130
Stage 1	-	-	-	-	130	-
Stage 2	-	-	-	-	149	-
Critical Hdwy	-	-	4.1	-	6.4	6.2
Critical Hdwy Stg 1	-	-	-	-	5.4	-
Critical Hdwy Stg 2	-	-	-	-	5.4	-
Follow-up Hdwy	-	-	2.2	-	3.5	3.3
Pot Cap-1 Maneuver	-	-	1468	-	715	926
Stage 1	-	-	-	-	901	-
Stage 2	-	-	-	-	883	-
Platoon blocked, %	-	-		-		
Mov Cap-1 Maneuver	-	-	1468	-	708	926
Mov Cap-2 Maneuver	-	-	-	-	708	-
Stage 1	-	-	-	-	901	-
Stage 2	-	-	-	-	874	-
Approach	EB		WB		NB	
HCM Control Delay, s/			0.75		9.31	
HCM LOS	•		0.70		A	
110111 200					,,	
		UDI 4			14/51	\4/DT
Minor Lane/Major Mvm	it i	NBLn1	EBT	EBR	WBL	WBT
Capacity (veh/h)		847	-	-	180	-
HCM Lane V/C Ratio		0.015	-	-	0.009	-
HCM Control Delay (s/	veh)	9.3	-	-	7.5	0
HCM Lane LOS		Α	-	-	Α	Α
HCM 05th %tile O(veh)		Λ			Λ	

HCM 95th %tile Q(veh)

0

0

# Intersection: 1: SW Boones Ferry Road & Residential Driveway/Main Access

Movement	EB	WB	NB	SB
Directions Served	LTR	LTR	R	L
Maximum Queue (ft)	18	56	4	31
Average Queue (ft)	1	24	0	6
95th Queue (ft)	9	43	3	26
Link Distance (ft)	568	648		
Upstream Blk Time (%)				
Queuing Penalty (veh)				
Storage Bay Dist (ft)			125	350
Storage Blk Time (%)				
Queuing Penalty (veh)				

# Intersection: 2: West Access & SW Norwood Road

Movement	NB
Directions Served	LR
Maximum Queue (ft)	23
Average Queue (ft)	1
95th Queue (ft)	10
Link Distance (ft)	380
Upstream Blk Time (%)	
Queuing Penalty (veh)	
Storage Bay Dist (ft)	
Storage Blk Time (%)	
Queuing Penalty (veh)	

# Intersection: 3: East Access & SW Norwood Road

Movement	WB	NB
Directions Served	LT	LR
Maximum Queue (ft)	18	31
Average Queue (ft)	1	7
95th Queue (ft)	10	27
Link Distance (ft)	548	457
Upstream Blk Time (%)		
Queuing Penalty (veh)		
Storage Bay Dist (ft)		
Storage Blk Time (%)		
Queuing Penalty (veh)		

# **Network Summary**

Network wide Queuing Penalty: 0

# Intersection: 1: SW Boones Ferry Road & Residential Driveway/Main Access

Movement	EB	WB	SB
Directions Served	LTR	LTR	L
Maximum Queue (ft)	16	78	40
Average Queue (ft)	1	28	9
95th Queue (ft)	8	56	33
Link Distance (ft)	568	648	
Upstream Blk Time (%)			
Queuing Penalty (veh)			
Storage Bay Dist (ft)			350
Storage Blk Time (%)			
Queuing Penalty (veh)			

# Intersection: 2: West Access & SW Norwood Road

Movement	NB
Directions Served	LR
Maximum Queue (ft)	25
Average Queue (ft)	2
95th Queue (ft)	16
Link Distance (ft)	380
Upstream Blk Time (%)	
Queuing Penalty (veh)	
Storage Bay Dist (ft)	
Storage Blk Time (%)	
Queuing Penalty (veh)	

# Intersection: 3: East Access & SW Norwood Road

Movement	WB	NB
Directions Served	LT	LR
Maximum Queue (ft)	24	35
Average Queue (ft)	1	8
95th Queue (ft)	12	31
Link Distance (ft)	548	457
Upstream Blk Time (%)		
Queuing Penalty (veh)		
Storage Bay Dist (ft)		
Storage Blk Time (%)		
Queuing Penalty (veh)		

# **Network Summary**

Network wide Queuing Penalty: 0

# Horizon Community Church Expansion Tualatin, Oregon

# Preliminary Stormwater Report

**Date:** May 14, 2024

Client: Horizon Community Church

23370 SW Boones Ferry Road

Tualatin, OR, 97062

**Engineering Contact:** Chris Knight, PE

(503) 563-6151 | knightc@aks-eng.com

Prepared By: Chris Beatty, EIT

**Engineering Firm:** AKS Engineering & Forestry, LLC

12965 SW Herman Road, Suite 100

Tualatin, OR 97062

AKS Job Number: 9349



# **Contents**

1.0	Purpose of Report	3
2.0	Project Location/Description	3
3.0	Regulatory Design Criteria	3
3.1.	Stormwater Quantity	3
3.2.	Stormwater Hydromodification	4
3.3.	Stormwater Quality	5
4.0	Design Methodology	6
5.0	Design Parameters	6
5.1.	Design Storms	6
5.2.	Pre-Developed Site Conditions	6
5.	2.1. Site Topography	б
5.	2.2. Land Use	б
5.	2.3. Existing Stormwater System	б
5.3.	Soil Type	7
5.4.	Post-Developed Site Conditions	7
5.	1.1. Site Topography	7
5.	1.2. Land Use	7
5.	1.3. Modification of Existing Stormwater System	7
5.	1.4. Post-Developed Site Parameters	7
5.	1.5. Description of Off-Site Contributing Basins	7
6.0	Stormwater Analyses	8
6.1.	Proposed Stormwater Conduit Sizing and Inlet Spacing	8
6.2.	Proposed Stormwater Quality Control Facility	8
6.3.	Stormwater Hydromodification Management	8
6.4.	Stormwater Quantity Control Facility Design	8
6.5.	Downstream Analysis	9
	Tables	
Table 5	-1: Rainfall Intensities	6
Table 5	-2: Hydrologic Soil Groupings	7
Table 6	1. Dro. and Post Davidoned Flows	_



## **Figures & Appendices**

Figure 1: Pre Development Basin Map
Figure 2: Post Development Basin Map

Figure 3: Post Development Impervious Area Map

Figure 4: Hydromodification Analysis

**Appendix A:** HydroCAD Reports for Pre-Developed Condition Storm Events **Appendix B:** HydroCAD Reports for Post-Developed Condition Storm Events

**Appendix C:** USDA-NRCS Soils Resource Report

**Appendix D:** TR55 Runoff Curve Numbers

Appendix E: Stormwater Quality Calculations and Extended Dry Sizing

**Appendix F:** Operations and Maintenance Plans

# **Preliminary Stormwater Report**

HORIZON COMMUNITY CHURCH EXPANSION TUALATIN, OREGON

# 1.0 Purpose of Report

The purpose of this report is to analyze the effects the proposed development will have on the existing and proposed stormwater conveyance system; document the criteria, methodology, and informational sources used to design the proposed stormwater system; and present the results of the final hydraulic analysis.

# 2.0 Project Location/Description

The project site is located in the City of Tualatin, southeast of the SW Boones Ferry Road and SW Norwood Road intersection and consists of a 29.4 acre partitioned parcel, within the 38.1 acre parent parcel, Tax Lot 106 (Washington County Assessor's Map 2S135D).

The proposed project consists of constructing a religious sanctuary, baseball field, parking facilities, and road frontage improvements. The site improvements also include the construction of an extended dry basin, underground detention facility, and related underground utilities.

Stormwater management for the site will be provided by two separate stormwater facilities, located near the central and northern portions of the site. The northern stormwater facility will be constructed as part of the frontage improvements to SW Norwood Road and will manage excess runoff not treated by the existing northeast stormwater facility within the Autumn Sunrise Subdivision to the east. The central stormwater facility will be constructed as part of the development of a new sanctuary, baseball field, and associated improvements. Runoff from this facility will release to the existing stormwater system crossing under SW Boones Ferry Road to the west.

#### 3.0 Regulatory Design Criteria

#### 3.1. Stormwater Quantity

The City of Tualatin requires new development to provide stormwater quantity management in accordance with Clean Water Services (CWS). Per Clean Water Services' Design and Construction Standards for Sanitary Sewer and Surface Water Management (R&O 19-5, as Amended by R&O 19-22), Section 4.02.1 Mitigation Requirement, the District or City shall determine which of the following techniques may be used:

- a. Construction of permanent on-site stormwater quantity detention facilities designed in accordance with this Chapter; or.
- b. Enlargement or improvement of the downstream conveyance system in accordance with this Chapter and Chapter 5; or.
- c. Payment of a Storm and Surface Water Management System Development Charge (SWM SDC), as provided in CWS Ordinance 28, which includes a water quantity component to meet these requirements. If District or City requires that an on-site detention facility be constructed

Horizon Community Church Expansion – Tualatin

the development shall be eligible for a credit against SWM SDC fees, as provided in District Ordinance and Rules.

Per Clean Water Services' (CWS) Design and Construction Standards for Sanitary Sewer and Surface Water Management (R&O 19-5, as Amended by R&O 19-22), Section 4.02.2 Criteria for Requiring On-Sie Detention for Conveyance Capacity, on-site facility shall be constructed when any of the following conditions exist:

- a. There is an identified downstream deficiency, and the District or City determines that detention rather than conveyance system enlargement is the more effective solution.
- b. There is an identified regional detention site within the boundary of the development.
- c. Water quantity facilities are required by District-adopted watershed management plans or adopted subbasin master plans.

#### 3.2. Stormwater Hydromodification

Per Clean Water Services' (CWS) Design and Construction Standards for Sanitary Sewer and Surface Water Management (R&O 19-5, as Amended by R&O 19-22), Section 4.03.1 *Hydromodification Approach Requirements General*, The implementation or funding of techniques to reduce impacts to the downstream receiving water body is required when a new development, or other activities, creates or modifies 1,000 square feet or more of impervious surface or increases the amount or rate of surface water leaving the site. The following techniques can be implemented:

- a. Construction of permanent LIDA designed in accordance with this Chapter; or
- b. Construction of a permanent stormwater detention facility designed in accordance with this Chapter; or
- c. Construction or funding of a hydromodification approach that is consistent with a Districtapproved subbasin strategy; or
- d. Payment of a Hydromodification Fee-In-Lieu.

Per Clean Water Services' (CWS) Design and Construction Standards for Sanitary Sewer and Surface Water Management (R&O 19-5, as Amended by R&O 19-22), Section 4.03.2 Hydromodification Assessment Requirements, unless specifically waived in writing by the District, a Hydromodification Assessment is required for any activities described in Section 4.03.1, unless activities meet any of the following requirements:

- a. The project results in the addition and/or modification of less than 12,000 square feet of impervious surface.
- b. The project is located in an area with a District approved subbasin strategy with an identified regional stormwater management approach for hydromodification.

Per Section 4.03.3, Hydromodification Assessment Methodology, the receiving reach for this project is a tributary to Tapman Creek. The risk level for the receiving reach is Moderate. Using the Hydromodification Planning Tool Map, provided by CWS, the project site is classified as an Expansion Area. Per section 4.03.5 *Hydromodification Approach Selection* the project is classified as a *Large Project:* >80,000 square feet. Using these input parameters, per Table 4.2 Hydromodification Approach Project Category Table, the project walls within Category 3, as shown below. See appendices of this report for further information.

TABLE 4-2 HYDROMODIFICATION APPROACH PROJECT CATEGORY TABLE

Development Class/ Risk Level	Small Project 1,000 – 12,000 SF	Medium Project >12,000 – 80,000 SF	Large Project > 80,000 SF	
Expansion/High	Category 1	Category 3		
Expansion/ Moderate			Catagory 2	
Expansion/ Low		Category 2	Category 3	
Developed/ High		Category 3		
Developed/ Moderate		Cotonomi 2	Catagory 2	
Developed/ Low		Category 2	Category 2	

Per Section 4.03.5.c *Hydromodification Approach Selection – Category 3,* any of the following options may be used to address hydromodification:

- 1. Peak-Flow Matching Detention and LIDA:
  - A. Peak Flow Matching Detention using the design criteria described in Section 4.08.6, and
  - B. Management of runoff from 30% of the impervious area using any LIDA in Table 4-3, sized in accordance with Section 4.08.4.b, and designed as described in Section 4.09; or
- 2. Flow Duration Curve Matching Detention, using the sizing methodology described in Section 4.08.7

Hydromodification for this project will be met through Peak Flow Matching and LIDA.

#### 3.3. Stormwater Quality

Per Clean Water Services' (CWS) Design and Construction Standards for Sanitary Sewer and Surface Water Management (R&O 19-5, as Amended by R&O 19-22) Section 4.04 Water Quality Treatment Requirements, the implementation or funding of a permanent water quality approach is required with a new development, or other activities, creates or modifies 1,000 square feet or more of impervious surfaces, or increases the amount of stormwater runoff or pollution leaving the site. Additionally, per section 4.08 Stormwater Management Approach Sizing, stormwater management approaches are to be sized based on the following:

All new impervious surfaces and three times the modified impervious surface, up to the total existing impervious surface on the site. The area requiring treatment is shown in the formula below:

*Area = New Impervious + 3 (Modified Impervious)* 

Impervious areas shall be determined based upon building permits, construction plans, or other appropriate methods of measurement deemed reliable by District and/or City.

Stormwater quality management for this project will be met with the design of a dry detention facility.

#### 4.0 Design Methodology

The Santa Barbara Urban Hydrograph (SBUH) method was used to analyze stormwater runoff from the site. This method uses the Soil Conservation Service (SCS) Type 1A 24-hour design storm. HydroCAD 10.0 computer software aided in the analysis. Representative runoff curve numbers (CN) were obtained from the 1986 Natural Resources Conservation Service (NRCS) Technical Release 55 (TR-55), *Urban Hydrology for Small Watersheds*, and are included in Appendix D.

# **5.0** Design Parameters

#### 5.1. Design Storms

Per CWS *Design & Construction Standards* Section 4.08.2, Storm Events Used in Design, the following rainfall intensities, and durations were used in analyzing the proposed stormwater facility:

Recurrence Interval (Years)	Total Precipitation Depth (Inches)
2	2.50
5	3.10
10	3.45
25	3.90

Table 5-1: 24-Hour Rainfall Depths

#### 5.2. Pre-Developed Site Conditions

#### 5.2.1. Site Topography

Existing on-site grades vary from  $\pm 0.5\%$  to  $\pm 42\%$ , with a high point of elevation  $\pm 363$  feet located near the southern property line and a low point of elevation  $\pm 321$  feet located near the western property line. The site generally slopes downward from east to west, towards SW Boones Ferry Road.

#### 5.2.2. Land Use

The existing site consists of a multi-use church, private residence, baseball field, multi-use sports field, and parking areas. The church functions as a high school, pre-school, and place of worship. A wetland exists on the site near the western property line, adjacent to SW Boones Ferry Road.

#### 5.2.3. Existing Stormwater System

The existing project site contains five connected detention basins used for stormwater routing and detention. These ponds were designed to Washington County standards, prior to the site's annexation into the City of Tualatin.

#### 5.3. Soil Type

The soil beneath the project site and associated drainage basins is classified as Laurelwood silt loam, according to the NRCS Soil Survey for Washington County. The following table outlines the Hydrologic Soil Group rating for the soil type.

Table 5-2: Hydrologic Soil Groupings

NRCS Map Unit Identification	NRCS Soil Classification	Hydrologic Soil Group Rating	
28B	Laurelwood silt loam	В	

Further information on this soil type is included in the NRCS Soil Resource Report located in Appendix C of this report.

#### 5.4. Post-Developed Site Conditions

#### 5.4.1. Site Topography

The on-site slopes will be modified with cuts and fills to accommodate the construction of the new sanctuary, parking areas, baseball field, and storm detention facility. The storm detention facility will be constructed by grading an existing detention pond and excavating a new, connected detention pond. Post-developed stormwater runoff will generally maintain existing drainage patterns. See section 5.4.2, 5.4.3, and Figure 1 for more information regarding the lot partition and stormwater rerouting.

#### **5.4.2.** Land Use

The City of Tualatin has conditionally approved the partition of the existing ±38.1-acre lot into two parcels and a tract (PAR 22-0023). The existing site would result in a ±29.4-acre parcel, a ±8.3-acre parcel, and a ±0.4-acre tract. The site's land-use post-partition will consist of the new sanctuary, high-school, preschool, baseball field, multi-use sports field, and parking facilities.

#### 5.4.3. Modification of Existing Stormwater System

Figure 1 describes the five existing detention ponds on the subject site. Stormwater piping previously feeding Pond 2 will be disconnected and rerouted to feed Pond 1. Pond 1 will be extended to detain a larger volume of stormwater and modified to meet current CWS design criteria for an extended dry basin. Stormwater effluent from Pond 1 will continue to feed Pond 4 at less than or equal to the current rate. Pond 5 will continue to act as the final receiving detention pond for the site's stormwater system before release into the public stormwater system.

#### **5.4.4.** Post-Developed Site Parameters

Appendices A and B provide the HydroCAD reports and input parameters that were generated for the analyzed storm events with respect to the drainage basins contributing to the project site. These reports include all parameters used to model site hydrology (e.g. impervious and previous areas, time of concentration, etc.).

#### **5.4.5.** Description of Off-Site Contributing Basins

The surrounding properties do not direct any stormwater runoff towards the subject site.

#### 6.0 Stormwater Analyses

#### 6.1. Proposed Stormwater Conduit Sizing and Inlet Spacing

To properly convey stormwater runoff, the proposed on-site catch basins have been spaced per City and CWS requirements and standard details to properly convey stormwater runoff. The proposed storm pipes will be sized using Manning's equation to convey the peak flows of the 25-year storm event.

#### 6.2. Proposed Stormwater Quality Control Facility

The pre-development condition assumes no impervious area. All existing and proposed impervious areas have been treated as new Impervious areas Per Clean Water Services' (CWS) Design and Construction Standards for Sanitary Sewer and Surface Water Management (R&O 19-5, as Amended by R&O 19-22) Section 4.08 the impervious area requiring treatment is defined as: Area – New Imp. + 3(Modified Imp.). Impervious areas are summarized in table 6-1.

New Impervious Area (sq. ft.)	Modified Impervious Area (sq. ft.)	Permanently Removed Impervious Area (sf.ft.)	Treatment Area Required (sq. ft.)
		7 ti Ca (511111)	
449,287	0	0	449,287

Table 6-1: On-Site Impervious Area Summary

Pond 1 will be modified and expanded to meet extended dry basin design criteria per *CWS Design & Construction Standards* Section 4.09.5. This extended dry basin will provide water quality treatment for runoff from the impervious area created by the proposed project.

Pond 1 in Figure 1 will be modified and expanded to mee on-site water quality criteria for an extended dry basin deign per CWS Design & Construction Standards Section 4.09.5.

Figures 1 and 2 describe the pre- and post-developed basin maps for this project. The new property boundary created by the partition separates the project site's stormwater system from Pond 2. Stormwater previously routed to Pond 2 will be rerouted to Pond 1 to prevent stormwater from travelling across the future property line. The existing asphalt parking lot and turf sports field are considered impervious by the City. The design for the extended dry basin will consider the added runoff from the existing parking lot and sports field as if they were newly impervious. As previously discussed with City staff, the parking lot and multi-use sports field will be considered undeveloped land when modelling pre-development conditions.

#### 6.3. Stormwater Hydromodification Management

The proposed project area treated by the central stormwater facility, will require treatment of ±449,287 square feet of impervious are using a Low Impact Development Approach (LIAD) and will require a Category 3 Hydromodification Approach. Per CWS' Section 4.08.6.c when hydromodification is required, post-developed runoff rates shall be designed not to exceed 50% of the 2-year, 5-year and 10-year predeveloped runoff rates.

A small facility may be required for the Norwood Frontage improvements. Design for the northern facility is pending per as-built information and coordination with Autumn Sunrise Subdivision.

#### 6.4. Stormwater Quantity Control Facility Design

The proposed project provides stormwater quantity management for the new development by using an extended dry basin (LIDA facility) and by peak flow matching. Due to known downstream conveyance

May 14, 2024

deficiencies and project risk assessment peak flow matching for both water quantity (CWS Section 4.08.6.b) and hydromodification (CWS's Section 4.08.6.c) will be required. The following table outlines how the extended dry basin's outflow will limit the development's post-developed peak flows to less than or equal to the pre-developed peak flows for each storm event.

**Table 6-2:** Pre- and Post-Developed Flows

Recurrence Interval (Years)	Peak Pre-Developed Flows (cubic feet per second)	Peak Post-Developed Flows (cubic feet per second)	Peak Flow Increase or (Decrease) (cubic feet per second)
2	0.24 (50% = 0.12)	0.20*	0.08
5	0.43	0.43	(0.00)
10	0.56	0.50	(0.06)
25	0.75	0.64	(0.11)

<sup>\*</sup> The required orifice size to maintain water quality releases water at a rate faster than the rate established for 50% of the 2-year storm. Per discussions with CWS staff, maintaining the appropriate office size for water quality takes priority and a release rate exceeding 50% of the 2-year is allowed.

The extended dry basin has been designed per CWS *Design & Construction Standards* Section 4.09.5 to have 1 foot of freeboard during the 25-year storm event and a permanent pool storage depth of 0.2 feet.

A small facility may be required for the Norwood Frontage improvements. Design for the northern facility is pending per as-built information and coordination with Autumn Sunrise Subdivision.

#### 6.5. Downstream Analysis

Per CWS requirements, the project provides detention and peak flow matching up to the 25-year storm event. In all cases, peak flows for post-development are less than the pre-development flows. Based on stormwater modeling, the downstream storm system will not be subject to additional/increased peak flow volumes from this project.

The City has identified maintenance issues with the existing detention ponds. Several outlet structures along the east side of SW Boones Ferry Road will be replaced to improve maintenance ability.



**NRCS** 

Natural Resources Conservation Service A product of the National Cooperative Soil Survey, a joint effort of the United States Department of Agriculture and other Federal agencies, State agencies including the Agricultural Experiment Stations, and local participants

# Custom Soil Resource Report for Washington County, Oregon



# **Preface**

Soil surveys contain information that affects land use planning in survey areas. They highlight soil limitations that affect various land uses and provide information about the properties of the soils in the survey areas. Soil surveys are designed for many different users, including farmers, ranchers, foresters, agronomists, urban planners, community officials, engineers, developers, builders, and home buyers. Also, conservationists, teachers, students, and specialists in recreation, waste disposal, and pollution control can use the surveys to help them understand, protect, or enhance the environment.

Various land use regulations of Federal, State, and local governments may impose special restrictions on land use or land treatment. Soil surveys identify soil properties that are used in making various land use or land treatment decisions. The information is intended to help the land users identify and reduce the effects of soil limitations on various land uses. The landowner or user is responsible for identifying and complying with existing laws and regulations.

Although soil survey information can be used for general farm, local, and wider area planning, onsite investigation is needed to supplement this information in some cases. Examples include soil quality assessments (http://www.nrcs.usda.gov/wps/portal/nrcs/main/soils/health/) and certain conservation and engineering applications. For more detailed information, contact your local USDA Service Center (https://offices.sc.egov.usda.gov/locator/app?agency=nrcs) or your NRCS State Soil Scientist (http://www.nrcs.usda.gov/wps/portal/nrcs/detail/soils/contactus/?cid=nrcs142p2 053951).

Great differences in soil properties can occur within short distances. Some soils are seasonally wet or subject to flooding. Some are too unstable to be used as a foundation for buildings or roads. Clayey or wet soils are poorly suited to use as septic tank absorption fields. A high water table makes a soil poorly suited to basements or underground installations.

The National Cooperative Soil Survey is a joint effort of the United States Department of Agriculture and other Federal agencies, State agencies including the Agricultural Experiment Stations, and local agencies. The Natural Resources Conservation Service (NRCS) has leadership for the Federal part of the National Cooperative Soil Survey.

Information about soils is updated periodically. Updated information is available through the NRCS Web Soil Survey, the site for official soil survey information.

The U.S. Department of Agriculture (USDA) prohibits discrimination in all its programs and activities on the basis of race, color, national origin, age, disability, and where applicable, sex, marital status, familial status, parental status, religion, sexual orientation, genetic information, political beliefs, reprisal, or because all or a part of an individual's income is derived from any public assistance program. (Not all prohibited bases apply to all programs.) Persons with disabilities who require

alternative means for communication of program information (Braille, large print, audiotape, etc.) should contact USDA's TARGET Center at (202) 720-2600 (voice and TDD). To file a complaint of discrimination, write to USDA, Director, Office of Civil Rights, 1400 Independence Avenue, S.W., Washington, D.C. 20250-9410 or call (800) 795-3272 (voice) or (202) 720-6382 (TDD). USDA is an equal opportunity provider and employer.

# **Contents**

Preface	2
Soil Map	
Soil Map	
Legend	
Map Unit Legend	8
Map Unit Descriptions	8
Washington County, Oregon	10
28B—Laurelwood silt loam, 3 to 7 percent slopes	10
References	11

# Soil Map

The soil map section includes the soil map for the defined area of interest, a list of soil map units on the map and extent of each map unit, and cartographic symbols displayed on the map. Also presented are various metadata about data used to produce the map, and a description of each soil map unit.



#### MAP LEGEND

#### Area of Interest (AOI)

Area

Area of Interest (AOI)

#### Soils

Soil Map Unit Polygons

-

Soil Map Unit Lines



Soil Map Unit Points

#### Special Point Features

Blowout

☑ Borrow Pit

Clay Spot

Closed Depression

Gravel Pit

Gravelly Spot

Landfill

Lava Flow

Marsh or swamp

Mine or Quarry

Miscellaneous Water

Perennial Water

Rock Outcrop

+ Saline Spot

Sandy Spot

Severely Eroded Spot

Sinkhole

Slide or Slip

#### LLOLIND

۵

Spoil Area Stony Spot



Very Stony Spot



Wet Spot Other



Special Line Features

#### Water Features

\_

Streams and Canals

#### Transportation

---

Rails

~

Interstate Highways

~

**US Routes** 



Major Roads



Local Roads

#### Background

Marie Contract

Aerial Photography

#### MAP INFORMATION

The soil surveys that comprise your AOI were mapped at 1:20.000.

Warning: Soil Map may not be valid at this scale.

Enlargement of maps beyond the scale of mapping can cause misunderstanding of the detail of mapping and accuracy of soil line placement. The maps do not show the small areas of contrasting soils that could have been shown at a more detailed scale.

Please rely on the bar scale on each map sheet for map measurements.

Source of Map: Natural Resources Conservation Service

Web Soil Survey URL:

Coordinate System: Web Mercator (EPSG:3857)

Maps from the Web Soil Survey are based on the Web Mercator projection, which preserves direction and shape but distorts distance and area. A projection that preserves area, such as the Albers equal-area conic projection, should be used if more accurate calculations of distance or area are required.

This product is generated from the USDA-NRCS certified data as of the version date(s) listed below.

Soil Survey Area: Washington County, Oregon Survey Area Data: Version 22, Sep 14, 2022

Soil map units are labeled (as space allows) for map scales 1:50,000 or larger.

Date(s) aerial images were photographed: Apr 16, 2021—Apr 18, 2021

The orthophoto or other base map on which the soil lines were compiled and digitized probably differs from the background imagery displayed on these maps. As a result, some minor shifting of map unit boundaries may be evident.

# Map Unit Legend

Map Unit Symbol Map Unit Nam		Acres in AOI	Percent of AOI					
28B	Laurelwood silt loam, 3 to 7 percent slopes	14.9	100.0%					
Totals for Area of Interest		14.9	100.0%					

# **Map Unit Descriptions**

The map units delineated on the detailed soil maps in a soil survey represent the soils or miscellaneous areas in the survey area. The map unit descriptions, along with the maps, can be used to determine the composition and properties of a unit.

A map unit delineation on a soil map represents an area dominated by one or more major kinds of soil or miscellaneous areas. A map unit is identified and named according to the taxonomic classification of the dominant soils. Within a taxonomic class there are precisely defined limits for the properties of the soils. On the landscape, however, the soils are natural phenomena, and they have the characteristic variability of all natural phenomena. Thus, the range of some observed properties may extend beyond the limits defined for a taxonomic class. Areas of soils of a single taxonomic class rarely, if ever, can be mapped without including areas of other taxonomic classes. Consequently, every map unit is made up of the soils or miscellaneous areas for which it is named and some minor components that belong to taxonomic classes other than those of the major soils.

Most minor soils have properties similar to those of the dominant soil or soils in the map unit, and thus they do not affect use and management. These are called noncontrasting, or similar, components. They may or may not be mentioned in a particular map unit description. Other minor components, however, have properties and behavioral characteristics divergent enough to affect use or to require different management. These are called contrasting, or dissimilar, components. They generally are in small areas and could not be mapped separately because of the scale used. Some small areas of strongly contrasting soils or miscellaneous areas are identified by a special symbol on the maps. If included in the database for a given area, the contrasting minor components are identified in the map unit descriptions along with some characteristics of each. A few areas of minor components may not have been observed, and consequently they are not mentioned in the descriptions, especially where the pattern was so complex that it was impractical to make enough observations to identify all the soils and miscellaneous areas on the landscape.

The presence of minor components in a map unit in no way diminishes the usefulness or accuracy of the data. The objective of mapping is not to delineate pure taxonomic classes but rather to separate the landscape into landforms or landform segments that have similar use and management requirements. The delineation of such segments on the map provides sufficient information for the development of resource plans. If intensive use of small areas is planned, however, onsite investigation is needed to define and locate the soils and miscellaneous areas.

#### Custom Soil Resource Report

An identifying symbol precedes the map unit name in the map unit descriptions. Each description includes general facts about the unit and gives important soil properties and qualities.

Soils that have profiles that are almost alike make up a *soil series*. Except for differences in texture of the surface layer, all the soils of a series have major horizons that are similar in composition, thickness, and arrangement.

Soils of one series can differ in texture of the surface layer, slope, stoniness, salinity, degree of erosion, and other characteristics that affect their use. On the basis of such differences, a soil series is divided into *soil phases*. Most of the areas shown on the detailed soil maps are phases of soil series. The name of a soil phase commonly indicates a feature that affects use or management. For example, Alpha silt loam, 0 to 2 percent slopes, is a phase of the Alpha series.

Some map units are made up of two or more major soils or miscellaneous areas. These map units are complexes, associations, or undifferentiated groups.

A *complex* consists of two or more soils or miscellaneous areas in such an intricate pattern or in such small areas that they cannot be shown separately on the maps. The pattern and proportion of the soils or miscellaneous areas are somewhat similar in all areas. Alpha-Beta complex, 0 to 6 percent slopes, is an example.

An association is made up of two or more geographically associated soils or miscellaneous areas that are shown as one unit on the maps. Because of present or anticipated uses of the map units in the survey area, it was not considered practical or necessary to map the soils or miscellaneous areas separately. The pattern and relative proportion of the soils or miscellaneous areas are somewhat similar. Alpha-Beta association, 0 to 2 percent slopes, is an example.

An *undifferentiated group* is made up of two or more soils or miscellaneous areas that could be mapped individually but are mapped as one unit because similar interpretations can be made for use and management. The pattern and proportion of the soils or miscellaneous areas in a mapped area are not uniform. An area can be made up of only one of the major soils or miscellaneous areas, or it can be made up of all of them. Alpha and Beta soils, 0 to 2 percent slopes, is an example.

Some surveys include *miscellaneous areas*. Such areas have little or no soil material and support little or no vegetation. Rock outcrop is an example.

# **Washington County, Oregon**

# 28B—Laurelwood silt loam, 3 to 7 percent slopes

#### **Map Unit Setting**

National map unit symbol: 21yp Elevation: 200 to 1,500 feet

Mean annual precipitation: 45 to 60 inches Mean annual air temperature: 52 to 54 degrees F

Frost-free period: 165 to 210 days

Farmland classification: All areas are prime farmland

#### **Map Unit Composition**

Laurelwood and similar soils: 85 percent

Estimates are based on observations, descriptions, and transects of the mapunit.

#### **Description of Laurelwood**

#### Setting

Landform: Hills

Landform position (two-dimensional): Summit, toeslope Landform position (three-dimensional): Interfluve, base slope

Down-slope shape: Linear Across-slope shape: Linear Parent material: Loess

# **Typical profile**

H1 - 0 to 11 inches: silt loam
H2 - 11 to 52 inches: silty clay loam
H3 - 52 to 72 inches: silty clay

## Properties and qualities

Slope: 3 to 7 percent

Depth to restrictive feature: More than 80 inches

Drainage class: Well drained

Capacity of the most limiting layer to transmit water (Ksat): Moderately high (0.20

to 0.57 in/hr)

Depth to water table: More than 80 inches

Frequency of flooding: None Frequency of ponding: None

Available water supply, 0 to 60 inches: High (about 11.7 inches)

#### Interpretive groups

Land capability classification (irrigated): 2e Land capability classification (nonirrigated): 2e

Hydrologic Soil Group: B

Ecological site: F002XB005OR - Loess Hill Group

Forage suitability group: Well drained < 15% Slopes (G002XY002OR)
Other vegetative classification: Well drained < 15% Slopes (G002XY002OR)

Hydric soil rating: No

# References

American Association of State Highway and Transportation Officials (AASHTO). 2004. Standard specifications for transportation materials and methods of sampling and testing. 24th edition.

American Society for Testing and Materials (ASTM). 2005. Standard classification of soils for engineering purposes. ASTM Standard D2487-00.

Cowardin, L.M., V. Carter, F.C. Golet, and E.T. LaRoe. 1979. Classification of wetlands and deep-water habitats of the United States. U.S. Fish and Wildlife Service FWS/OBS-79/31.

Federal Register. July 13, 1994. Changes in hydric soils of the United States.

Federal Register. September 18, 2002. Hydric soils of the United States.

Hurt, G.W., and L.M. Vasilas, editors. Version 6.0, 2006. Field indicators of hydric soils in the United States.

National Research Council. 1995. Wetlands: Characteristics and boundaries.

Soil Survey Division Staff. 1993. Soil survey manual. Soil Conservation Service. U.S. Department of Agriculture Handbook 18. http://www.nrcs.usda.gov/wps/portal/nrcs/detail/national/soils/?cid=nrcs142p2\_054262

Soil Survey Staff. 1999. Soil taxonomy: A basic system of soil classification for making and interpreting soil surveys. 2nd edition. Natural Resources Conservation Service, U.S. Department of Agriculture Handbook 436. http://www.nrcs.usda.gov/wps/portal/nrcs/detail/national/soils/?cid=nrcs142p2 053577

Soil Survey Staff. 2010. Keys to soil taxonomy. 11th edition. U.S. Department of Agriculture, Natural Resources Conservation Service. http://www.nrcs.usda.gov/wps/portal/nrcs/detail/national/soils/?cid=nrcs142p2 053580

Tiner, R.W., Jr. 1985. Wetlands of Delaware. U.S. Fish and Wildlife Service and Delaware Department of Natural Resources and Environmental Control, Wetlands Section.

United States Army Corps of Engineers, Environmental Laboratory. 1987. Corps of Engineers wetlands delineation manual. Waterways Experiment Station Technical Report Y-87-1.

United States Department of Agriculture, Natural Resources Conservation Service. National forestry manual. http://www.nrcs.usda.gov/wps/portal/nrcs/detail/soils/home/?cid=nrcs142p2 053374

United States Department of Agriculture, Natural Resources Conservation Service. National range and pasture handbook. http://www.nrcs.usda.gov/wps/portal/nrcs/detail/national/landuse/rangepasture/?cid=stelprdb1043084

#### Custom Soil Resource Report

United States Department of Agriculture, Natural Resources Conservation Service. National soil survey handbook, title 430-VI. http://www.nrcs.usda.gov/wps/portal/nrcs/detail/soils/scientists/?cid=nrcs142p2\_054242

United States Department of Agriculture, Natural Resources Conservation Service. 2006. Land resource regions and major land resource areas of the United States, the Caribbean, and the Pacific Basin. U.S. Department of Agriculture Handbook 296. http://www.nrcs.usda.gov/wps/portal/nrcs/detail/national/soils/?cid=nrcs142p2\_053624

United States Department of Agriculture, Soil Conservation Service. 1961. Land capability classification. U.S. Department of Agriculture Handbook 210. http://www.nrcs.usda.gov/Internet/FSE\_DOCUMENTS/nrcs142p2\_052290.pdf



# **Department of State Lands**

775 Summer Street NE, Suite 100 Salem, OR 97301-1279 (503) 986-5200 FAX (503) 378-4844 www.oregon.gov/dsl

April 18, 2024

**State Land Board** 

Horizon Community Church Attn: Ken Allen 23370 SW Boones Ferry Road Tualatin, OR 97602

Tina Kotek Governor

Re: WD # 2024-0057 **Approved** 

Wetland Delineation Report for Horizon Community Church

Washington County; T2S R1W S35D TL106

APP # 30645

LaVonne Griffin-Valade

Secretary of State

Tobias Read State Treasurer

Dear Ken Allen:

The Department of State Lands has reviewed the wetland delineation report prepared by AKS Engineering & Forestry LLC for the site referenced above. Based upon the information presented in the report, we concur with the wetland and waterway boundaries as mapped in Figures 5 and 5A of the report. Please replace all copies of the preliminary wetland maps with these final Department-approved maps.

Within the study area, one wetland (Wetland A, totaling approximately 0.28 acres which includes 0.17 acres of wetland mitigation) and 5 ponds (Storm Pond 1 through 5) were identified. The wetland is subject to the permit requirements of the state Removal-Fill Law. Under current regulations, a state permit is required for cumulative fill or annual excavation of 50 cubic yards or more in wetlands or below the ordinary high-water line (OHWL) of the waterway (or the 2-year recurrence interval flood elevation if OHWL cannot be determined). The ponds are exempt per OAR 141-085-0515(7) and therefore, are not subject to these state permit requirements.

This concurrence is for purposes of the state Removal-Fill Law only. We recommend that you attach a copy of this concurrence letter to any subsequent state permit application to speed application review. Federal, other state agencies or local permit requirements may apply as well. The U.S. Army Corps of Engineers will determine jurisdiction under the Clean Water Act, which may require submittal of a complete Wetland Delineation Report.

Please be advised that state law establishes a preference for avoidance of wetland impacts. Because measures to avoid and minimize wetland impacts may include reconfiguring parcel layout and size or development design, we recommend that you work with Department staff on appropriate site design before completing the city or county land use approval process.

This concurrence is based on information provided to the agency. The jurisdictional determination is valid for five years from the date of this letter unless new information necessitates revision. Circumstances under which the Department may change a determination are found in OAR 141-090-0045 (available on our web site or upon request). In addition, laws enacted by the legislature and/or rules adopted by the Department may result in a change in jurisdiction; individuals and applicants are subject to the regulations that are in effect at the time of the removal-fill activity or complete permit application. The applicant, landowner, or agent may submit a request for reconsideration of this determination in writing within six months of the date of this letter.

Thank you for having the site evaluated. If you have any questions, please contact Chris Stevenson, PWS the Wetland Ecologist for Washington County at (503) 798-7622.

Sincerely,

Peter Ryan, SPWS

Ba Ryan

Aquatic Resource Specialist

**Enclosures** 

ec: Sonya Davis, PWS, AKS Engineering & Forestry, LLC

City of Tualatin Planning Department Brittney Campos, Corps of Engineers

Michael De Blasi, DSL

Lindsey Obermiller, Clean Water Services

A complete report and signed report cover form, along with applicable review fee, are required before a report review timeline can be initiated by the Department of State Lands. All applicants will receive an emailed confirmation that includes the report's unique file number and other information.

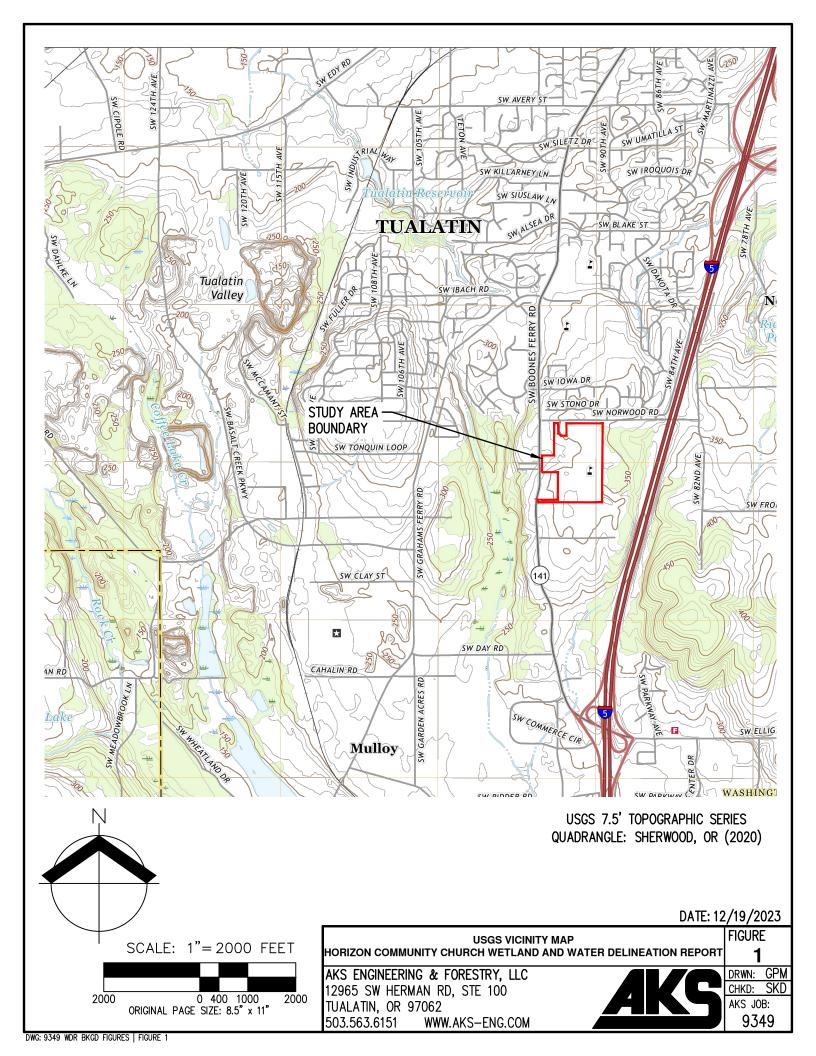
#### Ways to submit report:

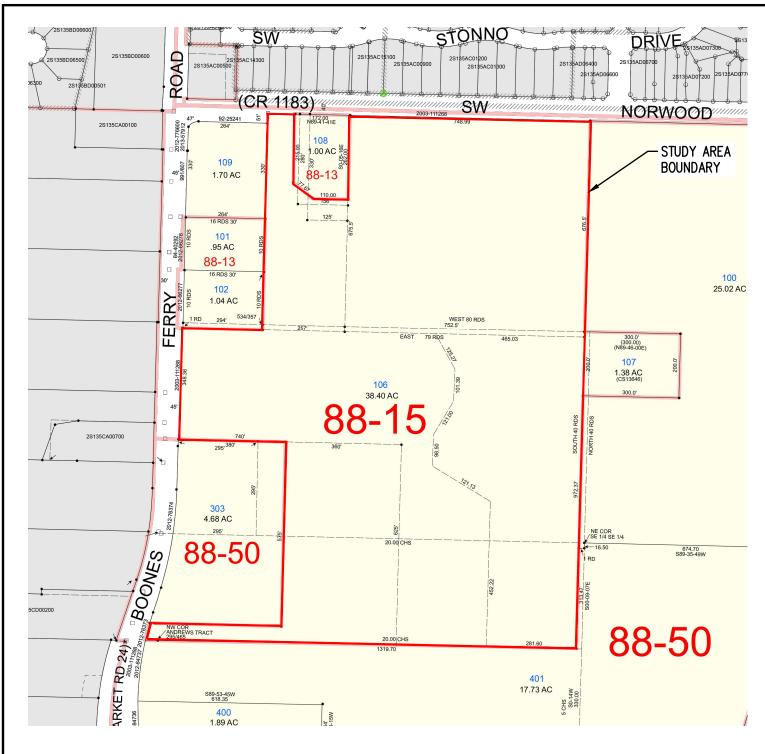
- Under 50MB A single unlocked PDF can be emailed to: wetland.delineation@dsl.oregon.gov.
- 50MB or larger A single unlocked PDF can be uploaded to DSL's Box.com website. After upload notify DSL by email at: wetland.delineation@dsl.oregon.gov.
- OR a hard copy of the unbound report and signed cover form can be mailed to: Oregon Department of State Lands, 775 Summer Street NE, Suite 100, Salem, OR 97301-1279.

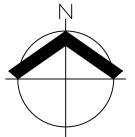
## Ways to pay review fee:

- By credit card on DSL's epayment portal after receiving the unique file number from DSL's emailed confirmation.
- By check payable to the Oregon Department of State Lands attached to the unbound mailed hardcopy <u>OR</u> attached to the complete signed cover form if report submitted electronically.

Contact and Authorization Information						
☒ Applicant ☐ Owner Name, Firm and Address:	Business phone # (503) 519-4684					
Horizon Community Church	Mobile phone # (optional)					
Attn: Ken Allen	E-mail: kenallenproperty@gmail.com					
23370 SW Boones Ferry Road Tualatin, OR 97602						
☐ Authorized Legal Agent, Name and Address (if different)	Business phone #					
	Mobile phone # (optional)					
	E-mail:					
I either own the property described below or I have legal authority	v to allow access to the property. I authorize the Department to access the					
property for the purpose of confirming the information in the report, after prior notification to the primary contact						
Typed/Printed Name: Ken Allen	Signature:					
Date Special instructions regarding s	ite access:					
Project and Site Information	100 77 (700)					
Project Name: Horizon Community Church	Latitude: 45.351295° Longitude: -122.771703°					
Proposed Use:	decimal degree - centroid of site or start & end points of linear project  Tax Map # 2S135D					
Infrastructure improvement and new development.	Tax Lot(s) 106					
	Tax Map #					
Project Street Address (or other descriptive location):	Tax Lot(s)					
23370 SW Boones Ferry Road	Township 2S Range 1W Section 35 QQ D					
	Use separate sheet for additional tax and location information					
City: Tualatin County: Washington	Waterway: N/A River Mile: N/A					
•	,					
Wetland Delineation Information						
Wetland Consultant Name, Firm and Address:	Phone # (503) 562-6151					
Wetland Consultant Name, Firm and Address: Sonya Davis	Phone # (503) 562-6151 Mobile phone # (if applicable)					
Wetland Consultant Name, Firm and Address: Sonya Davis AKS Engineering & Forestry, LLC	Phone # (503) 562-6151					
Wetland Consultant Name, Firm and Address: Sonya Davis AKS Engineering & Forestry, LLC 12965 SW Herman Rd, STE 100 Tualatin, OR 97602	Phone # (503) 562-6151 Mobile phone # (if applicable)					
Wetland Consultant Name, Firm and Address: Sonya Davis AKS Engineering & Forestry, LLC 12965 SW Herman Rd, STE 100 Tualatin, OR 97602 The information and conclusions on this form and in the attached	Phone # (503) 562-6151  Mobile phone # (if applicable)  E-mail: daviss@aks-eng.com					
Wetland Consultant Name, Firm and Address: Sonya Davis AKS Engineering & Forestry, LLC 12965 SW Herman Rd, STE 100 Tualatin, OR 97602 The information and conclusions on this form and in the attached Consultant Signature:	Phone # (503) 562-6151  Mobile phone # (if applicable)  E-mail: daviss@aks-eng.com					
Wetland Consultant Name, Firm and Address: Sonya Davis AKS Engineering & Forestry, LLC 12965 SW Herman Rd, STE 100 Tualatin, OR 97602 The information and conclusions on this form and in the attached Consultant Signature:  Primary Contact for report review and site access is	Phone # (503) 562-6151  Mobile phone # (if applicable)  E-mail: daviss@aks-eng.com  report are true and correct to the best of my knowledge.  Date:  Consultant Applicant/Owner Authorized Agent					
Wetland Consultant Name, Firm and Address:  Sonya Davis AKS Engineering & Forestry, LLC 12965 SW Herman Rd, STE 100 Tualatin, OR 97602 The information and conclusions on this form and in the attached Consultant Signature:  Primary Contact for report review and site access is  Wetland/Waters Present?  Yes No Study Ar	Phone # (503) 562-6151  Mobile phone # (if applicable)  E-mail: daviss@aks-eng.com  report are true and correct to the best of my knowledge.  Date:  Consultant Applicant/Owner Authorized Agent					
Wetland Consultant Name, Firm and Address:  Sonya Davis AKS Engineering & Forestry, LLC 12965 SW Herman Rd, STE 100 Tualatin, OR 97602 The information and conclusions on this form and in the attached Consultant Signature:  Primary Contact for report review and site access is Wetland/Waters Present?  Yes No Study Ar	Phone # (503) 562-6151  Mobile phone # (if applicable)  E-mail: daviss@aks-eng.com  report are true and correct to the best of my knowledge.  Date:  Consultant Applicant/Owner Authorized Agent ea size: 37.88 acres  Total Wetland Acreage: 0.2800					
Wetland Consultant Name, Firm and Address:  Sonya Davis AKS Engineering & Forestry, LLC 12965 SW Herman Rd, STE 100 Tualatin, OR 97602 The information and conclusions on this form and in the attached Consultant Signature:  Primary Contact for report review and site access is Wetland/Waters Present?  Wetland/Waters Present?  Check Applicable Boxes Below  R-F permit application submitted	Phone # (503) 562-6151 Mobile phone # (if applicable) E-mail: daviss@aks-eng.com  report are true and correct to the best of my knowledge. Date:  Consultant Applicant/Owner Authorized Agent ea size: 37.88 acres Total Wetland Acreage: 0.2800					
Wetland Consultant Name, Firm and Address:  Sonya Davis AKS Engineering & Forestry, LLC 12965 SW Herman Rd, STE 100 Tualatin, OR 97602 The information and conclusions on this form and in the attached Consultant Signature:  Primary Contact for report review and site access is Wetland/Waters Present?  Wetland/Waters Present?  Yes No Study Ar  Check Applicable Boxes Below  R-F permit application submitted  Mitigation bank site	Phone # (503) 562-6151 Mobile phone # (if applicable) E-mail: daviss@aks-eng.com  report are true and correct to the best of my knowledge. Date:  Consultant  Applicant/Owner  Authorized Agent ea size: 37.88 acres  Total Wetland Acreage: 0.2800  Fee payment submitted \$ 540 Resubmittal of rejected report (\$100)					
Wetland Consultant Name, Firm and Address:  Sonya Davis AKS Engineering & Forestry, LLC 12965 SW Herman Rd, STE 100 Tualatin, OR 97602 The information and conclusions on this form and in the attached Consultant Signature:  Primary Contact for report review and site access is Wetland/Waters Present?  Wetland/Waters Present?  Yes No Study Ar  Check Applicable Boxes Below  R-F permit application submitted  Mitigation bank site  EFSC/ODOE Proj. Mgr:	Phone # (503) 562-6151 Mobile phone # (if applicable) E-mail: daviss@aks-eng.com  report are true and correct to the best of my knowledge. Date:  Consultant					
Wetland Consultant Name, Firm and Address:  Sonya Davis AKS Engineering & Forestry, LLC 12965 SW Herman Rd, STE 100 Tualatin, OR 97602 The information and conclusions on this form and in the attached Consultant Signature:  Primary Contact for report review and site access is Wetland/Waters Present?  Wetland/Waters Present?  Yes No Study Ar  Check Applicable Boxes Below  R-F permit application submitted  Mitigation bank site  EFSC/ODOE Proj. Mgr:  Wetland restoration/enhancement project (not mitigation)	Phone # (503) 562-6151 Mobile phone # (if applicable) E-mail: daviss@aks-eng.com  report are true and correct to the best of my knowledge. Date:  Consultant  Applicant/Owner  Authorized Agent ea size: 37.88 acres  Total Wetland Acreage: 0.2800  Fee payment submitted \$ 540 Resubmittal of rejected report (\$100)					
Wetland Consultant Name, Firm and Address:  Sonya Davis AKS Engineering & Forestry, LLC  12965 SW Herman Rd, STE 100 Tualatin, OR 97602  The information and conclusions on this form and in the attached Consultant Signature:  Primary Contact for report review and site access is  Wetland/Waters Present?  Wetland/Waters Present?  Check Applicable Boxes Below  R-F permit application submitted  Mitigation bank site  EFSC/ODOE Proj. Mgr:  Wetland restoration/enhancement project (not mitigation)  Previous delineation/application on parcel	Phone # (503) 562-6151 Mobile phone # (if applicable) E-mail: daviss@aks-eng.com  report are true and correct to the best of my knowledge. Date:  Consultant					
Wetland Consultant Name, Firm and Address:  Sonya Davis AKS Engineering & Forestry, LLC  12965 SW Herman Rd, STE 100 Tualatin, OR 97602 The information and conclusions on this form and in the attached Consultant Signature:  Primary Contact for report review and site access is Wetland/Waters Present?  Wetland/Waters Present?  Yes No Study Ar  Check Applicable Boxes Below  R-F permit application submitted  Mitigation bank site  EFSC/ODOE Proj. Mgr:  Wetland restoration/enhancement project (not mitigation)  Previous delineation/application on parcel If known, previous DSL # WD2013-0002	Phone # (503) 562-6151 Mobile phone # (if applicable) E-mail: daviss@aks-eng.com  report are true and correct to the best of my knowledge. Date:  Consultant					
Wetland Consultant Name, Firm and Address:  Sonya Davis AKS Engineering & Forestry, LLC 12965 SW Herman Rd, STE 100 Tualatin, OR 97602 The information and conclusions on this form and in the attached Consultant Signature:  Primary Contact for report review and site access is Wetland/Waters Present?  Wetland/Waters Present?  Yes No Study Ar  Check Applicable Boxes Below  R-F permit application submitted  Mitigation bank site  EFSC/ODOE Proj. Mgr:  Wetland restoration/enhancement project (not mitigation)  Previous delineation/application on parcel If known, previous DSL # WD2013-0002	Phone # (503) 562-6151 Mobile phone # (if applicable) E-mail: daviss@aks-eng.com  report are true and correct to the best of my knowledge. Date:  Consultant					
Wetland Consultant Name, Firm and Address:  Sonya Davis AKS Engineering & Forestry, LLC  12965 SW Herman Rd, STE 100 Tualatin, OR 97602 The information and conclusions on this form and in the attached Consultant Signature:  Primary Contact for report review and site access is Wetland/Waters Present?  Wetland/Waters Present?  Yes No Study Ar  Check Applicable Boxes Below  R-F permit application submitted  Mitigation bank site  EFSC/ODOE Proj. Mgr:  Wetland restoration/enhancement project (not mitigation)  Previous delineation/application on parcel If known, previous DSL # WD2013-0002	Phone # (503) 562-6151 Mobile phone # (if applicable) E-mail: daviss@aks-eng.com  report are true and correct to the best of my knowledge. Date:  Consultant					







SCALE: 1"= 300 FEET

0 60 150 ORIGINAL PAGE SIZE: 8.5" x 11"

300

WASHINGTON COUNTY TAX LOT 106 TAX MAP 2S 1 35D

DATE: 12/19/2023

TAX MAP (MAP 2S 1 35D) FIGURE

HORIZON COMMUNITY CHURCH WETLAND AND WATER DELINEATION REPORT

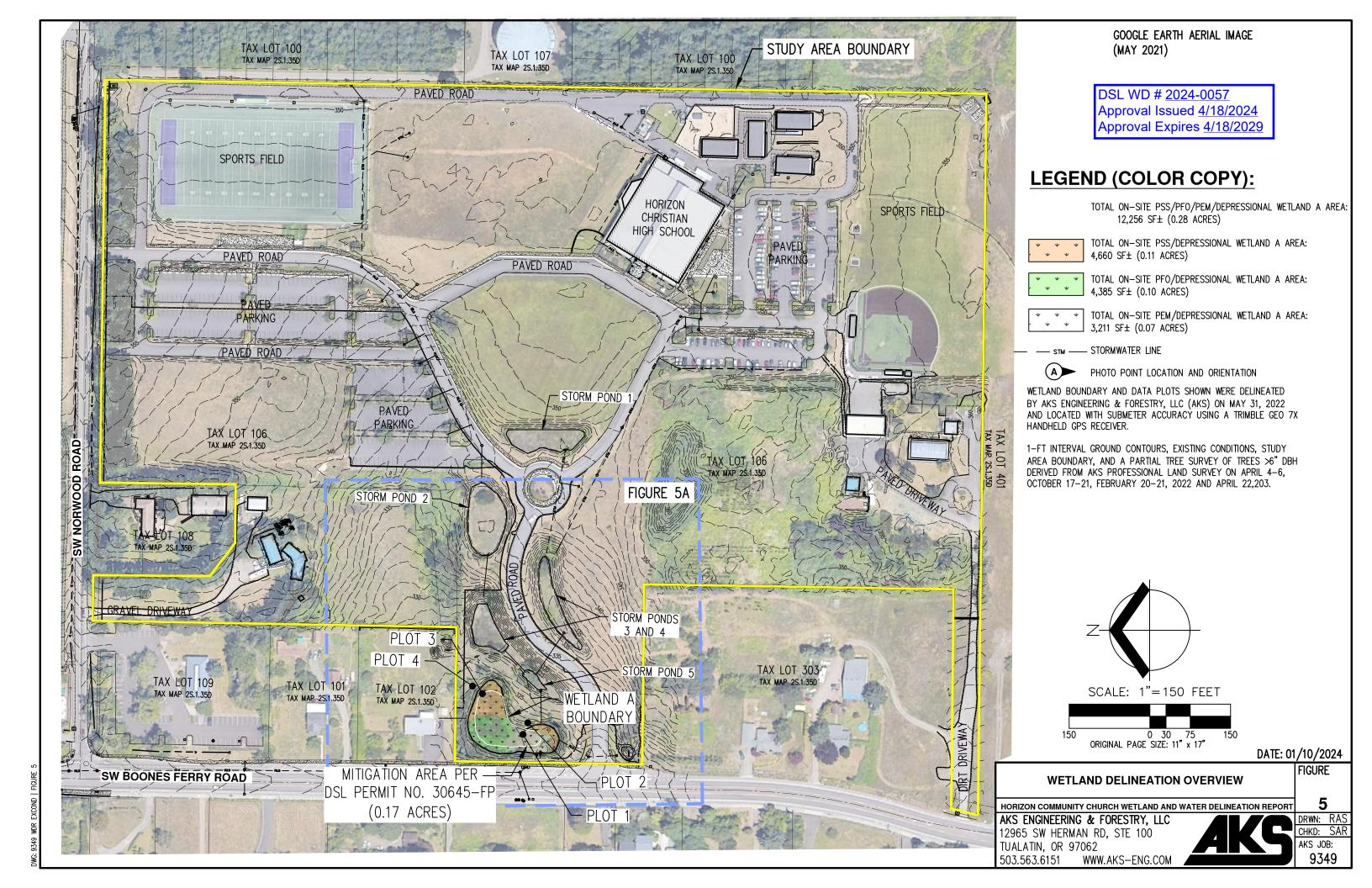
AKS ENGINEERING & FORESTRY, LLC 12965 SW HERMAN RD, STE 100 TUALATIN, OR 97062 503.563.6151 WWW.AKS-ENG.COM <u>AKS</u>

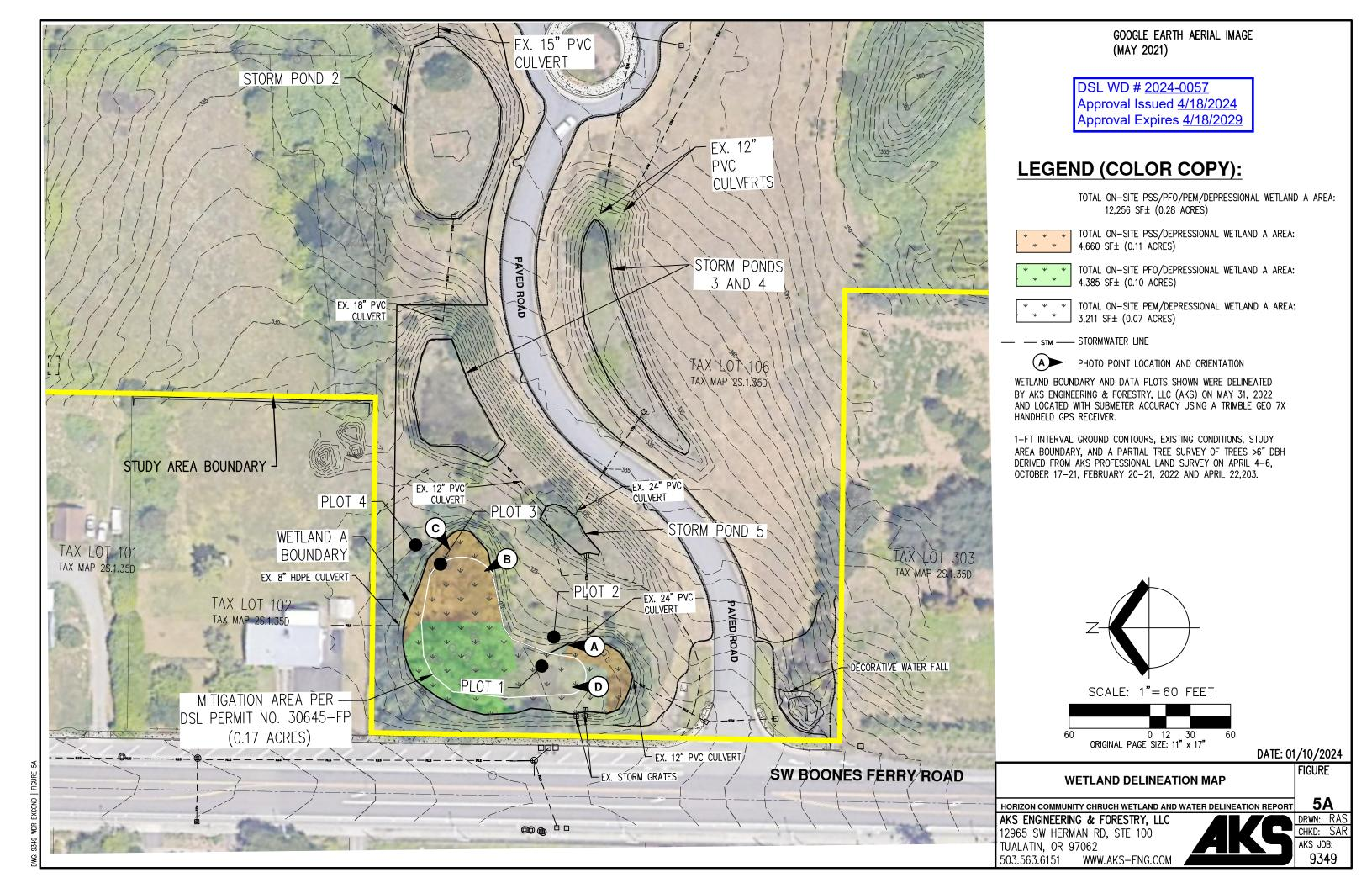
DRWN: GPM
CHKD: SKD
AKS JOB:

9349

DWG: 9349 WDR BKGD FIGURES | FIGURE 2

300





# Horizon Community Church Tualatin, Oregon Wetland and Water Delineation Report

Date: January 2024

**Prepared for:** Horizon Community Church

23370 SW Boones Ferry Rd

Tualatin, OR 97602

**Prepared by:** AKS Engineering & Forestry, LLC

Grant McLendon, Natural Resource Specialist

Sonya Davis, Wetland Scientist 503.563.6151| Daviss@aks-eng.com

Study Area: 23370 SW Boones Ferry Road

Tualatin, OR 97062

Washington County Assessor's Map 2S 1 35D

Tax Lot 106

AKS Job Number: 9349

ENGINEERING & FORESTRY
12965 SW Herman Road, Suite 100

L2965 SW Herman Road, Suite 100 Tualatin, OR 97062 (503) 563-6151

# **Table of Contents**

A. Introduction	1
B. Landscape Setting and Land Use	1
C. Site Alterations	2
D. Precipitation Data and Analysis	2
E. Site-Specific Methods	3
F. Description of All Wetlands and Other Non-Wetland Waters	3
Wetlands	3
Wetland A	3
Uplands	4
Stormwater Ponds	4
G. Deviation from NWI	4
H. Mapping Method	4
I. Additional Information	4
J. Summary of Results and Conclusions	5
K. Required Disclaimer	5
L. List of Preparers	5
Literature Cited and Referenced	6
Tables	
Table 1: Precipitation Data – Monthly Averages Based on the Climate Period 1991-2020	3
Table 2: Summary of Study Results and Conclusions	5

# **Appendices**

Appendix A: Maps

Figure 1: USGS Vicinity Map

Figure 2: Clackamas County Assessor's Map (2S 1 35D)

Figure 3: NRCS Soil Survey Map

Figure 4: National Wetlands Inventory (NWI) Map

Figure 5 and 5A: Wetland Delineation Map

**Appendix B: Wetland Determination Data Forms** 

**Appendix C: Representative Site Photographs** 

#### A. Introduction

This report was prepared by AKS Engineering & Forestry, LLC (AKS) in accordance with Oregon Administrative Rules (OAR) 141-090-0030 and 141-090-0035 and describes the results of a wetland and waters delineation conducted on Tax Lot 106 of Washington County Assessor's Map 2S 1 35D, which consists of the Horizon Community Church and is located at 23370 SW Boones Ferry Road in Tualatin, Washington County, Oregon (Figures 1 and 2 in Appendix A). The study area for the delineation was approximately 38.4 acres and is shown in Figures 1 through 5 in Appendix A.

AKS conducted a site visit on May 31, 2022, to delineate the on-site boundary of one palustrine scrubshrub/forested/emergent (PSS/PFO/PEM) wetland (referred to as Wetland A). Seasonal surface water within Wetland A discharges via two storm grates under SW Boones Ferry Road. Wetland conditions do not extend off-site.

A wetland delineation was conducted by Schott & Associates (Schott) in 2002 for the Grace Community Church which covered the study area and received concurrence from DSL under WD2002-0127. Schott delineated one wetland 0.05 acres in size in the vicinity of Wetland A delineated under this study. No other jurisdictional features were delineated on tax lot 106 under WD2002-0127. In 2003, a removal-fill permit was issued by DSL for permanent impacts to the entire wetland for the half-street improvements along SW Boones Ferry Road (DSL Permit 30645-FP). Wetland impacts were mitigated through the on-site creation of 0.17 acres of PEM/PSS wetland adjacent to the impacted wetland.

Another wetland delineation was conducted on a portion of the study area by Pacific Habitat Services, Inc. (PHS) in 2013 for Washington County's SW Boones Ferry Road Widening project and received concurrence from DSL under WD2013-0002. Under the 2013 PHS study, a portion of wetland (totaling 0.17 acres in size) was delineated, with wetland conditions extending beyond their study area to the east. The PHS 2013 delineation included the mitigation wetland associated with DSL Permit 30645-FP for Grace Community Church. Under this study, AKS delineated a total of 0.28 acres wetland which exceeds the mitigation wetland (0.17 acres) in size.

#### B. Landscape Setting and Land Use

The study area consists of Horizon Community Church and includes the main church building, several smaller buildings, sports fields, paved driveways, parking lots, and stormwater ponds. A residence with associated outbuildings is present in the southern portion of the site. The study area is surrounded by high density residential to the north, with rural residential to the south and west. A forested area and Interstate 5 are located east of the study area. Surrounding land use is generally residential.

The majority of the site is landscaped and planted with turf grasses and ornamental trees around buildings and parking areas. The western portion of the study area is vegetated with trees and shrubs, including Oregon ash (*Fraxinus latifolia*; FACW), Douglas-fir (*Pseuotsuga menaziesii*; FACU), balsam popular (*Populus balsamifera*; FAC), Oregon white oak (*Quercus garryanna*; FACU), English hawthorn (*Crataegus monogyna*; FAC), Himalayan blackberry (*Rubus armeniacus*; FAC), Douglas spirea (*Spiraea douglasii*; FACW), oceanspray (*Holodiscus discolor*; FACU), Nootka rose (*Rosa nutkana*; FAC), and snowberry (*Symphoricarpos albus*; FACU). The herb stratum is dominated by soft rush (*Juncus effusus*; FACW) and reed canary grass (*Phalaris arundinacea*, FACW) within the wetland, and sweet vernal grass (*Anthoxanthum odoratum*; FACU) in the upland, along with lesser amounts of other weedy herbaceous

species. The highest elevation on the site is approximately 360 feet in the southern and northern portions of the site. Topography within the study area gently slopes to the west towards Wetland A.

The following soil units are mapped within the study area, according to the Natural Resources Conservation Service (NRCS) Washington County Area Soil Survey Map and Washington County hydric soil list (Figure 3):

- (Unit 11B) Cornelius and Kinton silt loams, 2 to 7 percent; Non-hydric
- (Unit 28B) Laurelwood silt loam, 3 to 7 percent; Non-hydric

#### C. Site Alterations

Historical aerial photos dating from May 1994 to April 2022 were reviewed from Google Earth. The site consisted of open fields since before 1994 until site clearing and grading began in 2003 to prepare for the development of the Horizon Community Church. Sometime between August 2005 and June 2006, the SW Boones Ferry Road widening project began per DSL Permit No. 30645-FP, resulting in the complete fill of the 0.05-acre wetland delineated under WD2002-0127. As a result of the wetland impacts, 0.17 acres of wetland was created for mitigation in 2005 per DSL Permit No. 30645-FP.

Additionally, five stormwater treatment ponds were constructed sometime between August 2005 and June 2006 as part of the Horizon Community Church development. These ponds were constructed in areas that were determined to be upland per WD2002-0127. The stormwater treatment ponds discharge post construction treated surface water into Wetland A. Seasonal overflow discharges through grated overflow outlets under SW Boones Ferry Road to discharge into an intermittent tributary to Tapman Creek located off-site to the west. The stormwater input likely increased hydrology fed into Wetland A, thus increasing wetland conditions as observed under this 2022 AKS study.

Since July 2014, the study area has remained relatively unchanged with no apparent site alterations that would impact the extent of wetland delineated under this study.

#### D. Precipitation Data and Analysis

Observed precipitation data were obtained from the Portland-Hillsboro AP weather station via the National Oceanic and Atmospheric Administration (NOAA) Applied Climate Information System (ACIS). The closest NRCS Climate Analysis for Wetlands Tables (WETS) station to the study area is the Portland-Hillsboro AP station. According to the Portland-Hillsboro AP WETS data, the growing season is almost year-round, between January 24 and December 9. The May 31, 2022, site visit was conducted within the WETS growing season.

According to the Portland-Hillsboro AP station, no rainfall was received the day of the May 31, 2022, site visit and 0.92 inches of rainfall was received within the two weeks prior. Observed water-year-to-date (starting October 1, 2021) was 31.18 inches, which was 4.27 inches above normal. According to the WETS data, monthly observed precipitation for the Portland-Hillsboro area was within the wetter than normal range. The wetter than normal conditions did not have an adverse impact to the results of the wetland delineation as vegetation and hydric soils were still reliable indicators. Indicators of wetland hydrology were not observed in the upland. Precipitation data is available upon request. Table 1 shows antecedent rainfall according to the WETS Portland-Hillsboro AP station for the three months prior to the May 31, 2022, site visit:

Table 1: Precipitation Data - Monthly Averages Based on the Climate Period 1991-2020

Prior	Observed Precipitation (Inches)	Average WETS Precipitation (Inches)	30% Chance Will Have		Condition	Condition Value	Month	Multiply Previous
Months			Less Than (Inches)	More Than (Inches)	Dry, Wet, Normal	(1=dry, 2=normal, 3=wet)	Weight	Two Columns
May 2002	4.05	2.02	1.06	2.21	Wet	3	3	9
April 2022	4.80	2.57	1.78	2.82	Wet	3	2	6
Mar. 2022	1.94	3.70	2.77	4.43	Dry	1	1	1
Sum								16- WET
Rainfall of prior period was: drier than normal (sum is 6-9), normal (sum is 10-14), wetter than normal (sum is 15-18)								

#### E. Site-Specific Methods

The methodology used to determine the presence of wetlands followed the *Corps of Engineers Wetlands Delineation Manual* (Environmental Laboratory 1987) and the *Regional Supplement to the Corps of Engineers Wetland Delineation Manual: Western Mountains, Valleys, and Coast Region* (Wakeley et al. 2010). The *National Wetland Plant List* (USACE 2020) was used to assign wetland indicator status for the appropriate region.

Field work was conducted on May 31, 2022, by AKS Wetland Scientist Sonya Davis and Natural Resource Specialist Rebecca Schilling. Soils, vegetation, and indicators of hydrology were recorded at 4 sample plot locations on standardized wetland determination data forms (Appendix B) to document site conditions. The Wetland Delineation Map is included as Figures 5 and 5A in Appendix A. The edge of water was delineated as the potentially jurisdictional limits of the five stormwater ponds.

Representative ground-level site photographs are included in Appendix C. References cited and literature used are listed at the end of this report.

# F. Description of All Wetlands and Other Non-Wetland Waters

#### Wetlands

#### Wetland A

Wetland A is PSS/PFO/PEM wetland located in the western portion of the study area. A portion of Wetland A was created as mitigation under DSL permit No. 30645-RF and belongs to the Depressional Hydrogeomorphic (HGM) classification. Seasonal surface water within Wetland A discharges via two grated overflow outlets at Wetland A's west boundary, which discharges west under SW Boones Ferry Road through twin culverts into an intermittent drainage.

Vegetation within Wetland A is dominated by soft rush and reed canary grass in the herb layer with Oregon ash, Douglas spirea, and willows (*Salix* spp; FAC) in the tree and shrub layer. Other vegetation such as Himalayan blackberry and English hawthorn were observed within Wetland A but less prevalent than the previously mentioned species.

The wetland boundary was delineated based on a distinct change in the topography and landform from a low elevation, concave landform in the wetland to a higher elevation, convex landform in the upland. The elevation change coincides with a change in vegetation from hydrophytic dominated in the wetland (soft rush, reed canary grass, and Douglas spiraea) to non-hydrophytic dominated in the upland (sweet vernal

grass, snowberry, and oceanspray). The adjacent upland also lacked hydric soil and wetland hydrology indicators as documented at paired upland Plots 2 and 4.

# **Uplands**

Upland conditions were recorded at Plots 2 and 4. The upland area adjacent to Wetland A is dominated by upland vegetation, predominantly sweet vernal grass (FACU) and shrubs such as snowberry (FACU), oceanspray (FACU), Himalayan blackberry (FAC), and English hawthorn (FAC). No hydric soil indicators or wetland hydrology indicators were observed at Plots 2 and 4.

#### **Stormwater Ponds**

East of Wetland A five stormwater treatment ponds of various sizes were delineated that were constructed for the Horizon Community Church in 2006. These ponds are not located within NRCS mapped hydric soils and based on review of historical aerial imagery, appear to have been created wholly from within uplands. Further, no wetlands were mapped in the vicinity of the stormwater treatment ponds per WD2002-0127. The ponds are connected via polyvinyl chloride%PVC) culverts ranging in size from 12 to 24 inches to divert treated runoff into Wetland A, which discharges through grated overflow outlets under SW Boones Ferry Road. Vegetation surrounding the ponds consists mainly of sweet vernal grass (FACU), English hawthorn (FAC), snowberry (FACU), oceanspray (FACU), and Himalayan blackberry (FAC). No wetland conditions were observed along the fringe of the ponds.

#### **G. Deviation from NWI**

The study area is not mapped on a DSL approved Local Wetland Inventory (LWI) map. According to the US Fish and Wildlife Service (USFWS) National Wetland Inventory (NWI) map, there are no wetland, lake, riverine or other features mapped within the study area or within 200 feet of the study area (Figure 4 in Appendix A). AKS delineated one wetland (Wetland A) in the western portion of the study area (Figure 5 in Appendix A).

#### H. Mapping Method

Wetland A boundary and sample plots 1 through 4 were flagged in the field and professionally land surveyed by AKS with submeter accuracy. The delineation map is included as Figures 5 and 5A in Appendix A.

# I. Additional Information

A portion of Wetland A is an artificially created mitigation wetland and according to OAR 141-085-0515(6)(c) requiring a removal-fill authorization for any amount of disturbance.

Five stormwater ponds were delineated within the study area east and are likely non-jurisdictional to DSL per OAR 141-085-0515(7)(c) since they are artificially created ponds entirely from upland for use of stormwater detention and treatment.

Seasonal overflow may exit Wetland A through two grated overflow outlets under SW Boones Ferry Road into an intermittent tributary west of the study area. The intermittent tributary drains to Tapman Creek, which is a relatively permanent water with a direct hydrologic connection to the Willamette River (a traditional navigable water). Therefore, Wetland A may be considered WOTUS.

The stormwater ponds are likely non-jurisdictional to the USACE as they were constructed from within upland to convey and treat upland runoff and can be considered a paragraph (b)(10) non-jurisdictional water.

# J. Summary of Results and Conclusions

Table 2 below provides a summary of the on-site sizes of the features, hydrologic connections to other nearby waters, the Cowardin and HGM classifications for the wetlands, and our prediction of whether each feature would likely be determined jurisdictional by DSL and USACE.

**Table 2: Summary of Study Results and Conclusions** 

Potentially Jurisdictional Feature	Latitude/ Longitude	Size	Cowardin Class	HGM Subclass	Connection to Other Waters	DSL/USACE Predicted Jurisdiction
Wetland A	45.31572,	0.28	PSS/PFO/PEM	Depressional	Tributary to	Jurisdictional to
	-122.774308	Acre±			Tapman Creek	DSL and USACE
Stormwater	45.351502/	0.48	Open Water	Depressional	Wetland A	Non-
Ponds	-122.773290	Acre±				jurisdictional to
						DSL and USACE

# K. Required Disclaimer

This report documents the investigation, best professional judgment, and conclusions of the investigators. It is correct and complete to the best of our knowledge. It should be considered a Preliminary Jurisdictional Determination of wetlands and other waters and used at your own risk, unless it has been reviewed and approved in writing by the Oregon Department of State Lands in accordance with Oregon Administrative Rules (OAR) 141-090-0005 through 141-090-0055.

## L. List of Preparers

Har McLemlan

Grant McLendon Natural Resource Specialist

**Report Preparation** 

Sonya Davis Wetland Scientist

Fieldwork and Report QA/QC

#### Literature Cited and Referenced

- Adamus, P.R. 2001. Guidebook for Hydrogeomorphic (HGM)-based Assessment of Oregon Wetland and Riparian Sites: Statewide Classification and Profiles. Salem (OR): Oregon Division of State Lands.
- DSL. 2014. Administrative Rules for Wetland Delineation Report Requirements. Salem (OR): Oregon Department of State Lands. Available at:

  https://secure.sos.state.or.us/oard/displayDivisionRules.action?selectedDivision=355
  [Accessed January 2024].
- Environmental Laboratory. 1987. Corps of Engineers Wetlands Delineation Manual. Wetlands Research Program Technical Report Y-87-1. Vicksburg (MS): US Army Engineer Waterways Experiment Station.
- Hitchcock, C.L., and A. Cronquist. 2018. *Flora of the Pacific Northwest*. Second Edition. Seattle (WA): University of Washington Press.
- NOAA. 2022. *Portland, OR.* Washington (DC): National Oceanic and Atmospheric Administration. Available at: http://agacis.rcc-acis.org/?fips=41005 [Accessed January 2024].
- NRCS. 2023a. Official Soil Series Descriptions. Washington (DC): Natural Resources Conservation Service.

  Available at:

  http://www.nrcs.usda.gov/wps/portal/nrcs/detailfull/soils/home/?cid=nrcs142p2\_0535
  87 [Accessed January 2024].
- NRCS. 2023b. Soil Data Access (SDA) Hydric Soils List: Washington County, Oregon. Washington (DC):
  Natural Resources Conservation Service. Available at:
  https://www.nrcs.usda.gov/Internet/FSE\_DOCUMENTS/nrcseprd1316620.html9
  [Accessed January 2024].
- NRCS. 2023c. Web Soil Survey: Hydric Rating by Map Unit Washington County, Oregon. Washington (DC):

  Natural Resources Conservation Service. Available at:

  http://websoilsurvey.nrcs.usda.gov/app/ [Accessed January 2024].
- Oregon Map. 2022. Washington County Assessor's Map 2S 1 35D. Salem (OR): State of Oregon. Available at: http://www.ormap.net/ [Accessed January 2024].
- Schoeneberger, P.J., D.A. Wysocki, E.C. Benham, and Soil Survey Staff, eds. 2012. *Field Book for Describing and Sampling Soils*. Version 3.0. Lincoln (NE): Natural Resources Conservation Service, National Soil Survey Center.
- USACE. 2020. *National Wetland Plant List*. Version 3.5. Washington (DC): US Army Corps of Engineers. Available at: http://wetland-plants.usace.army.mil/ [Accessed January 2024].
- USFWS. 2022. *Wetlands Mapper*. Washington (DC): US Fish and Wildlife Service. Available at: https://www.fws.gov/wetlands/data/Mapper.html [Accessed January 2024].
- USGS. 20022. *The National Map: US Topo*. Reston (VA): US Geological Survey National Geospatial Program. Available at: https://apps.nationalmap.gov/downloader/#/ [Accessed January 2024].



- Vasilas, L.M., G.W. Hurt, and J.F. Berkowitz, eds. 2018. *Field Indicators of Hydric Soils in the United States:*A Guide for Identifying and Delineating Hydric Soils. Version 8.2. Washington (DC): Natural Resources Conservation Service.
- Wakeley, J.S., R.W. Lichvar, and C.V. Noble, eds. 2010. Regional Supplement to the Corps of Engineers

  Wetland Delineation Manual: Western Mountains, Valleys, and Coast Region. Version 2.0.

  ERDC/EL TR-10-3. Vicksburg (MS): US Army Engineer Research and Development Center,

  US Army Corps of Engineers.

X-Rite. 2000. Munsel Soil Color Charts. Year 2000 revised washable edition. Grand Rapids (MI): X-Rite.

DATE: 04/04/2023

FIGURE

**HYDROMODIFICATION ANALYSIS** 

HORIZON COMMUNITY CHURCH EXPANSION

AKS ENGINEERING & FORESTRY, LLC 12965 SW HERMAN RD, STE 100 TUALATIN, OR 97062 503.563.6151 WWW.AKS-ENG.COM

